# Gàidhlig (Scottish Gaelic) Local Studies<sup>1</sup>

Vol. 09: Taobh Siar Rois: Loch Bhraoin & Geàrrloch (Wester Ross: Lochbroom & Gairloch)

Author: Kurt C. Duwe 2<sup>nd</sup> Edition January, 2006

### **Executive Summary**

This publication is part of a series dealing with local communities which were predominantly Gaelic-speaking at the end of the 19<sup>th</sup> century. Based mainly (but not exclusively) on local population census information the reports strive to examine the state of the language through the ages from 1881 until to-day. The most relevant information is gathered comprehensively for the smallest geographical unit possible and provided area by area – a very useful reference for people with interest in their own community. Furthermore the impact of recent developments in education (namely teaching in Gaelic medium and Gaelic as a second language) is analysed for primary school catchments.

The two mainland parishes of Lochbroom and Gairloch have a long-standing tradition as Gaelic-speaking areas. The investigations reveal that Gaelic is now on the brink of return in the northern part of Wester Ross after a century of constant decline. Whereas the recent educational activities have already succeeded in halting the decrease in the parish of Lochbroom, it can be assumed that also Gairloch is not a hopeless candidate any more. Census results in the primary school catchment of Ullapool have already shown the way how to increase both number and percentage of Gaelic speakers.

© 2006 Text Copyright Kurt C. Duwe. All rights reserved except private and non-commercial use. Any other use has to be cleared by the author at Jägerstr. 120a, 21079 Hamburg, Germany (duwe@linguae-celticae.de) and it may also fall under restrictions of the Crown Copyright of census data. Individual reports may be downloaded from the Linguae Celticae website: <a href="http://www.linguae-celticae.org/GLS\_english.htm">http://www.linguae-celticae.org/GLS\_english.htm</a>.

<sup>&</sup>lt;sup>1</sup> Original census data shown or used were supplied and/or published by the General Register Office for Scotland. The use of this material in this study is permitted under Licence No. C02W0003665. Crown Copyright of census data is acknowledged.



#### Foreword to the First Edition

Since 1881 every decennial population census in Scotland included a question about the "Gaelic-speaking" population. Despite some difficulty in interpreting this data (what really means to tick a box being able to speak Gaelic) this long-term data set holds a wealth of sociological and historical information. The series highlights the circumstances in which people speaking this Celtic language have lived and still live today. In most cases this data has been used only either for very problem-specific sociolinguistic studies or they were the basis of regional or Scotland wide analysis. However, it proved very difficult for people who were interested in their own local area to have a comprehensive overview of the number and distribution of Gaelic-speaking people right on their doorstep. This series is planned to cover all regions of Scotland where Scottish Gaelic (*A'Ghàidhlig* to be correct in its own words) was still spoken by a substantial part of the population at the start of the 20<sup>th</sup> century. Accordingly besides the main "Highland counties" of Sutherland, Ross & Cromarty, Inverness and Argyll the fringe areas of Bute (including the Isle of Arran), western Caithness, Nairn, North Dunbartonshire and more particularly Highland Perthshire will be covered. It is hoped that these small reports will be of interest not only to science people but also to those who have to cope with opinions like "Gaelic was never spoken here" in their own local community.

### Foreword to the Second Edition

Almost two years have passed since the publication of the first volume of this series. In the meantime a lot of "new" material has surfaced which merits to be publicised to a wider audience. In addition two years are sometimes a very long time when looking at the actual state of a dynamic process: the reanimation of Scottish Gaelic in a number of places. Therefore a second edition of the series is now being elaborated. Hopefully it will prove to be as popular as its predecessor.

**Important note**: Although this text is written in the modern lingua franca for the purpose of maximum readership the object has to take its rightful place. Therefore *Gàidhlig* place-names or expressions are preferred and the so-called English version is mentioned in brackets where appropriate. For those unfamiliar with the language: Every Gaelic expression is written in *italics* and the other place names are mainly examples of anglicisation efforts of early cartographers.

## **Acknowledgements**

The author is indebted to many organisations which have been very kind in providing information about the subject. I am very grateful for this active encouragement. Very special thanks go of course to the General Register Office for Scotland for the opportunity to use the census material in this study. The team at the Demographic Dissemination Branch has been very supportive. Crown Copyright on the census data is acknowledged gratefully. Very worthwhile was also the relentless assistance of Mrs. Melissa Barlow of the University of Texas and Mrs. Liz Mackie of the University of Aberdeen who both proved to be very successful in unearthing rare material of more than a century ago. And last but not least thank is also due to the many individuals with whom I spent endless hours of discussion witnessing true Highland hospitality. *Tapadh leibh a h-uile duine!* 

Wedel, *An Dàmhar 2003* Hamburg, *An t-Sultain 2005* 

Kurt C. Duwe



### **Table of Contents**

Executive Summary	1
Foreword to the First Edition	2
Foreword to the Second Edition	2
Acknowledgements	2
Table of Contents	3
1 Introduction	4
2 The Historical Background	6
2.1 From Victorian times until the Second World War (Census 1881-1931)	6
2.2 Developments in the late 20 <sup>th</sup> century (Census 1951–2001)	12
2.3 Development of literacy in Gàidhlig between 1971 and 2001	16
3 The Situation of 2001 in Focus	18
3.1 General overview: Gàidhlig language capabilities in 2001	18
3.2 Children with knowledge of Gàidhlig in primary school catchments	22
4 Future Perspectives	24
I. Supplementary Tables	26
II. Literature and Data Sources	35
III. Some Valuable Comments about Census Information	46
IV. List of Census Output Areas with Numbers and Placenames	48
V. List of Tables	53
VI. List of Figures	55
VII. List of Abbreviations	56
Index of the Gàidhlig (Scottish Gaelic) Local Studies	57



#### 1 Introduction

This volume looks at the development and current state of *Gàidhlig* in the north-western part of mainland *Ros is Cromba* (Ross & Cromarty). The very large parishes of *Loch a'Bhraoin* (Lochbroom) and *Geàrrloch* (Gairloch) extend over 204,000 hectares covered mainly by wide open hill and moorland. Human settlements are almost exclusively confined to a small strip along the Atlantic coastline – a legacy of the Highland clearances. The only town by any standards is *Ulapul* (Ullapool) which was founded in 1788 by the British Fishery Society. Today it is the main focus of the region acting as the most important ferry port to the Outer Hebrides. It now has a population of 1,300 people.

The remaining 3,200 inhabitants of the area are spread over a couple of small settlements from the secluded district of *Coigeach* north of *Ulapul* to the tiny village of *Ceann Loch Iùbh* (Kinlochewe) in the almost uninhabited inland part of *Geàrrloch* parish. The second small centre in the area is *Geàrrloch* itself which strictly speaking is only a cluster of small crofting townships overlooking a bay of the same name. The main occupations in this area are very diverse with the traditional occupations of crofting and inshore fishing providing an ever decreasing share of income. Nowadays tourism, fish farming and public services are the main employers in the district. The society itself has changed in recent decades with a substantial number of incomers taking residence in this region of outstanding natural beauty.

*Gàidhlig* has been the main vernacular in both parishes right until the Second World War. Today it is being revived by a substantial number of residents (locals and incomers alike) who have been the main driving forces in establishing *Gàidhlig* medium education in the two main population centres.

Administratively the district has been part of the ancient county of Ross & Cromarty until local government reorganisation in 1975. Afterwards it became part of the very large Highland Region with its head-quarters in Inverness. Education policy (and language policy in general) became more tolerant after this reorganisation leaving behind a long period of neglect and sometimes even hostility towards *Gàidhlig* by officialdom.

Figure 1 provides an overview of the area of interest<sup>2</sup>. With this background in mind the following short chapters will look into the historical development of the use of *Gàidhlig* in the area from the end of the 19<sup>th</sup> century until today – mainly highlighted by references to and analysis of population census results in local detail. Information on additionally available studies of language use and especially educational provision to study *Gàidhlig* (or even being educated through the medium of the language) is taken into account where considered as useful.



<sup>&</sup>lt;sup>2</sup> Digital boundaries courtesy of Ordnance Survey as part of the Geography Products provided by GROS for the 2001 census.

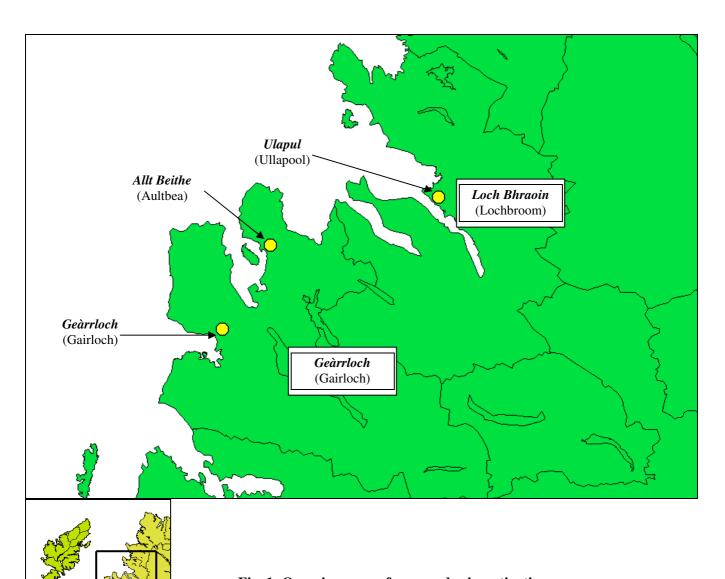


Fig. 1: Overview map of area under investigation

### 2 The Historical Background

The western seaboard of the ancient county of *Ros is Cromba* (Ross & Cromarty) has long retained its traditional language background. This included of course the two large parishes of *Loch Bhraoin* and *Geàrrloch*. In the 19<sup>th</sup> century *Gàidhlig* was the general vernacular of the local population. The New Statistical Account of Scotland (1831-1845) on the one hand mentioned in its report about *Loch Bhraoin*: "The language generally spoken is the Gaelic; but it is evidently losing ground." The parish minister of *Geàrrloch*, however, was not so pessimistic: "I am not aware that it (Gaelic) has lost ground within the last forty years. Some young men, indeed, who have received a smattering of education, consider they are doing great service to the Gaelic, by interspersing their conversation with English words, and giving them a Gaelic termination and accent. These corrupters of both languages, with more pride than good taste, now and then, introduce words of bad English or of bad Scots, which they have learnt from the Newhaven or Buckie fishermen, whom they meet with on the coast of Caithness during the fishing season. The Gaelic, however, is still spoken in as great purity by the inhabitants in general, as it was forty years ago." Circumstances were not to be changed during the forthcoming decades.

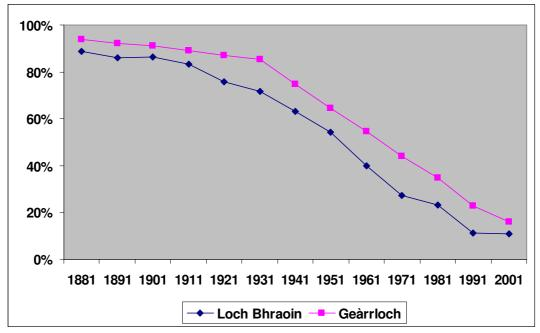


Fig. 2: Gàidhlig-speakers (3 years and over) as percentage of total population between 1881 and 2001 – areas of Loch Bhraoin (Lochbroom) and Geàrrloch (Gairloch)<sup>3</sup>

#### 2.1 From Victorian times until the Second World War (Census 1881-1931)

The first census enumeration exercises about "Gaelic-speakers" in 1881 and 1891 saw only a tiny minority of people speaking no Gàidhlig. In this time John H. Dixon wrote in his much appreciated book about Geàrrloch parish: "To this day the Gaelic language is universal among the people of Gairloch, and they cling to it with the utmost affection..... The Gaelic language is as prevalent in Gairloch to-day as it was ..... nearly fifty years ago, notwithstanding the near approach of the railway and the greatly increased communication by steamer. The religious services of the people are conducted in Gaelic (though short English services are often added); there are scarcely any houses where English is spoken round the table or by the fire-side; though comparatively few are able to read Gaelic. At the same time the knowledge of the English language is undoubtedly on the increase, and the schools are taught in that language. Nevertheless even children fresh from school seldom speak English when playing together" (Dixon, 1886).



<sup>&</sup>lt;sup>3</sup> There was no census taken in 1941 because of World War II – values are therefore interpolated between 1931 and 1951.

Number of persons and percentage of <i>Gàidhlig-</i> speakers in selected districts of <i>Loch Bhraoin</i> – 1881 - 1901									
Enumeration district(s)	All persons speaking Gàidhlig  Monolingua  of all Gàid  speake								
	1881 <sup>4</sup>	1891	1901	1891	1901				
Am Poll Bàn, Rìf & Inbhir Pollaidh		402	327	205	92				
(Polbain, Reef & Inverpolly)		89.5 %	87.9 %	51.0 %	28.1 %				
Aichillidh Bhuidhe & Am Poll Glas	831	300	253	205	81				
(Achiltibuie & Polglass)	79.3 %	91.7 %	91.7 %	51.0 %	29.3 %				
Bad an Sgàlaidh & Cùl na Creige	]	198	159	87	39				
(Badinscally & Culnacraig)		95.7 %	95.8 %	43.9 %	24.5 %				
Srath Chainneart & Langail	]	102	85	14	5				
(Strathkanaird & Langwell)		83.6 %	77.7 %	13.7 %	5.9 %				
Tannara Mòr	116	92	66	23	2				
(Tanera Island)	97.5 %	96.8 %	93.0 %	25.0 %	3.0 %				
Eilean Mhàrtainn	38	43	30	8	7				
(Martin Island)	90.5 %	91.5 %	90.9 %	18.6 %	23.3 %				
Ulapul	809	674	534	76	52				
(Ullapool)	90.2 %	77.6 %	75.7 %	11.3 %	9.7 %				
A'Mhòr Choille & An Rubha		152	93	27	5				
(Morefield & Rhue)		94.4 %	91.2 %	17.8 %	5.4 %				
Àird Mhèar & Ceann a' Chaolais	446	77	67	19	11				
(Ardmair & Kennachaolish)	95.5 %	89.5 %	98.5 %	24.7 %	16.0 %				
Bruthaichean Ulapuil		54	52	9	13				
(Braes of Ullapool)		81.8 %	86.7 %	16.7 %	25.0 %				
Leac Mhailm & Àird Cheatharnaich		118	103	13	5				
(Leckmelm & Ardcharnich)		55.7 %	66.9 %	11.0 %	4.9 %				
Am Bràigh Mòr & Baile an Lòin		160	112	12	9				
(Braemore & Inverbroom)		78.4 %	72.3 %	7.5 %	8.0 %				
An Leitir & Allt na h-Airbhe		299	277	74	36				
(Letters & Alltnaharrie)		94.9 %	93.0 %	24.7 %	13.0 %				
Am Bad Ràilleach & Achadh Dà	1,486	131	109	32	4				
Dhòmhnaill (Badrallach & Dundonnell)	91.8 %	100 %	94.8 %	24.4 %	3.7 %				
Bada Call & Àird Easaidh		308	271	89	65				
(Badcall & Ardessie)		95.7 %	96.1 %	28.9 %	24.0 %				
Sgoraig & Annat		208	180	116	40				
(Scoraig & An Annaid)		90.8 %	91.8 %	55.8 %	22.2 %				
Gruinneart & Innis an Iasgaich		54	47	3	1				
(Gruinard & Fisherfield)		76.1 %	95.9 %	5.6 %	2.1 %				

Table 1: Number of persons speaking Gàidhlig and all Gàidhlig-speakers as share of population in Loch Bhraoin according to local census data from 1881 to 1901



<sup>&</sup>lt;sup>4</sup> Speaking "habitually" *Gàidhlig*.

More than a quarter of the population was recorded as speaking no English in 1891. This was in line with Dixon's remarks "There are still many of the older people who are unable to speak English fluently, and some who do not understand it at all." Gearrloch was slightly more Gàidhlig-speaking than the parish of Loch Bhraoin due to the presence of the small fishing harbour of Ulapul within its bounds. Some of the adjacent islands where still inhabited like Eilean Iùbh (Isle of Ewe) or Tannara Mòr (Tanera Island) – all strongly Gàidhlig speaking (see table 15) at the time.

Detailed local information is available in census reports until 1901 enabling a good impression of the geographical strength of the language in the area (tables 1-3). Before addressing the official enumeration district figures it is worth to look more closely at the original 1891 census forms<sup>5</sup> (Duwe, 2006) providing interesting additional information. Generally the official census figures were still underestimating the real strength of the language because these statistics looked at the total population present at census night. The population figures included returns from occasional visitors and counted also children aged less than three years although their language preferences were not enumerated at all. The respective "corrected" 1891 details about three small communities in *Loch Bhraoin* or *Geàrrloch* are described below:

- Aichillidh Bhuidhe & Am Poll Glas (Achiltibuie & Polglass): These crofting hamlets in the more remote Coigeach peninsula were "officially" 91.7 % Gàidhlig-speaking in 1891. However, in fact 289 of the 295 residents (98.0 %) spoke Gàidhlig. The six persons "with no Gaelic" comprised a tailor's wife (born in Olrig, Caithness) and her youngest daughter, an imbecile pauper and his son as well as two young relatives of a crofter family: The eight year old niece had been born in Greenock and the four year old nephew came from anglicised Stornoway.
- Bad an Sgàlaidh & Cùl na Creige (Badinscally & Culnacraig): These neighbouring townships were even 99.0 % Gàidhlig-speaking in terms of the resident population. Among the 193 residents just two persons did not "G&E" or "G" marked on their registration sheets. However, even these returns can only be described as doubtful. A 57 old crofter with "no Gaelic" was living side by side with his twin brother who was counted as Gàidhlig only speaker. The other interesting return came from a nine year old girl whose parents were also Gàidhlig monolinguals!
- *Inbhir Àsdail* (Inverasdale): This group of tiny hamlets between *An t-Eirtheaire* (Coast) and *Nàst* (Naast) on the south-western shores of *Loch Iùbh* (Loch Ewe) was also as *Gàidhlig*-speaking as any crofting settlement in the area. 319 of the 320 residents spoke the *Gàidhlig* in 1891. The only local return with "\_\_\_" in the language row came from a six year old girl.

Keeping the notorious under-estimations in the official census figures in mind it is still worthwhile to investigate the existing geographic differences in the area. In *Loch Bhraoin* (table 1) *Gàidhlig* dominated in almost all communities. Even in the fishing harbour *Ulapul* (Ullapool) four out of five enumerated persons still spoke the local tongue. The only "exotic" result was reported concerning the enumeration district of *Leac Mhailm & Àird Cheatharnaich* (Leckmelm & Ardcharnich) apparently caused by a number of "alien residents" in the estates of Inverlael and Leckmelm including a travelling group of hawkers. Very remarkable indeed were substantial shares of *Gàidhlig* monolinguals in the whole of *Coigeach* as well as in the secluded communities around *Sgoraig*.



<sup>&</sup>lt;sup>5</sup> After a period of 100 years information provided on the original census forms is publicly available. At the time of writing this is already the case for census returns of 1881, 1891 and 1901.

Number of persons and percentage of Gàidhlig-speakers in selected parts of the ecclesiastic parish of Poll Iù (Poolewe) – 1881 - 1901 Monolingual share All persons speaking Gàidhlig<sup>6</sup> of all Gàidhlig-**Enumeration district(s)** speakers<sup>7</sup> 1881<sup>8</sup> 1891 1891 1901 1901 Meallan Ùdraigil & Na h-Òbainean 177 165 46 46 (Mellon Udrigle & Opinan) 95.7 % 96.5 % 26.0 % 28.2 % An Leathad & An t-Achadh Garbh 188 151 36 28 (Laid & Achgarve) 96.9 % 93.2 % 18.5 % 19.1 % Sannda & An t-Eirthire Shìos 138 186 152 26 (Sand & Second Coast) 98.9 % 92.6 % 81.7 % 18.8 % Tùrnaig & Druim a'Choirce 62 69 18 13 1.349 (Tournaig & Drumchork) 95.8 % 29.0 % 86.1 % 18.8 % 95.1 % Allt Beithe & Taigh na Faoilinn 127 22 29 131 (Aultbea & Tighnafiline) 90.3 % 90.1 % 16.8 % 22.8 % Buaile na Lùib & Meallan Theàrlaich 418 328 137 67 (Bualnaluib & Mellon Charles) 95.2 % 96.2 % 32.8 % 20.4 % Àird Làir & Leitir Iùbh 49 40 9 3 (Ardlair & Letterewe) 89.1 % 90.9 % 18.4 % 7.5 % Eilean Iùbh 42 38 30 10 (Isle of Ewe) 97.7 % 97.4 % 96.8 % 33.3 % Ceannasair & An Lòn Dubh 113 10 106 15 (Kernsary & Londubh) 93.4 % 88.3 % 8.8 % 14.2 % Poll Iùbh & Bùra 124 134 11 807 6 84.9 % 88.2 % 8.9 % 4.5 % (Poolewe & Boor) 92.1 % Inbhir Àsdail 327 258 88 66 (Inverasdale) 95.9 % 91.5 % 26.9 % 25.6 % An Uaghaidh & Meallan a'Ghamhna 183 155 57 90 (Cove & Mellongaun) 97.3 % 97.5 % 31.1 % **58.1** %

Table 2: Number of persons speaking *Gàidhlig* and all *Gàidhlig*-speakers as share of population in the ecclesiastic parish of *Poll Iù* (Poolewe) according to census data from 1881 to 1901

The ecclesiastic parish of *Poll Iùbh* (Poolewe) occupied the northern portion of the civil parish of *Geàrrloch*. All enumeration districts reported very high percentages of *Gàidhlig*-speakers (table 2). In the light of the already mentioned weaknesses in the official census population base it is clear that also in this area almost all local residents spoke *Gàidhlig*. The share of monolingual speakers appeared to be highest in the most remote coastal communities, i.e. *Sannda & An t-Eirthire Shìos* (Sand & Second Coast) and *An Uaghaidh & Meallan a'Ghamhna* (Cove & Mellongaun).

Further south (table 3) the prevalence of the *Gàidhlig* language was also impressive. With the exception of the enumeration district of *Uachdar Chàirn & Baile Theàrlaich* (Auchtercairn & Charleston) English

<sup>&</sup>lt;sup>8</sup> Speaking "habitually" *Gàidhlig*.





<sup>&</sup>lt;sup>6</sup> Percentages of *Gàidhlig*-speakers above 50 % are denoted in bold figures.

Percentages of persons speaking "Gaelic only" which exceed 10 % are shown in bold figures.

monolingual residents were hard to find. Even in this sole example the 1891 result was not repeated in 1901. Figures had been apparently distorted then by the presence of families headed by police constables, bank agents or public school teachers. In those circles Gàidhlig was of course not en vogue in this period. Strongest Gàidhlig community in the district was Mealabhaig (Melvich) with a substantial share of Gàidhlig monolinguals.

Number of persons and percentage of <i>Gàidhlig-</i> speakers in selected parts of the ecclesiastic parish of <i>Geàrrloch</i> (Gairloch) – 1881 - 1901									
Enumeration district(s)	All perso	ns speaking	Monolingual share of all <i>Gàidhlig</i> - speakers <sup>10</sup>						
	1881 <sup>11</sup>	1891	1901	1891	1901				
Mealabhaig & Allt Ghrìsean		311	268	218	75				
(Melvaig & Aultgrishin)		97.2 %	93.4 %	70.1 %	28.0 %				
Earradal a Tuath & Alltan Phàdraig		115	90	46	39				
(North Erradale & Peterburn)		97.5 %	96.8 %	40.0 %	43.3 %				
Sannda Mhòr & Sannda Bheag		197	191	91	50				
(Big Sand & Little Sand)		94.3 %	95.0 %	46.2 %	26.2 %				
An Lòn Mòr, Mìtheall & An t-Srath		308	317	81	32				
(Lonemore, Mial & Strath)		91.1 %	88.8 %	26.3 %	10.1 %				
Uachdar Chàirn & Baile Theàrlaich	2,003	104	107	6	_				
(Auchtercairn & Charleston)	92.6 %	59.1 %	79.3 %	5.8 %					
Tealladal & Slèiteadal		39	39	_	3				
(Talladale & Slattadale)		88.6 %	88.6 %		7.7 %				
Ceann Loch Iùbh & An Cromasag		104	92	15	3				
(Kinlochewe & Cromasaig)		89.7 %	80.7 %	14.4 %	3.2 %				
Bràigh Cheann Loch Iùbh		101	83	11	3				
(Heights of Kinlochewe)		95.3 %	93.3 %	10.9 %	3.6 %				
Earradal a Deas & An Rubha Dearg		147	119	63	25				
(South Erradale & Redpoint)		93.6 %	92.2 %	42.9 %	21.0 %				
Bad a'Chrò & Sìldeag		307	328	72	61				
(Badachro & Shieldaig)		89.8 %	84.1 %	23.5 %	18.6 %				
Eilean Thòiriosdal & Eilean Tioram <sup>12</sup>	_	33	51	4	6				
(Horisdale Island & Dry Island)		82.5 %	94.4 %	12.1 %	11.8 %				
Diabaig a Tuath & A'Chreag	115	91	61	44	20				
(Diabaig North & Craig)	100 %	100 %	98.4 %	48.4 %	32.8 %				

Table 3: Number of persons speaking Gàidhlig and all Gàidhlig-speakers as share of population in the ecclesiastic parish of Geàrrloch (Gairloch) according to census data from 1881 to 1901



<sup>&</sup>lt;sup>9</sup> Percentages of *Gàidhlig*-speakers above 50 % are denoted in bold figures.

 $<sup>^{10}</sup>$  Percentages of persons speaking "Gaelic only" which exceed 10 % are shown in bold figures.

<sup>&</sup>lt;sup>11</sup> Speaking "habitually" *Gàidhlig*.

<sup>&</sup>lt;sup>12</sup> The islands were uninhabited in 1881.

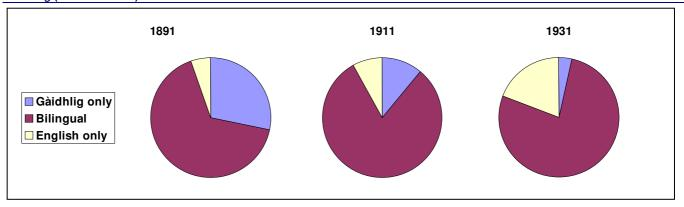


Fig. 3: Share of population speaking *Gàidhlig* and/or English in the study area according to census results in 1891, 1911 and 1931

As everywhere in the Highlands the official education policy did not get overwhelming support for its apparent neglect of the local language. As Dixon stated plainly: "There has been much diversity of opinion upon the question whether it would not be better that the Gaelic language should be discouraged and be assisted to die out. I believe some few of the Highlanders themselves have adopted this unpatriotic view, but the contrary opinion ... now appears to be gaining ground. It seems quite possible that the Highlander may not only have a thorough command of English, but may also retain his own expressive language with its ennobling traditions". Unfortunately such an opinion was not well received by the then Inspector of Schools for Ross, Caithness and Sutherland Mr. D. Sime. He wrote officially in 1878: "I should regard the teaching of Gaelic in schools in any shape or form as a most serious misfortune" (Campbell, 1945). This attitude had a very destructive influence on the self-confidence of the Gàidhlig speaking population but the close knit communities still sticked to the language in day-to-day communication. The strong Protestant (especially Free Church) congregations were an additional factor in keeping Gàidhlig at the heart of the communities.

Right until the 1931 census *Gàidhlig* speaking remained universal in both parishes with the only exception of the township of *Ulapul* (Ullapool) where English made its first inroads with an increased number of incomers and visitors. Due to the influence of English-only instruction in schools the *Gàidhlig* monolingual population became more and more confined to the elderly and to pre-school children. Nonetheless even in 1931 there were 150 inhabitants recorded as speaking no English. The area was still seen as a stronghold of *Gàidhlig* even by foreign linguists. Carl Borgstrøm pointed out in his famous linguistic study on the dialects of Skye and Ross-shire in 1938: "I started my investigations near Gairloch .... I stayed there for a fortnight; my chief informant was John MacKenzie ... but I believe that almost everybody in that little community of six or seven houses contributed something to my material.... In the structure of their phonological systems, the dialects ... do not differ from the dialects of the Hebrides and Skye." He mainly used material from informants in An Rubha Dearg (Red Point) and Allt Beithe (Aultbea) but could also find suitable study partners from Poll Iùbh (Poolewe) and Ceann Loch Iùbh (Kinlochewe) in those days (Borgstrøm, 1941). Before the dawn of World War II Gàidhlig was still alive and well in the northern parishes of Taobh Siar Rois (Wester Ross).

Loch Bhraoin & Geàrrloch									
Subject \ Census 1881 1891 1901 1911 1921 1931									
Gàidhlig-speakers (3 years +)	8,042	7,214	6,229	5,283	4,177	3,466			
% of total population	91.5 %	89.2 %	88.9 %	86.4 %	81.9 %	79.1 %			

Table 4: Number of *Gàidhlig*-speakers (3 years and over) in *Loch Bhraoin & Geàrrloch* (Lochbroom & Gairloch) and percentage of total population speaking *Gàidhlig* during 1881-1931



### 2.2 Developments in the late 20<sup>th</sup> century (Census 1951–2001)

The social and economic disruption by the war proved to be very substantial in the area. There was a reduction in population by 20 % during the period 1931 to 1951 in both parishes. Between 1931 and 1951 the population share of *Gàidhlig*-speakers fell from 79.1 % to 60.2 %. According to census data there were only seven people left in 1951 who could not speak English. Of course the older generation still was overwhelmingly *Gàidhlig*-speaking.

Loch Bhraoin & Geàrrloch									
Subject \ Census 1951 1961 1971 1981 1991 2001									
Gàidhlig-speakers (3 years +)	2,069	1,571	1,215	1,037	761	610			
% of total population	60.2 %	47.9 %	36.2 %	29.3 %	16.7 %	13.4 %			

Table 5: Number of Gàidhlig-speakers (3 years and over) in Loch Bhraoin & Geàrrloch (Lochbroom & Gairloch) and percentage of total population speaking Gàidhlig during 1951-2001

A report on *Gàidhlig*-speaking schoolchildren (Scottish Council for Research in Education, 1961) sheds some light on the strength of the language among school aged children in the 1957/58 school year. Still a few first language speakers were around in the local primary schools: They numbered five in *Loch Bhraoin* and four in *Geàrrloch*. Accordingly 3 % of the school population still had *Gàidhlig* as their preferred language. There is no data on those pupils who knew it as a second language but there might have been still a few. Nonetheless only a small minority of children grew up in a *Gàidhlig*-speaking environment. Many of the older people preferred to speak English to their children or grandchildren fearing that *Gàidhlig* "would hold them back". Other children had to cope with intensive peer pressure from English speaking monoglots. The author heard it many times in *Geàrrloch* during a stay in the late 1970s: "We would speak to them in Gàidhlig but they always replied in English."

The census of 1961 presented a further massive decline in the number and percentage of Gàidhlig-speakers – not very surprising indeed. Nonetheless three of the four CCEDs (County Council Electoral Divisions) in the area had a majority of Gàidhlig-speakers: Coigeach (54.6 %), Poll Iùbh (55.2 %) and Geàrrloch (59.5 %). The major decline was experienced around Ulapul where only a third of the inhabitants still spoke Gàidhlig (table 18). Afterwards the county authorities became slightly more positive with the introduction of the Ross & Cromarty Education Scheme in the early 1960s which allowed the use of the language in school with Gàidhlig mother tongue speakers. For the west coast schools this came rather late to make up for the mistakes done during the last century. The 1971 census results showed that young Gàidhlig speakers had become a rarity in Loch Bhraoin (a share of 5 % for those aged 5-24); in Geàrrloch this figure was still remarkably high at around 20 %. These figures contrasted sharply with those at pensionable age (66 % in Loch Bhraoin and even 78 % in Geàrrloch spoke Gàidhlig – see tables 19 and 22). All in all there was no CCED in 1971 left with a Gàidhlig-speaking majority.

During the next few years there was depressingly little done to keep the language alive. The once frequently held *Gàidhlig* services of the various Protestant denominations were discontinued one by one as the older generation passed away and English only became the game of the day. Little attempts were made to teach *Gàidhlig* as a second language and with no real vigour (see fig. 4 and 5). The bilingual street signs in *Ulapul* seemed to be the last relics of a not so distant past when the streets were filled with lively *Gàidhlig* voices. At a time when the first signs of a "Gaelic Renaissance" surfaced (especially on nearby *An t-Eilean Sgitheanach*) it stayed very quiet in *Taobh Siar Rois*.



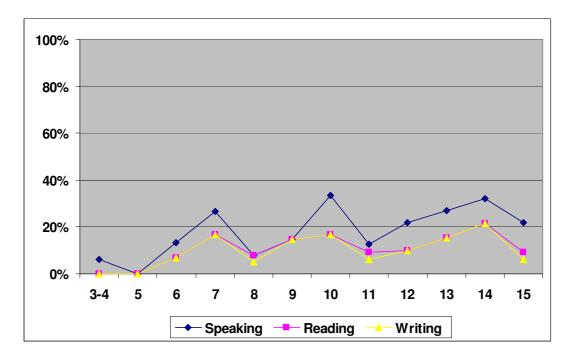


Fig. 4: Percentage of children able to speak, read or write *Gàidhlig* in different age groups in 1981 – *Loch Bhraoin* (Lochbroom)

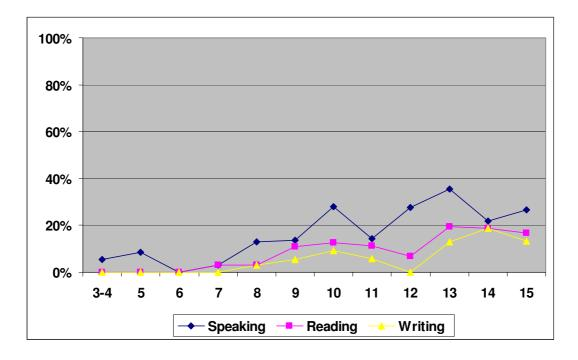


Fig. 5: Percentage of children able to speak, read or write *Gàidhlig* in different age groups in 1981 – *Geàrrloch* (Gairloch)

In 1981 the educational success of *Gàidhlig* language teaching (if any) in both parishes was minimal as depicted in figures 4 and 5. But still census output areas existed with more than 40 % *Gàidhlig*-speakers - all of them in more remote communities of the area (tables 20 and 22): *Aichillidh Bhuidhe* (Achiltibuie) and *An t-Alltan Dubh* (Altandhu) in *Coigeach* northwest of *Ulapul* as well as *Mealbhaig* (Melvaig), *Inbhir Asdail* (Inverasdale), *Meallan Theàrlaich* (Mellon Charles) and *Meallan Ùdraigil* 



(Mellon Udrigle) near *Geàrrloch*. Although the number of speakers due to the age structure of the *Gàidhlig* speaking population went down relentlessly the private attitudes towards the language were slowly changing also in this rural area. Still lagging behind developments in other areas the *croileagan* movement was able to get a foothold with the opening of *Gàidhlig*-speaking playgroups – first in *Geàrrloch* and then at the beginning of the 1990s in *Ulapul*. Even the new local museum *Taigh Tasgaidh Gheàrrloch* (Gairloch Heritage Museum) started to inform visitors about the linguistic history of the area – often to their astonishment and surprise. These first tiny steps were of course not sufficient to improve the state of the language until 1991 - especially when considering that educational provision in primary and secondary schools had reached an all time low.

In the 1991 census language transmission was found to be very weak in the district of *Ros is Cromba* (Ross & Cromarty). Only 96 families remained where all adults were *Gàidhlig*-speaking. All dependent children spoke *Gàidhlig* in only 46 % of these households. In a further 12 % some of the children did so. Such figures were in stark contrast with the situation in families in the neighbouring district of *An t-Eilean Sgitheanach & Loch Aillse* (Skye & Lochalsh) where language transmission was found to be much more efficient (table 6).

	Census 1991: Households with dependent children aged 3 and over									
	An t-Eilean	Sgitheanach &	Loch Aillse	Ros is Cromba, Cataibh & Loch Abar						
Household	No children	Some ch.	All children	No children	Some ch.	All children				
composition	speak	speak	speak	speak	speak	speak				
	Gàidhlig	Gàidhlig	Gàidhlig	Gàidhlig	Gàidhlig	Gàidhlig				
All adults	56	14	188	86	15	80				
speak G.	(21.7 %)	(5.4 %)	(72.9 %)	(47.5 %)	(8.3 %)	(44.2 %)				
Some adults	176	39	105	496	54	80				
speak G.	(55.0 %)	(12.2 %)	(32.8 %)	(78.7 %)	(8.6 %)	(12.7 %)				
No adults	490	52	84	8,068	187	157				
speak G.	(78.3 %)	(8.3 %)	(13.4 %)	(95.9 %)	(2.2 %)	(1.9 %)				
Total	722	105	377	8,650	256	317				
	(60.0 %)	(8.7 %)	(31.3 %)	(93.8 %)	(2.8 %)	(3.4 %)				

Table 6: Households according to language abilities of parents and dependent children in 1991 for *Ros is Cromba, Cataibh & Loch Abar* (Ross & Cromarty, Sutherland & Lochaber) and *An t-Eilean Sgitheanach & Loch Aillse* (Skye & Lochalsh)

The wind of change, however, did not bypass the area. Many parents became very much concerned about the loss of cultural values with the demise of *Gàidhlig*. They wanted to ensure that the local language should play an important role in the education of their offspring. The most enthusiastic mothers or fathers came from two very different strands. Many were born locally and had been deprived from speaking the language by their own parents. Others had moved into the area recently – sometimes even from England or abroad – and found it absolutely normal that their children should speak also the language of the area. There were of course some technical problems to be solved (accommodation for playgroups, teachers, money, etc.) but astonishingly (but not surprisingly) some opposition was voiced from local people as well. The decades of brainwashing exercise by the educational system still showed some results. Notwithstanding this *Gàidhlig*-medium education eventually was introduced in two primary schools of the area: *Geàrrloch* (1990) and *Ulapul* (1993). Especially *Ulapul* (Ullapool) experienced a flying start and recorded a remarkable intake of 11 in the first year. This strong performance was repeated until today with approximately a third of all pupils entering GME. *Geàrrloch* on the other hand



had many ups and downs mainly caused by the lack of suitable teachers but nevertheless the torch was held up through all the storms of bureaucracy and partial complacency of the local *Gàidhlig* community.

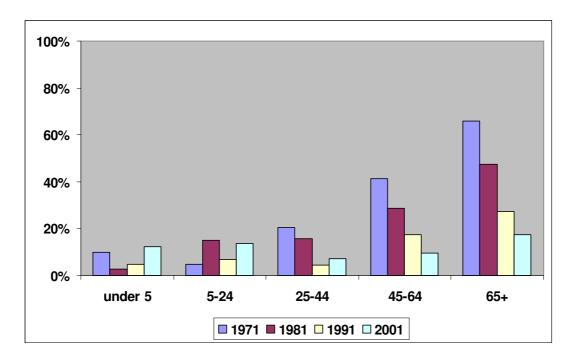


Fig. 6: Percentage of *Gàidhlig*-speakers in different age groups between 1971 and 2001 – Area of *Loch Bhraoin* (Lochbroom)<sup>13</sup>

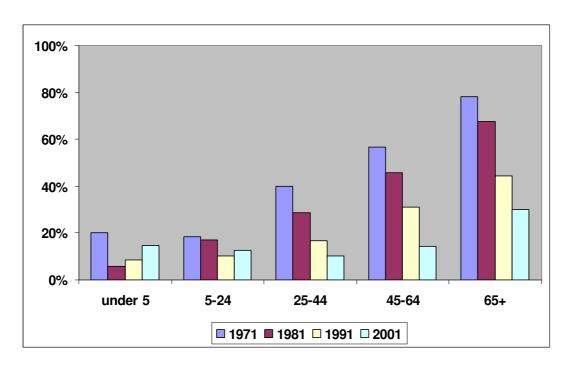


Fig. 7: Percentage of *Gàidhlig*-speakers in different age groups between 1971 and 2001 – Area of *Geàrrloch* (Gairloch)



 $<sup>^{13}</sup>$  Under 5:  $G\`{a}idhlig$  abilities in the age group 3-4 until 1991, in 2001 in all age groups 0-4.

The census results of 2001 provided a very diverse picture with the parish of *Geàrrloch* still losing speakers at a high rate and *Loch Bhraoin* experiencing a dramatic consolidation. The latter of course was caused by the very positive developments in *Ulapul* both in education and in a general enthusiasm of many adults towards *Gàidhlig*. In this context it is very informative to look at the language intensity in different age groups between 1971 and 2001 (figures 6 and 7). There has been an increase of *Gàidhlig*-speaking in younger age groups in *Loch Bhraoin* as well as in *Geàrrloch*.

### 2.3 Development of literacy in Gàidhlig between 1971 and 2001

Further evidence of the frequent use of *Gàidhlig* in other spheres than the home can be provided in looking at the information on the ability to read or write *Gàidhlig* (see tables 7 and 8 below).

		er of <i>Gài</i> ability to	0 1		Percentage of Gàidhlig-speake with ability to read Gàidhlig			
	1971	1981	1991	2001	1971	1981	1991	2001
Loch Bhraoin (Lochbroom)	200	219	127	163	47.1 %	54.9 %	48.5 %	65.2 %
Geàrrloch (Gairloch)	465	373	274	224	59.6 %	58.5 %	54.7 %	61.5 %

Table 7: Number of people able to read *Gàidhlig* and *Gàidhlig* readers as a percentage of *Gàidhlig*-speakers (1971-2001)

		er of <i>Gài</i> bility to	0 1		g			
	1971	1981	1991	2001	1971	1981	1991	2001
Loch Bhraoin (Lochbroom)	95	142	97	126	22.4 %	35.6 %	37.0 %	50.4 %
Geàrrloch (Gairloch)	190	214	185	167	24.4 %	33.5 %	36.9 %	45.9 %

Table 8: Number of people able to write *Gàidhlig* and *Gàidhlig* writers as a percentage of *Gàidhlig*-speakers (1971-2001)

In 1971 the ability to read *Gàidhlig* was a direct function of the strength of the Free Church which used to stick to the language in worship and Sunday schools. Not unexpectedly the CCED of *Ulapul* had the lowest percentage of *Gàidhlig* readers, only 45.2 % of *Gàidhlig* speakers could also read written text in the language. The remaining more rural electoral divisions showed far higher percentages: *Coigeach* (56.5 %), *Poll Iùbh* (52.9 %) and *Geàrrloch* (68.1 %). The latter was surpassed on the mainland only by the adjacent remote parish of *A'Chomraich* (Applecross). Rather interestingly writing ability did not show such a large variation over the area.

The educational history of the last decades is shown in figures 8 and 9 where reading ability is demonstrated for major age groups. It can clearly be seen that the success of school education started only in the 1980s. It reached satisfactory levels as late as the start of the 21<sup>st</sup> century. Nowadays reading and writing abilities within the *Gàidhlig* speaking population are nearly the same everywhere.



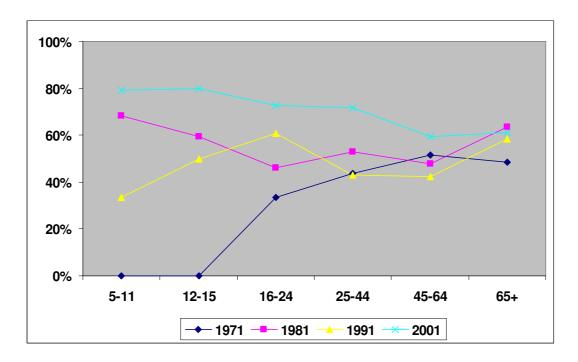


Fig. 8: Persons able to read *Gàidhlig* as a percentage of *Gàidhlig*-speakers in different age groups (1971-2001): *Loch Bhraoin* 

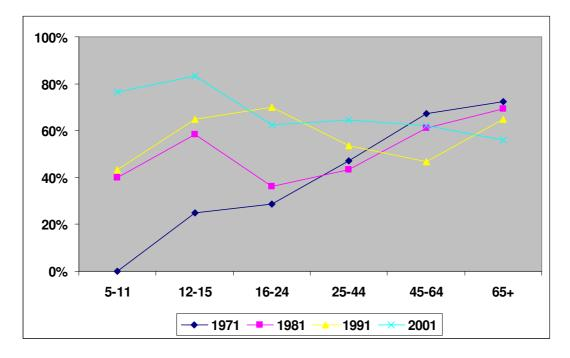


Fig. 9: Persons able to read *Gàidhlig* as a percentage of *Gàidhlig*-speakers in different age groups (1971-2001): *Geàrrloch* 



#### 3 The Situation of 2001 in Focus

Census results for 2001 were the most comprehensive and detailed information base ever provided for Scotland. This was also true for the inclusion of questions on *Gàidhlig* language knowledge. Two new aspects were introduced:

- 1. Persons were asked whether they were "able to understand spoken Gaelic".
- 2. Children under the age of 3 were enumerated regarding their language abilities.

The following sections will describe generally the distribution of language abilities (inter-generational and community by community) and the specific conditions of the younger age groups in local primary school catchments.

### 3.1 General overview: Gàidhlig language capabilities in 2001

There is a marked difference in comparing the census results for both areas - Loch Bhraoin and Geàrrloch. The latter is still the more strongly Gàidhlig parish; the former shows more dynamics in the language community.

In general the following conclusions may be drawn from the 2001 census information (special consideration is given to educational aspects in section 3.2 dealing with the young generation in school catchments) for *Loch Bhraoin* (Lochbroom):

- The *Gàidhlig* language abilities (fig. 10) are now comparable between the older to younger generations. Roughly 8 % of the pre-school children at least understand the language. The small intergenerational difference between values for the age group 3-24 and the total population (table 9) is especially encouraging.
- A considerable increase in *Gàidhlig*-speaking has occurred since 1991 (table 9) in younger age groups. In the age cohort of 3-24 the percentage of *Gàidhlig*-speakers is up by 7.0 %. Even overall there was only a slight decrease by 0.6 % since 1991.
- Locally the language strength varies considerably. The detail of census output areas show those being able to speak the language ranged from a share of roughly 22 % in *An Leitir* (Letters) in the south of the parish to some 4 % in parts of *Ulapul* (table 20). The corresponding figures for the "understands spoken Gaelic" category reach their extreme values in the same places and range between around 32 % and more than 6 % (table 23).
- Fig. 11 outlines that even in 2001 about 45 % of the population lived in neighbourhoods where over 20 % of the people knew at least some *Gàidhlig*.
- Literacy in the language is dramatically improving with 65.2 % of speakers being able to read and 50.4 % of speakers able to write text in the language.
- In the new category of children aged less than 3 years there were only a few reported as being able to speak *Gàidhlig* (2 children) or to understand spoken *Gàidhlig* (3 children).
- In addition to those able to speak *Gàidhlig* (10.9 % of the population) 156 inhabitants (6.8 %) were at least able to understand, read or write the language.



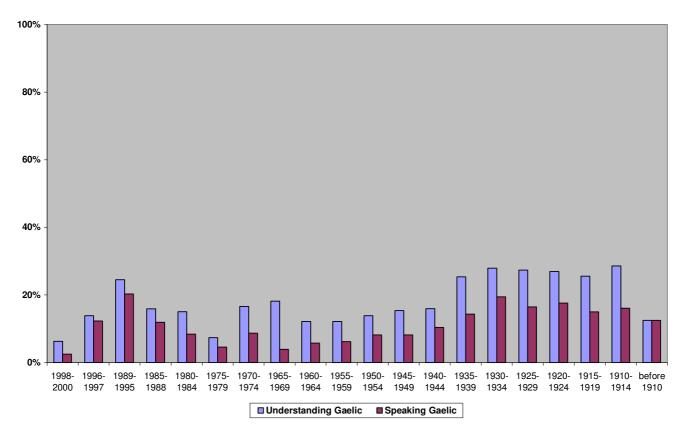


Fig. 10: Percentage of population able to understand or speak *Gàidhlig* and year of birth – *Loch Bhraoin* (Lochbroom) according to Census 2001

Age group			20		19	91	Diff.		
	Knov	ving <sup>14</sup>	Able to	speak &	Able to speak		Able to speak		2001 –
	Gàid	dhlig	read G	àidhlig	Gàidhlig		Gàidhlig		1991
0-2	5	6.3 %	0	0.0 %	2	2.5 %	n/a	n/a	n/a
3-4	9	13.9 %	1	1.5 %	8	12.3 %	3	4.8 %	+ 7.5 %
5-11	52	24.5 %	34	16.0 %	43	20.3 %	9	4.6 %	+15.7 %
12-15	20	15.9 %	12	9.5 %	15	11.9 %	6	6.2 %	+ 5.7 %
16-24	19	11.2 %	8	4.7 %	11	6.5 %	23	8.6 %	- 2.1 %
3-24	100	17.5 %	55	9.6 %	77	13.5 %	41	6.5 %	+ 7.0 %
All ages	406	17.7 %	163	7.1 %	250	10.9 %	262	11.5 %	- 0.6 %
Difference		- 0.2 %		+ 2.5 %	·	+ 2.6 %	·	- 5.0 %	

Table 9: Knowledge of Gàidhlig in younger age groups in Loch Bhraoin (Lochbroom) in 2001 and 1991



 $<sup>^{14}</sup>$  Persons able to understand spoken  $G\grave{a}idhlig$  and/or able to speak, read or write  $G\grave{a}idhlig$ .

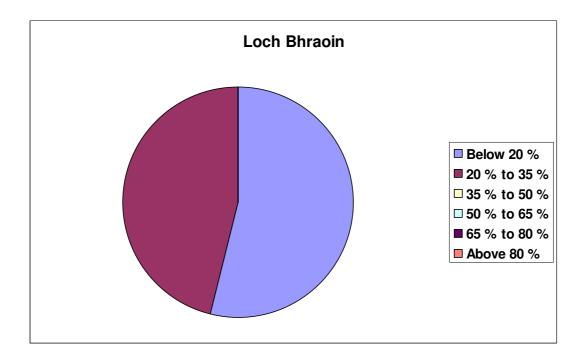


Fig. 11: Share of population living in neighbourhoods (census output areas) with different intensity of language knowledge in *Loch Bhraoin* (Lochbroom) according to Census 2001

Conditions in the area of *Geàrrloch* (Gairloch) around 2001 may be characterised as follows:

- There is a considerable decrease in *Gàidhlig* language abilities (fig. 12) from older to younger generations. Roughly 10 % of the pre-school children know the language. The intergenerational difference (table 10) has been remarkably reduced from 13.3 % in 1991 to 3.1 % in 2001.
- A slight increase in *Gàidhlig*-speaking has occurred since 1991 (table 10) in younger age groups. In the age cohort of 3-24 the percentage of *Gàidhlig*-speakers is up by over 2 %.
- Results are not the same over the whole parish. The local detail of census output areas show those being able to speak the language ranged from a share of roughly 28 % in *Mealbhaig* (Melvaig) to some 7 % in *Bad a'Chròtha* (Badachro). The corresponding figures for the "understands spoken Gaelic" category vary between around 33 % also in *Mealbhaig* and more than 13 % in *Poll Iùbh* (Poolewe).
- About two thirds of the population live in neighbourhoods where over 20 % of the people know at least some *Gàidhlig* (fig. 13).
- *Gàidhlig* literacy is relatively high with 61.5 % of speakers being able to read and 45.9 % of speakers able to write the language.
- In the new category of children aged less than 3 years two entrants were counted as able to speak *Gàidhlig* and another two as able to understand spoken *Gàidhlig*.



• In addition to those able to speak *Gàidhlig* (15.9 % of the population) 155 inhabitants (6.8 %) were at least able to understand, read or write the language.

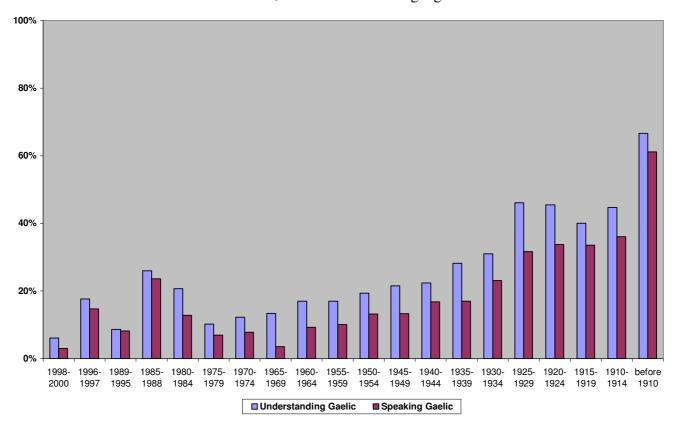


Fig. 12: Percentage of population able to understand or speak *Gàidhlig* and year of birth – *Geàrrloch* (Gairloch) according to Census 2001

Age group			20		19	Diff.			
	Knov	wing <sup>15</sup>	Able to	speak &	Able to speak		Able to speak		2001 –
	Gài	dhlig	read G	aidhlig	Gàidhlig		Gàidhlig		1991
0-2	4	6.1 %	0	0.0 %	2	3.0 %	n/a	n/a	n/a
3-4	6	17.7 %	1	2.9 %	5	14.7 %	5	8.5 %	+ 6.5 %
5-11	18	8.7 %	13	6.3 %	17	8.2 %	23	10.4 %	- 2.2 %
12-15	33	26.0 %	25	19.7 %	30	23.6 %	17	13.9 %	+ 9.7 %
16-24	25	15.4 %	10	6.2 %	16	9.9 %	20	8.6 %	+ 1.3 %
3-24	82	15.4 %	49	9.2 %	68	12.8 %	65	10.2 %	+ 2.6 %
All ages	519	22.7 %	224	9.8 %	364	15.9 %	499	23.5 %	- 7.6 %
Difference		- 7.3 %		- 0.6 %	•	- 3.1 %		- 13.3 %	

Table 10: Knowledge of Gàidhlig in younger age groups in Geàrrloch (Gairloch) in 2001 and 1991

 $<sup>^{15}</sup>$  Persons able to understand spoken  $G\grave{a}idhlig$  and/or able to speak, read or write  $G\grave{a}idhlig$ .





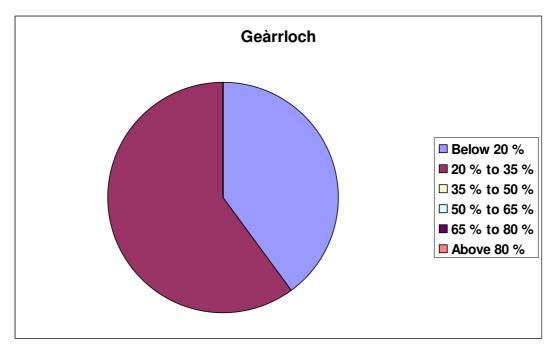


Fig. 13: Share of population living in neighbourhoods (census output areas) with different intensity of language knowledge in *Geàrrloch* (Gairloch) according to Census 2001

### 3.2 Children with knowledge of Gàidhlig in primary school catchments

It is possible to calculate numbers and percentages for different age groups in school catchments by using local area statistics. This data has been attributed to pre-school age (0-4), primary school age (5-11) and secondary school age (12-15). As an additional indicator a column is provided in table 11 with the age group of 24-35 representing roughly the language abilities of possible parents.

The educational efforts in both parishes show some effects in the census results. Generally it seems that the influence of *Gàidhlig*-medium developments is the overall factor in this positive improvement – the tuition of *Gàidhlig* as a second language, however, can only be described as either non-existent (in *Loch Bhraoin*) or inefficient (in *Geàrrloch*):

- <u>Pre-school children</u>: *Cròileagan* and *Gàidhlig*-medium nurseries existed in *Ulapul* and *Geàrrloch*. Outside these locations there were very few children under the age of 5 who knew any *Gàidhlig*.
- <u>Primary school children</u>: Two primary schools in the area offered *Gàidhlig* medium education: *Geàrrloch* (6 pupils in 2000/2001) and *Ulapul* (50 pupils). These numbers correspond almost exactly with the census returns and meant 3.1 % and 25.1 % respectively of the whole school population in those areas. On the one hand this underlines the effectiveness of this first language approach, on the other hand this shows the almost total lack of second language teaching in primary schools of the area.
- <u>Secondary school children</u>: In secondary stages S1 and S2 13 pupils were learning *Gàidhlig* as "fluent speakers" (10 in *Ulapul* and 3 in *Geàrrloch*) at the time of the census. 11 pupils had gone through GME before entering secondary education. 27 secondary pupils in Gairloch High School were taking *Gàidhlig* as second language in Ullapool High School there was



no second language provision at all. In conclusion census data were almost identical to the statistics of the corresponding school years.

• <u>Parents</u>: Approximately one in six of the parents had a *Gàidhlig* background. This is roughly in line with the language intensity in the school aged population.

Knowledge of Gàidhlig (Census 2001) in Selected Primary School Catchment Areas								
Primary School(s)	"Pre-School" Age 0-4			"Primary" Age 5-11		"Secondary" Age 12-15		arents'' e 25-34
Aichillidh Bhuidhe (Achiltibuie)	3	15.0 %	1	3.9 %	2	13.3 %	2	22.4 %
Ulapul (Ullapool)	10	9.4 %	50	32.9 %	16	17.6 %	33	17.0 %
Bada Call & Sgoraig (Badcaul & Scoraig)	1	6.7 %	1	3.5 %	2	11.8 %	7	30.4 %
Buaile na Lùib (Allt Beithe) Bualnaluib (Aultbea)	-	-	1	1.8 %	9	25.7 %	5	13.5 %
Inbhir Asdail (Inverasdale)	-	-	5	31.3 %	4	28.6 %	2	22.2 %
Poll Iùbh (Poolewe)	1	6.7 %	2	6.3 %	4	36.4 %	1	3.5 %
Geàrrloch (Gairloch)	8	14.3 %	8	9.5 %	14	24.1 %	16	14.3 %
Ceann Loch Iùbh (Kinlochewe)	1	14.3 %	2	9.5 %	2	22.2 %	1	12.5 %

Table 11: Number and percentage of persons with knowledge of *Gàidhlig* in selected age groups for primary school catchment areas according to the census 2001

These figures show a very large margin for considerable improvements in the intensity of *Gàidhlig* teaching in both parishes. Especially the almost total absence of second language provision leaves much space for further growth. Albeit numerically very limited the already existing language activities have resulted in improved census returns for the catchment area of *Bun-sgoil Ulapuil*. Here both the number and share of population of *Gàidhlig* speakers have increased since 1991. Table 12 illustrates this positive development.

Gàidhlig-speaking population in catchment area of									
Bun-sgoil Ulapuil (Ullapool Primary School)									
Census 1981	246	20.8 %							
Census 1991	181	11.2 %							
Census 2001	195	11.5 %							

Table 12: Number and percentage of persons able to speak *Gàidhlig* in the catchment area of *Bun-sgoil Ulapuil* (Ullapool Primary School) according to census results from 1981 – 2001



### **4 Future Perspectives**

The age structure and geographical distribution of the *Gàidhlig* speaking population is the basis on which future language growth or decline will occur. In both parishes the traditional language has still a considerable base with language community indicators (LCI<sup>16</sup>) of 22.6 % in *Loch Bhraoin* and even 32.6 % in *Geàrrloch*. The language viability indicator (LVI<sup>17</sup>) was far more encouraging in *Loch Bhraoin* than in the settlements of *Geàrrloch* where intergenerational language-maintenance seems to have been less satisfactory (table 13).

	Knowledge of Gàidhlig in 2001								
Area		ng age -24)	All ages		Difference (Language viability indicator)	Born in Scotland (Language community indicator)			
Loch Bhraoin (Lochbroom)	105	16.1 %	406	17.7 %	- 1.6 %	22.6 %			
Geàrrloch (Gairloch)	86	14.4 %	519	22.7 %	- 8.3 %	32.6 %			
In comparison:									
Gaidhealtachd		7.0 %		8.9 %	- 1.9 %	10.0 %			

Table 13: Intergenerational viability and *Gàidhlig*-speakers born in Scotland in *Loch Bhraoin* and *Geàrrloch* compared with the whole *Gaidhealtachd* (Highland) local authority according to census data of 2001

The variation of the local LVI is very high. Generally negative values pre-dominate with the notable exception of the town of *Ulapul*. The LCI is generally below 25 % (tables 23 and 24) with maximum values of 40.9 % at *Leitir* (Letters), 48.6 % at *Mealbhaig* (Melvaig), 42.2 % at *Meallan Theàrlaich* (Mellon Charles) and 41.4 % at *Earradal Shuas* (South Erradale). The knowledge of *Gàidhlig* in younger agegroups (tables 23 and 24) is generally distributed along the lines of educational provision in local schools (see also subchapter 3.2). Maximum values of around 35 % are reached in this age group (under 25 years of age) in or near *Ulapul*.

Since 2001 further positive developments have taken place in the area. The unit in *Geàrrloch* has experienced a strong increase in its roll (figure 14). In 2003/2004 also 17 pre-school children were enrolled at the age of 3 or 4 in the two *Gàidhlig* nursery units at *Geàrrloch* and *Ulapul*. The second language teaching in primary schools has also taken a considerable boost. The recently introduced GLPS scheme covers now all schools of the Gairloch High School catchment area from *Ceann Loch Iùbh* to *Bada Call*. Also bilingual sign-posting along the main road between the East and *Ulapul* has given *Gàidhlig* a more prominent place in the region.

<u>In conclusion:</u> After a century of constant decline *Gàidhlig* is now on the brink of return in the northern part of *Taobh Siar Rois*. Whereas the recent activities have already succeeded in halting the decrease in the parish of *Loch Bhraoin*, it can be assumed that also *Geàrrloch* is not a hopeless candidate any more. The primary school catchment of *Ulapul* has shown the way to succeed in increasing both number and percentage of *Gàidhlig* speakers.

<sup>&</sup>lt;sup>17</sup> LVI: The "Language Viability Indicator" is a measure of the prospective reproductivity of language speakers in a community. It is here defined on the basis of knowledge of *Gàidhlig* in the census and is calculated by the difference of percentages between the age group below 25 years of age and the total population.



January, 2006 2nd Edition

<sup>&</sup>lt;sup>16</sup> LCI: The "Language Community Indicator" is a measure of the relative strength of the language in the "local" population. It is calculated here by taking the values for *Gàidhlig* knowledge only for those who were born in Scotland. This is a rough estimation as many who are born in Scotland come from English speaking homes but nevertheless it is a better approximation of language strength than looking simply at the resident population.

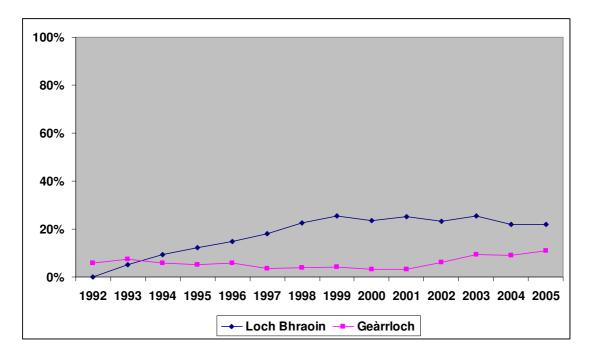


Fig. 14: Share of primary school children attending  $G\`{a}idhlig$ -medium classes in  $Loch\ Bhraoin$  and  $G\'{e}arrloch$  (September 1992 – September 2005)  $^{18}$ 

<sup>&</sup>lt;sup>18</sup> Gaelic Dept, University of Strathclyde.



# I. Supplementary Tables

	Civil 1	Parish
	Loch	Geàrr
Census	Bhraoin	Loch
	(Loch-	(Gairloch)
	broom)	
1881 <sup>19</sup>	3,726	4,316
1891	3,362	3,852
1901	2,769	3,460
1911	2,329	2,954
1921	1,752	2,425
1931	1,439	2,027
1951	787	1,282
1961	596	975
1971	425	790
1981	399	638
1991	262	499
2001	248	362

Table 14: Number of *Gàidhlig-*speakers (aged 3 years and over) for the two civil parishes according to census data from 1881 to 2001

	Civil I	Parish
	Loch	Geàrr
Census	Bhraoin	Loch
	(Loch-	(Gairloch)
	broom)	
1881	88.9 %	94.0 %
1891	86.0 %	92.1 %
1901	86.3 %	91.1 %
1911	83.4 %	89.0 %
1921	75.6 %	87.2 %
1931	71.8 %	85.3 %
1951	54.4 %	64.4 %
1961	40.0 %	54.5 %
1971	27.2 %	44.0 %
1981	23.3 %	34.9 %
1991	11.1 %	22.7 %
2001	10.8 %	15.8 %

Table 15: Gàidhlig-speakers (aged 3 years and over) as percentage of total population for the two civil parishes according to census data from 1881 to 2001

 $<sup>^{\</sup>rm 19}$  The 1881 census question was concerned with "habitually" speaking Gaelic.





Gaelic and Gaelic only between 1881 and 1891:	Total	Gàidhlig	Gàidhlig
Loch Bhraoin & Geàrrloch	Popula-	and Eng-	but no
Census/Selected Area	tion	lish	English
1881 (Speaking "habitually" Gaelic)	8,785	8,0	)42
Loch Bhraoin (Lochbroom) CP	4,191		726
Geàrrloch (Gairloch) CP	4,594		316
Inhabited islands and villages (included in the above)	, i	,	
Eilean Ghruinneart (Gruinard Island)	6		5
Eilean Mhàrtainn (Martin Island)	42	3	8
Tannara Mòr (Tanera Island)	119	1.	16
Eilean Ruisteil (Ristol Island)	1		_
Eilean Tioram (Dry Island)	-		_
Eilean Thòiriosdal (Horisdale Island)	-		_
Eilean Iùbh (Ewe Island)	43	4	22
Ulapul (Ullapool) Vi	897	80	09
Ecclesiastic parishes (differing from areas above)			
Ulapul (Ullapool)	2,573	2,2	240
Loch Bhraoin (Lochbroom)	1,618		486
Poll Iùbh (Poolewe)	2,317		198
Geàrrloch (Gairloch)	3,018		810
Census registration districts (differing from areas above)	2,020		
Coigeach (Coigach)	1,167	94	47
Loch Bhraoin (Lochbroom)	3,024		779
Geàrrloch Tuathanach (Gairloch Northern)	1,461		
Geàrrioch Deasach (Gairloch Southern)	3,018		310
1891	8,091	5,047	2,137
	3,910	2,462	900
Loch Bhraoin (Lochbroom) CP		· · · · · · · · · · · · · · · · · · ·	
Geàrrloch (Gairloch) CP	4,181	2,615	1,237
Inhabited islands and villages (included in the above)	47	35	o
Eilean Mhàrtainn (Martin Island)			8
Tannara Mòr (Tanera Island)	95	69	23
Eilean Ruisteil (Ristol Island)	20	20	-
Eilean Iùbh (Ewe Island)	39	38	-
Eilean Tioram (Dry Island)	9	8	-
Eilean Thòiriosdal (Horisdale Island)	31	21	4
Ulapul (Ullapool) Vi	868	598	76
Ecclesiastic parishes (differing from areas above)	2.422	1.520	500
Ulapul (Ullapool)	2,423	1,530	566
Loch Bhraoin (Lochbroom)	1,487	932	334
Poll lùbh (Poolewe)	2,110	1,403	585
Geàrrloch (Gairloch)	2,071	1,212	652
Census registration districts (differing from areas above)	1.07.4	50.4	400
Coigeach (Coigach)	1,074	584	408
Loch Bhraoin (Lochbroom)	2,836	1,878	492
Geàrrloch Tuathanach (Gairloch Northern)	1,317	829	420
Geàrrloch Deasach (Gairloch Southern)	2,773	1,739	773

Table 16: Number of persons speaking *Gàidhlig* between 1881 and 1891 – selected areas (civil and ecclesiastic parishes, census registration districts, villages or inhabited islands) in *Loch Bhraoin & Geàrrloch* 



Gaelic and Gaelic only between 1901 and 1931:	Total	Gàidhlig	Gàidhlig
Loch Bhraoin & Geàrrloch	Popula-	and Eng-	but no
Census/Selected Area	tion	lish	English
1901	7,004	5,046	1,183
Loch Bhraoin (Lochbroom) CP	3,207	2,302	467
Geàrrloch (Gairloch) CP	3,797	2,744	716
Inhabited islands and villages (included in the above)	3,797	2,744	710
Eilean Mhàrtainn (Martin Island)	33	23	7
Tannara Mòr (Tanera Island)	71	64	2
Eilean Ruisteil (Ristol Island)	/1	04	2
Eilean Russell (Ristol Island) Eilean Iùbh (Ewe Island)	31	20	10
Eilean Tioram (Dry Island)	8	8	10
Eilean Thòiriosdal (Horisdale Island)	46	37	6
Ulapul (Ullapool) Vi	705	482	52
	703	402	32
Ecclesiastic parishes (differing from areas above) <i>Ulapul</i> (Ullapool)	1,958	1,363	307
Loch Bhraoin (Lochbroom)	1,938	939	160
Poll lùbh (Poolewe)	1,836	1,299	399
Geàrrloch (Gairloch)	1,961	1,445	399 317
	1,901	1,443	317
Census registration districts (differing from areas above)  Coigeach (Coigach)	885	591	214
Loch Bhraoin (Lochbroom)	2,322	1,711	253
	2,322 1,118	818	222
Geàrrloch Tuathanach (Gairloch Northern) Geàrrloch Deasach (Gairloch Southern)	2,617	1,885	474
l '	2,017	1,003	4/4
Electoral areas (differing from areas above)	1,033	698	226
Coigeach (Coigach)	940	738	220 146
Loch Bhraoin (Lochbroom)		738 866	95
Dùn Dà Dhòmhnaill (Dundonnell)	1,244		
Geàrrloch (Gairloch)	1,752	1,270	311
Poll Iùbh (Poolewe)	991	711	186
Allt Bèithe (Aultbea)	1,036	750	219
1911	6,112	4,649	634
Loch Bhraoin (Lochbroom) CP	2,794	2,098	231
Geàrrloch (Gairloch) CP	3,318	2,551	403
1921	5,099	3,847	330
Loch Bhraoin (Lochbroom) CP	2,318	1,637	115
Geàrrloch (Gairloch) CP	2,781	2,210	215
1931	4,380	3,316	150
Loch Bhraoin (Lochbroom) CP	2,004	1,406	33
Geàrrloch (Gairloch) CP	2,376	1,910	117

Table 17: Number of persons speaking Gàidhlig between 1901 and 1931 – selected areas (civil or ecclesiastic parishes, census registration districts, electoral areas, villages or inhabited islands) in Loch Bhraoin & Geàrrloch



Gaelic and Gaelic only between 1951 and 1971:	Total	Gàidhlig	Gàidhlig
Loch Bhraoin & Geàrrloch	Popula-	and Eng-	but no
Census/Selected Area	tion	lish	English
1951	3,439	2,063	7
Loch Bhraoin (Lochbroom) CP	1,448	785	2
Geàrrloch (Gairloch) CP	1,991	1,278	5
1961	3,277	1,570	1
Loch Bhraoin (Lochbroom) CP	1,489	596	-
Geàrrloch (Gairloch) CP	1,788	974	1
County council electoral divisions (differing from areas above)			
Ulapul & Dùn Dà Dhòmhnaill (Ullapool & Dundonnell) CCED	1,137	413	-
Coigeach (Coigach) CCED	352	183	-
Poll Iùbh (Poolewe) CCED	1,001	530	-
Geàrrloch (Gairloch) CCED	760	434	-
Included in CP but not part of any CCED above			
Diabaig a Tuath & A'Chreag (Diabaig North & Craig)	27	10	1
<b>1971</b> <sup>20</sup>	3,354	1,215	*
Loch Bhraoin (Lochbroom) CP	1,565	425	*
Geàrrloch (Gairloch) CP	1,795	790	*
County council electoral divisions (differing from areas above)			
Ulapul & Dùn Dà Dhòmhnaill (Ullapool & Dundonnell) CCED	1,280	310	*
Coigeach (Coigach) CCED	285	115	*
Poll Iùbh (Poolewe) CCED	975	435	*
Geàrrloch (Gairloch) CCED	775	345	*

Table 18: Number of persons speaking *Gàidhlig* between 1951 and 1971 – selected areas (civil parishes or county council electoral divisions) in *Loch Bhraoin & Geàrrloch* 

Number of persons and percentage of Gàidhlig-speakers in former County Council Electoral Divisions (Ross & Cromarty and Inverness-shire) (Population aged 3 years and over) 1961/71 Code 1991 Area 1961 1971 1981 2001 Coigeach CG 183 115 109 63 53 41.8 % 41.4 % 12.9 % (Coigach CCED) 54.6 % 17.8 % Ulapul & Ach' Dà Dhòmhnaill UD 413 310 290 199 195 (Ullapool & Dundonnell CCED) 38.2 % 25.8 % 21.0 % 10.4 % 10.9 % GP 325 Geàrrloch (Poll Iùbh) 530 435 263 174 (Gairloch (Poolewe) CCED) 55.2 % 46.5 % 39.3 % 26.6 % 16.2 % Geàrrloch GA 434 313 236 188 345 59.5 % 46.3 % 38.2 % 20.7 % 16.4 % (Gairloch CCED)

Table 19: Number of persons speaking *Gàidhlig* and all *Gàidhlig*-speakers as a percentage of the population (aged three years and over) for pre-1975 county council electoral divisions (CCED) according to census data from 1961 to 2001

 $<sup>^{20}</sup>$  Due to rounding of figures to the nearest 0 and 5 it is impossible to provide exact "Gaelic only" numbers in 1971.



	Loch Bhraoin: Gàidhlig-speaking in Age Groups (1971-2001)											
Age group	197	<b>71</b>	19	81	19	91	2001					
$0-2^{21}$	n/a	n/a	n/a	n/a	n/a	n/a	2	2.5 %				
3-4	5	10.0 %	1	2.7 %	3	4.8 %	8	12.3 %				
5-24	20	4.8 %	80	15.0 %	38	38 6.7 %		13.6 %				
25-44	80	20.5 %	69	15.8 %	35	4.5 %	43	7.1 %				
45-64	155	41.3 %	124	28.5 %	92	17.5 %	60	9.4 %				
65 +	165	66.0 %	125	47.5 %	91	27.2 %	68	17.3 %				
Total (3 +)	425	28.8 %	399	24.3 %	262 11.5 9		248	11.2 %				
<b>Born in Scotland</b>	n/a	n/a	377	29.6 %	247	17.0 %	225	14.8 %				

Table 20: Number and percentage of *Gàidhlig*-speakers in different age groups in *Loch Bhraoin* (Lochbroom) according to data from 1971 to 2001

Number and percentage of <i>Gàidhlig-</i> speakers <sup>22</sup> <i>Loch Bhraoin</i>											
Map No	Census output area <sup>23</sup>	1	981	1	991	2001					
01	Aichillidh Bhuidhe (Achiltibuie)	54	45.6 %	20	15.1 %	9	6.6 %				
02	An t-Alltan Dubh (Altandhu)	39	42.2 %	29	26.2 %	21	15.7 %				
03	A'Mhòr Choille (Morefield)	16	25.4 %	14	11.6 %	23	14.5 %				
	Inbhir Pollaidh (Inverpolly)	9	32.0 %								
04	Bruthaichean Ulapuil (Braes of Ullapool)	10	18.4 %	6	6.6 %	7	7.1 %				
05	Ulapul (Ullapool) 1a	27	17.7 %	15	14.7 %	8	11.6 %				
06	Ulapul (Ullapool) 1b			10	10.3 %	7	3.7 %				
07	Ulapul (Ullapool) 2a	68	24.9 %	16	11.7 %	17	14.8 %				
08	Ulapul (Ullapool) 2b			17	11.6 %	19	13.7 %				
09	Ulapul (Ullapool) 3a	62	21.2 %	17	17.9 %	43	15.3 %				
	Ulapul (Ullapool) 3c			10	13.0 %						
10	Ulapul (Ullapool) 3b			11	10.0 %	6	8.0 %				
	Ulapul (Ullapool) 3d			7	8.7 %						
11	Ulapul (Ullapool) 4a	20	11.3 %	5	3.3 %	9	6.3 %				
12	Ulapul (Ullapool) 4c					18	13.5 %				
13	Ulapul (Ullapool) 4b			8	9.6 %	4	5.8 %				
14	Ulapul (Ullapool) 4d			17	12.2 %	9	9.7 %				
15	Leac Mhailm (Leckmelm)	16	22.1 %	7	7.1 %	5	5.3 %				
16	An Leitir (Letters)	28	39.7 %	21	24.7 %	21	21.7 %				
17	Sgoraig (Scoraig)	17	15.7 %	12	9.8 %	11	8.9 %				
18	Bada Call (Badcaul)	33	39.5 %	20	17.0 %	13	9.6 %				

Table 21: Number and percentage of *Gàidhlig*-speakers for the census output areas in *Loch Bhraoin* (Lochbroom) according to data from 1981 to 2001

Information on data for individual census output areas may not be available for every census to prevent the disclosure of individuals. A more detailed list of locations for each output area is to be found in Annex D.



January, 2006 2nd Edition

<sup>&</sup>lt;sup>21</sup> Information only available since 2001.

<sup>&</sup>lt;sup>22</sup> Statistical base is the population aged 3 years and over for 1981 and 1991 and the total population in 2001.

	Number and percentage of Gàidhlig-speakers <sup>24</sup>									
Man Na	Taobh Siar Rois.	<del></del>			001		001			
Map No	Census output area <sup>25</sup>		981		991		001			
19	Earradal Shuas (South Erradale)	53	37.9 %	52	34.2 %	25	18.1 %			
20	Bad a`Chròtha (Badachro)	10	15.2 %	14	13.7 %	4	6.9 %			
21	An Aird (Aird)	38	23.5 %	14	12.4 %	11	10.9 %			
22	Uachdar Chàirn (Auchtercairn)					15	15.8 %			
23	An Srath (Strath)			11	11.8 %	12	11.4 %			
24	Baile Ghobhainn (Smithstown)	110	34.3 %	34	27.3 %	28	24.8 %			
25	An Lòn Mòr (Lonemore)			22	18.3 %	26	19.9 %			
26	Mìtheall (Mial)			21	15.0 %	16	12.0 %			
27	Mealbhaig (Melvaig)	72	48.6 %	26	36.8 %	17	27.9 %			
28	Earradal Shìos (North Erradale)			22	22.6 %	13	13.4 %			
29	Ceann Loch Iùbh (Kinlochewe)	30	23.4 %	20	13.1 %	22	14.2 %			
30	Poll Iùbh (Poolewe) a	52	27.6 %	22	21.6 %	13	10.2 %			
31	Poll Iùbh (Poolewe) b			8	8.1 %	12	8.1 %			
32	Inbhir Asdail (Inverasdale)	64	47.4 %	19	26.4 %	15	17.9 %			
33	An Uaghaidh (Cove)			36	34.7 %	14	15.9 %			
34	Allt Beithe (Aultbea)	106	42.0 %	58	39.9 %	26	15.7 %			
35	Meallan Theàrlaich (Mellon Charles)			25	23.1 %	28	25.0 %			
36	Druim a'Choirce (Drumchork)	47	31.1 %	18	27.7 %	24	20.9 %			
37	An Leathad (Laide)		<u> </u>	33	36.4 %	14	18.2 %			
38	Meallan Ùdraigil (Mellon Udrigle)	55	46.6 %	24	23.5 %	18	17.0 %			
39	Sannda (Sand)			20	38.5 %	11	14.1 %			

Table 22: Number and percentage of Gàidhlig-speakers for the census output areas in Geàrrloch (Gairloch) according to data from 1981 to 2001

	Geàrrloch: Gàidhlig-speaking in Age Groups (1971-2001)											
Age group	197	<b>'</b> 1	19	81	1991		2001					
0-2 <sup>26</sup>	n/a	n/a	n/a	n/a	n/a	n/a	2	3.0 %				
3-4	10	20.0 %	3	5.8 %	5	8.5 %	5	14.7 %				
5-24	80	18.4 %	82	17.2 %	60	10.4 %	63	12.7 %				
25-44	170	40.0 %	129	28.5 %	95	16.7 %	55	10.1 %				
45-64	260	56.5 %	195	45.8 %	169	31.0 %	96	14.3 %				
65 +	270	78.3 %	231	67.7 %	170	44.4 %	143	30.0 %				
							•					
Total (3 +)	780	45.5 %	638	36.5 %	499 23.5 %		362	16.3 %				
<b>Born in Scotland</b>	n/a	n/a	616	43.2 %	481	29.7 %	337	21.9 %				

Table 23: Number and percentage of Gàidhlig-speakers in different age groups in Geàrrloch (Gairloch) according to data from 1971 to 2001

<sup>&</sup>lt;sup>26</sup> Information only available since 2001.





<sup>&</sup>lt;sup>24</sup> Statistical base is the population aged 3 years and over for 1981 and 1991 and the total population in 2001.

<sup>&</sup>lt;sup>25</sup> Information on data for individual census output areas may not be available for every census to prevent the disclosure of individuals. A more detailed list of locations for each output area is to be found in Annex D.

		Knowledge of Gàidhlig in 2001								
Map No.	Output Area		Young age (0-24)		l ages	Difference (Language viability indicator)	Born in Scotland (Language community indicator)			
01	Aichillidh Bhuidhe (Achiltibuie)	1	2.9 %	21	15.3 %	- 12.4 %	22.1 %			
02	Alltan Dubh (Altandhu)	10	23.8 %	37	27.6 %	- 3.8 %	32.3 %			
03	A`Mhòr Choille (Morefield)	9	17.7 %	35	22.0 %	- 4.3 %	27.0 %			
04	Bruthaichean Ulapuil (Braes of Ullapool)	5	27.8 %	13	13.1 %	+ 14.7 %	20.0 %			
05	Ulapul 1a (Ullapool) 1a	4	40.0 %	11	15.9 %	+ 24.1 %	20.9 %			
06	Ulapul 1b (Ullapool) 1b	3	5.6 %	13	6.8 %	- 1.2 %	9.8 %			
07	Ulapul 2a (Ullapool) 2a	7	33.3 %	29	25.2 %	+ 8.1 %	28.6 %			
08	Ulapul 2b (Ullapool) 2b	6	15.0 %	28	20.1 %	- 5.1 %	22.6 %			
09	Ulapul 3a (Ullapool) 3a	11	16.4 %	57	20.3 %	- 3.9 %	25.2 %			
10	Ulapul 3b (Ullapool) 3b	1	4.4 %	10	13.3 %	- 8.9 %	17.2 %			
11	Ulapul 4a (Ullapool) 4a	9	13.9 %	17	11.9 %	+ 2.0 %	13.5 %			
12	Ulapul 4b (Ullapool) 4b	12	21.8 %	29	21.9 %	- 0.1 %	24.8 %			
13	Ulapul 4c (Ullapool) 4c	3	15.8 %	6	8.7 %	+ 7.1 %	11.8 %			
14	<i>Ulapul 4d</i> (Ullapool) 4d	5	21.7 %	16	17.2 %	+ 4.5 %	22.9 %			
15	Leac Mhailm (Leckmelm)	1	4.6 %	9	9.5 %	- 4.9 %	11.1 %			
16	Leitir (Letters)	12	38.7 %	31	32.0 %	+ 6.7 %	40.9 %			
17	Sgoraig (Scoraig)	5	11.1 %	18	14.5 %	- 3.4 %	19.0 %			
18	Bada Call (Badcaul)	1	3.1 %	26	19.1 %	- 16.0 %	31.6 %			

Table 24: Intergenerational viability and *Gàidhlig*-speakers born in Scotland in *Loch Bhraoin* (Lochbroom) according to census data of 2001



				Kno	wledge (	of <i>Gàidhlig</i> in 200	)1	
Map No.	Output Area	Young age (0-24)		All ages		Difference (Language viability indicator)	Born in Scotland (Language community indicator)	
19	Earradal Shuas (South Erradale)	7	20.6 %	46	33.3 %	- 12.7 %	41.4 %	
20	Bad a'Chròtha (Badachro)	-	-	8	13.8 %	- 13.8 %	20.6 %	
21	An Aird (Aird)	5	23.8 %	16	15.8 %	+ 8.0 %	32.5 %	
22	Uachdar Chàirn (Auchtercairn)	3	9.1 %	19	20.0 %	- 10.9 %	24.1 %	
23	An Srath (Strath)	3	8.8 %	16	15.2 %	- 6.4 %	18.5 %	
24	Baile Ghobhainn (Smithtown)	6	23.1 %	31	27.4 %	- 4.3 %	33.3 %	
25	An Lòn Mòr (Lonemore)	6	19.4 %	31	23.7 %	- 4.3 %	30.9 %	
26	Mìtheall (Mial)	5	11.9 %	24	18.1 %	- 6.2 %	21.7 %	
27	Mealbhaig (Melvaig)	4	30.8 %	20	32.8 %	- 2.0 %	48.6 %	
28	Earradal Shìos (North Erradale)	2	10.0 %	27	27.8 %	- 17.8 %	35.7 %	
29	Ceann Loch Iùbh (Kinlochewe)	7	14.6 %	27	17.4 %	- 2.8 %	21.6 %	
30	Poll Iùbh a (Poolewe) a	5	14.3 %	23	18.1 %	- 3.8 %	20.8 %	
31	Poll Iùbh b (Poolewe) b	4	9.5 %	20	13.4 %	- 3.9 %	19.8 %	
32	Inbhir Asdail (Inverasdale)	6	28.6 %	25	29.8 %	- 1.2 %	32.9 %	
33	An Uaghaidh (Cove)	5	18.5 %	20	22.7 %	- 4.2 %	24.6 %	
34	Allt Beithe (Aultbea)	5	9.8 %	39	23.5 %	- 13.7 %	30.3 %	
35	Meallan Thearlaich (Mellon Charles)	4	15.4 %	35	31.3 %	- 15.9 %	42.2 %	

Table 25: Intergenerational viability and Gàidhlig-speakers born in Scotland in Geàrrloch (Gairloch) according to census data of 2001 – Part A



		Knowledge of Gàidhlig in 2001					
Map No.	Output Area	Young age (0-24)		All ages		Difference (Language viability indicator)	Born in Scotland (Language community indicator)
36	Druim a'Choirce (Drumchork)	2	9.1 %	29	25.2 %	- 16.1 %	37.7 %
37	An Leathad (Laide)	2	14.3 %	22	28.6 %	- 14.3 %	40.0 %
38	Meallan Udraigil (Mellon Udrigle)	3	10.7 %	28	26.4 %	- 15.7 %	34.7 %
39	Sannda (Sand)	2	11.1 %	13	16.7 %	- 5.6 %	24.0 %

Table 26: Intergenerational viability and Gàidhlig-speakers born in Scotland in Geàrrloch (Gairloch) according to census data of 2001 – Part B



#### II. Literature and Data Sources

**Am Bratach** (**1992-2006**): *Monthly Community Newspaper for Northwest-Sutherland. Srath Nabhair* (Strathnaver), Sutherland, 1992-2006.

**An Comunn Gaidhealach** (1936): Report of the Special Committee on the Teaching of Gaelic in Schools and Colleges. An Comunn Gaidhealach, 1936.

Borgstrøm, Carl Hj. (1940): A Linguistic Survey of the Gaelic Dialects of Scotland. Vol. I. The Dialects of the Outer Hebrides. Norsk Tidsskrift for Sprogvidenskap. Norwegian Universities Press, Oslo, 1940.

Borgstrøm, Carl Hj. (1941): A Linguistic Survey of the Gaelic Dialects of Scotland. Vol. II. The Dialects of Skye and Ross-shire. Norsk Tidsskrift for Sprogvidenskap. Norwegian Universities Press, Oslo, 1941.

**Campbell, John L.** (1950): Gaelic in Scottish Education and Life, Past, Present, and Future. Second Edition, Revised and Extended. Saltire Society, Edinburgh, 1950.

Carmichael, Alexander (1899): Introduction. Carmina Gadelica, Vol. I, Edinburgh, 1899.

**Comhairle nan Sgoiltean Araich (1992-2005)**: Aithisg na Bliadhna – Annual Report (several volumes 1992/1993 to 2004/2005). Inbhirnis (Inverness), 1992-2005.

Comunn na Gàidhlig (1992): Plana Leasachaidh Deich Bliadhna airson na Gàidhlig ann an Iar Thuath Chataibh (A Ten Year Gaelic Development Plan for North & West Sutherland). Buidheann Obrach Gàidhlig Iar Thuath Chataibh (North West Sutherland Gaelic Working Group). Comunn na Gàidhlig, Ceann Loch Biorbhaidh (Kinlochbervie), 1992.

Comunn na Gàidhlig (1998-2002): Number of Pupils in Gaelic Medium Education in Scotland (Primary, Secondary and Nursery Classes) and Number of Pupils in Secondary Education Learning Gaelic (as Fluent Speakers or Learners) for School Years 1998-1999 to 2001/2002 Inclusively. Compiled by Gaelic Dept, University of Strathclyde, Jordanhill Campus. Inbhirnis (Inverness), 1998-2002.

**Crofters Commission** (1883): *Minutes of Evidence and Report of the Crofters' Commission*. 1883.

**Dè tha dol?** (1982-2006): Monthly Community Newspaper for Ardnamurchan and Moidart. Ath Tharracaill (Acharacle), Argyll, 1982-2006.

**Dixon, John H.** (1886): *Gairloch and Guide to Loch Maree*. Co-operative Printing Company Limited. Edinburgh, 1886, reprinted in 1974 by Gairloch Parish Branch, Ross and Cromarty Heritage Society.

**Dorian, Nancy C. (1978)**: East Sutherland Gaelic: The Dialect of the Brora, Golspie, and Embo Fishing Communities. Dublin Institute for Advanced Studies, Dublin, 1978.

**Dorian, Nancy C. (1981)**: Language Death: The Life Cycle of a Scottish Gaelic Dialect. University of Pennsylvania Press, Philadelphia, 1981.



**Dorian, Nancy C.** (1996): *Personal-pattern Variation in East Sutherland Gaelic*. In: Scottish Gaelic Studies, Vol. XVII, Special Volume: Feill-sgribhinn do Ruaraidh MacThomais (Festschrift for Professor D S Thompson), University of Aberdeen, 1996.

**Dunn, Catherine M. & A. G. Boyd Robertson (1989):** *Gaelic in Education*. In: Gillies, William (ed.): *Gaelic and Scotland – Alba agus a'Ghàidhlig*. Edinburgh University Press, Edinburgh, 1989.

**Duwe, Kurt (1977)**: *Die gälische Sprache im heutigen Schottland*. In: Europa Ethnica. Vol. 2/1977, Verlag Wilhelm Braumüller, Wien, 1977.

**Duwe, Kurt** (1978): *Sprache und Nationalbewegung im heutigen Wales*. In: Europa Ethnica. Vol. 1/1978, Verlag Wilhelm Braumüller, Wien, 1978.

**Duwe, Kurt (1987)**: Beschränkte Kulturautonomie – ihre Möglichkeiten und Grenzen – aufgezeigt an den Erfahrungen in Schottland und Wales. In: Kurt Duwe (ed.) Regionalismus in Europa. Band 4 aus der Reihe: Demokratie, Ökologie, Föderalismus. Verlag Peter Lang, Frankfurt am Main Bern New York Paris, 1987.

**Duwe, Kurt** (1987): Schottland: Die historische Entwicklung einer widersprüchlichen Nation. In: Kurt Duwe (ed.) Regionalismus in Europa. Band 4 aus der Reihe: Demokratie, Ökologie, Föderalismus. Verlag Peter Lang, Frankfurt am Main Bern New York Paris, 1987.

**Duwe, Kurt (1987)**: *Kulturelle Identität als Grundlage autonomistischer Strömungen*. In: Kurt Duwe (ed.) Regionalismus in Europa. Band 4 aus der Reihe: Demokratie, Ökologie, Föderalismus. Verlag Peter Lang, Frankfurt am Main Bern New York Paris, 1987.

**Duwe, Kurt (2003-2006)**: Gàidhlig (Scottish Gaelic) Local Studies. 27 volumes. Electronic publications: http://www.linguae-celticae.org/GLS\_english.htm. Hamburg, 2003-2006.

**Duwe, Kurt (2005-2006)**: 1891 Gàidhlig (Scottish Gaelic) Local Profiles. Individual fact-sheets. Electronic publications: http://www.linguae-celticae.org/GLP\_english.htm. Hamburg, 2005-2006.

Gaelic Society of Inverness (1888): Transactions of the Gaelic Society of Inverness, Vol. 15, 1888.

General Register Office, Edinburgh (1953-54): Census 1951. Report on the Fifteenth Census of Scotland. Vol. I. County Reports. Parts 7 (Argyll), 11 (Bute), 18 (Inverness), 26 (Perth & Kinross), 28 (Ross & Cromarty), 32 (Sutherland). Edinburgh, Her Majesty's Stationery Office (HMSO), 1953-1954.

General Register Office, Edinburgh (1954): Census 1951. Report on the Fifteenth Census of Scotland. Vol. III. General Volume. Population, Age, Sex and Conjugal Condition, Birthplace and Nationality, Gaelic-speaking Population and Housing (Houses, Households and Household Conveniences). Edinburgh, Her Majesty's Stationery Office (HMSO), 1954.

General Register Office, Edinburgh (1966): Census 1961 Scotland. Vol. VII. Gaelic, Edinburgh, Her Majesty's Stationery Office (HMSO), 1966.

General Register Office, Edinburgh (1966): Census 1961 Scotland. Gaelic, Supplementary Leaflet, Edinburgh, Her Majesty's Stationery Office (HMSO), 1966.



**General Register Office, Edinburgh** (1975): Census 1971 Gaelic Report. Her Majesty's Stationery Office, Edinburgh, 1975.

General Register Office, Edinburgh (1975): Census 1971 Unpublished Tables. No.800 (Enumerated Population by those Speaking, Reading and Writing Gaelic, by Age and Sex for all Counties except Argyll, Inverness, Perth, Ross & Cromarty and Sutherland) and No. 801 (Enumerated Population by those Speaking, Reading and Writing Gaelic, by Age and Sex for Remaining Local Authority Areas in Perth County and Remaining County Council Electoral Divisions in the Counties of Argyll, Inverness, and Ross & Cromarty). Her Majesty's Stationery Office, Edinburgh, 1975.

General Register Office, Edinburgh (1975): Index of Scottish Place Names from 1971 Census, with Location and Population (over 100 Persons) Scotland. Her Majesty's Stationery Office, Edinburgh, 1975.

General Register Office, Edinburgh (1976): Census 1971 Scotland. Report for Highland Region and Orkney, Shetland and Western Isles Islands Areas. Her Majesty's Stationery Office, Edinburgh, 1976.

General Register Office Scotland (1983): Census 1981 Gaelic Report. Edinburgh, Her Majesty's Stationery Office (HMSO), 1983.

General Register Office Scotland (1983): Census 1981 Small Areas Statistics Table 40 (Output Areas and Civil Parishes), Highland, Western Isles, Argyll & Bute, Dumbarton, Perth & Kinross, and selected areas in North Ayrshire, Moray, and Kincardine & Deeside. Edinburgh, GROS, 1983.

General Register Office Scotland (1994): 1991 Census – Cunntas-sluaigh 1991. Gaelic Language A'Ghàidhlig. Scotland Alba. Edinburgh, Her Majesty's Stationery Office (HMSO), 1994.

General Register Office Scotland (1994): 1991 Census – Cunntas-sluaigh 1991. Topic Monitor for Gaelic Language Scotland. Pàipear Comhairleachaidh Cuspaireil Gàidhlig Alba. Government Statistical Service, Edinburgh, 1994.

General Register Office Scotland (1994): Census 1991 Small Areas Statistics Table 67s (Output Areas, Civil Parishes, Electoral Wards). Highland, Western Isles, Argyll & Bute, Dumbarton, Perth & Kinross, and selected areas in North Ayrshire, Moray, and Kincardine & Deeside. Edinburgh, General Register Office Scotland, Edinburgh 1994.

General Register Office Scotland (1994): 1991 Census. Monitors for Wards (Electoral Divisions) and Civil Parishes in Western Isles Islands Area, Highland Region, Tayside Region, Central Region and Strathclyde Region. (Five separate volumes). Government Statistical Service, Edinburgh, 1994.

General Register Office Scotland (1995): 1991 Census. Monitor for Inhabited Islands. Scotland. Government Statistical Service, Edinburgh, 1995.

General Register Office Scotland (2003): Census 2001 Small Areas Statistics Table 206 (Output Areas, Civil Parishes, Inhabited Islands); Univariate Table 12 (Output Areas, Civil Parishes), Key Statistics Table 6 (Output Areas, Civil Parishes, Inhabited Islands), Standard Table 206 (Statistical Wards), Theme Table T27 (Council Areas). General Register Office Scotland, Edinburgh, 2003.



General Register Office Scotland (2003): Scottish Census Results OnLine (SCROL): Population Profiles (Information on Gaelic): Percentage of Total Population Speaking Gaelic – of Those Speaking Gaelic Percentage Born Outside Scotland. Information provided via <a href="http://www.scrol.gov.uk">http://www.scrol.gov.uk</a>, General Register Office for Scotland, Edinburgh, 2003.

General Register Office Scotland (2005): Scotland's Census 2001 Gaelic Report. General Register Office Scotland, Edinburgh, 2005.

**Gillies, William** (1993): *Scottish Gaelic*. In: The Celtic Languages. Ball, Martin J. & James Fife (eds.). Routledge, New York, 1993.

**Grant, N.** (1996): Gaelic and Education in Scotland – Developments and Perspectives. In: Scottish Gaelic Studies, Vol. XVII, Special Volume: Feill-sgribhinn do Ruaraidh MacThomais (Festschrift for Professor D S Thompson), University of Aberdeen, 1996.

**Highland Council** (**2006**): *School Statistics* 2000/2001 to 2005/2006: Pupils in Gaelic Medium Units. Information provided via <a href="http://www.highland.gov.uk">http://www.highland.gov.uk</a>. Inverness, 2006.

Holmer, Nils M. (1938): *Studies in Argyllshire Gaelic*. Skrifter Utgivna av K. Humanistika Vetenskaps-Samfundet i Uppsala. Uppsala, 1938.

Holmer, Nils M. (1957): The Gaelic of Arran. Dublin Institute for Advanced Studies, Dublin, 1957.

Holmer, Nils M. (1962): The Gaelic of Kintyre. Dublin Institute for Advanced Studies, Dublin, 1962.

**Hutchinson, Roger** (2005): *A Waxing Moon. The Modern Gaelic Revival.* Mainstream Publishing Company (Edinburgh) Ltd., Edinburgh, 2005.

**James, Clive** (1989): What Future for Scottish Gaelic Speaking Communities? Discussion Papers in Geolinguistics No. 14, Dept of Geography and Recreation Studies. Staffordshire Polytechnics, 1989.

James, Clive (1991): Tiriodh agus Colla. A Social and Economic Geolinguistic Study. Caeathro, Caernarfon, Cymru (Wales), 1991.

**Johnstone**, **Richard** (1994): *The Impact of Current Developments to Support the Gaelic language – Review of Research*. CILT in collaboration with Scottish CILT, Stirling, 1994.

Johnstone, Richard, Wynne Harlen, Morag MacNeil, Bob Stradling & Graham Thorpe (1999): *The Attainment of Pupils Receiving Gaelic-medium Primary Education in Scotland.* Scottish CILT on behalf of the Scottish Executive Education Department, Stirling, 1999.

Kennedy, Michael (2002): Gaelic Nova Scotia. An Economic, Cultural, and Social Impact Study. Nova Scotia Museum. Curatorial Report No. 97. Halifax, Nova Scotia, Canada, 2002.

Magneye, Branda C. (1052): Tawiday Highlands. The Basicael Backs. Bakert Hela Ltd. London.

Macrow, Brenda G. (1953): Torridon Highlands. The Regional Books. Robert Hale Ltd., London, 1953.



**MacDonald, Kenneth D. (1968):** *The Gaelic Language, its Study and Development.* In: Thomson, Derrick S. and Ian Grimble (eds.): *The Future of the Highlands.* Routledge & Kegan Paul, London, 1968.

**MacDonald, Sharon (1997)**: Reimagining Culture. Histories, Identities and the Gaelic Renaissance. Berg, Oxford New York, 1997.

MacKenzie, Hector L. (1978): *Gaelic in Kintyre*. Kintyre Magazine, Kintyre Antiquarian and Natural History Society, No. 31, Campbeltown, 1978.

MacKinnon, Kenneth K. (1974): The Lion's Tongue. Club Leabhar, Inbhirnis (Inverness), 1974.

**MacKinnon, Kenneth** (1977): Language, Education & Social Processes in a Gaelic Community. Routledge & Kegan Paul, London, Henley & Boston, 1977.

**MacKinnon, Kenneth (1978)**: Gaelic in Scotland 1971: Some Sociological and Demographic Considerations of the Census Report for Gaelic. Hatfield Polytechnics, 1978.

**MacKinnon, Kenneth** (1984): 1981 Census. Gaelic in the Highland Region. An Comann Gaidhealach, 1984.

**MacKinnon, Kenneth** (1988): *Gaelic Language-maintenance and Viability in the Isle of Skye.* Hatfield Polytechnic, Hartford, 1988.

MacKinnon, Kenneth (1990): Language-maintenance and Viability in Gaelic-speaking Communities: Skye and the Western Isles in the 1981 Census. In: Scottish Gaelic Studies Vol. XVI, University of Aberdeen, 1990.

MacKinnon, Kenneth (1991): Gaelic: A Past & Future Prospect. Saltire Society. Edinburgh, 1991.

**MacKinnon, Kenneth** (1991): *The Gaelic Speech Community*. In: Alladina, Safder and Viv Edwards (eds.): Multilingualism in the British Isles: The Older Mother Tongues of Europe. Longman Linguistics Library, Longman. London and New York, 1991.

**MacKinnon, Kenneth (1993)**: Scottish Gaelic Today: Social History and Contemporary Status. In: The Celtic Languages. Ball, Martin J. & James Fife (eds.). Routledge, New York, 1993.

MacKinnon, Kenneth (1996): Social Class and Gaelic Language Abilities in the 1981 Census. In: Scottish Gaelic Studies, Vol. XVII, Special Volume: Feill-sgribhinn do Ruaraidh MacThomais (Fest-schrift for Professor D S Thompson), University of Aberdeen, 1996.

**MacLeod, Donald J.** (1976): Gaelic in Public Life – A`Ghàidhlig am Beatha Fhollaiseach an t-Sluaigh. In: Thomson, Derrick S. (ed.): Gàidhlig ann an Albainn. Gaelic in Scotland. Gairm, Glaschu (Glasgow), 1976.

**MacLeod, Donald J. (2003):** *An Historical Overview*. In: Nicolson, Margaret and Matthew MacIver (eds.): Gaelic Medium Education. No. 10 of the Series on Policy and Practice in Education. Dunedin Academic Press, Edinburgh, 2003.



**MacLeod, Finlay** (1976): *Na Bun-sgoiltean - The Primary Schools*. In: Thomson, Derrick S. (ed.): *Gàidhlig ann an Albainn. Gaelic in Scotland*. Gairm, Glaschu (Glasgow), 1976.

**MacLeod, Murdo** (1976): A'Ghàidhlig anns na h-Àrd-sgoiltean — Gaelic in Secondary Schools. In: Thomson, Derrick S. (ed.): Gàidhlig ann an Albainn. Gaelic in Scotland. Gairm, Glaschu (Glasgow), 1976.

McLeod, Wilson (2001): Gaelic in the New Scotland: Politics, Rhetoric and Public Discourse. JEMIE Journal on Ethnopolitics and Minority Issues in Europe, Issue 02/2001. European Centre for Minority Issues (ECMI), Flensburg, Germany, 2001.

McLeod, Wilson (2003): Gaelic Medium Education in the International Context. In: Nicolson, Margaret and Matthew MacIver (eds.): Gaelic Medium Education. No. 10 of the Series on Policy and Practice in Education. Dunedin Academic Press, Edinburgh, 2003.

Mercer, John (1974): Hebridean Islands. Colonsay, Gigha, Jura. Blackie & Son Ltd. Glasgow and London, 1974.

Mitchell, Ian (1994): How the North's Linguistic Frontier was Re-drawn. West Highland Free Press, 1994.

Murray, John and Catherine Morrison (1984): Bilingual Primary Education in the Western Isles, Scotland. Report of the Bilingual Education Project 1975-81. Acair, Stornoway, 1984.

**Murray, John (1989):** *Gaelic Education and the Gaelic Community.* In: Gillies, William (ed.): *Gaelic and Scotland – Alba agus a'Ghàidhlig.* Edinburgh University Press, Edinburgh, 1989.

**Newton, Michael (1999):** *Bho Chluaidh gu Calasraid* (From the Clyde to Callander). Acair, Steòrnabhagh (Stornoway), 1999.

**Nicolson, Margaret & Matthew MacIver (2003):** *Contexts and Futures.* In: Nicolson, Margaret and Matthew MacIver (eds.): Gaelic Medium Education. No. 10 of the Series on Policy and Practice in Education. Dunedin Academic Press, Edinburgh, 2003.

**Nisbet, John (1963):** *Bilingualism and the School.* In: Scottish Gaelic Studies Vol. X, Pt. 5, University of Aberdeen, 1963.

**Nisbet, Jean (2003):** *Managing Provision: The School Perspective.* In: Nicolson, Margaret and Matthew MacIver (eds.): Gaelic Medium Education. No. 10 of the Series on Policy and Practice in Education. Dunedin Academic Press, Edinburgh, 2003.

**Oban Times** (1992-2006): *Weekly Community Newspaper* (covering the western Highlands and Islands of Scotland). Oban, Argyll, 1992-2006.

Roberton, Tim (2004): Moidart. Comann Eachdraidh Mùideart (Moidart Local History Group), 2004.



**Robertson, Boyd (2001):** Regional Languages in Europe – Gaelic in Scotland. In: Multilingualism Matters 118. The Other Languages of Europe. Demographic, Sociolinguistic and Educational Perspectives. Extra, Guus & Durk Gorter (eds.), Multilingual Matters Ltd., 2001.

**Scotland, Census Office** (**1883**): *Ninth Decennial Census of the Population of Scotland, 1881. Vol. I. - Report.* Her Majesty's Stationery Office (HMSO), Edinburgh 1883.

**Scotland, Census Office** (1883): Ninth Decennial Census of the Population of Scotland, 1881. Vol. I. - Table I. Scotland in Civil Counties and Parishes showing the Number of Families, Houses, Population, Persons Speaking Gaelic, and Rooms with Windows, in 1881 and Corresponding Particulars in 1871. Her Majesty's Stationery Office (HMSO), Edinburgh 1883.

**Scotland, Census Office** (1883): Ninth Decennial Census of the Population of Scotland, 1881. Vol. I. - Table II. Scotland in Civil Counties with their Ecclesiastic Sub-divisions, showing the Number of Families, Houses, Population, Persons Speaking Gaelic, and Rooms with Windows, in 1881. Her Majesty's Stationery Office (HMSO), Edinburgh 1883.

**Scotland, Census Office** (1883): Ninth Decennial Census of the Population of Scotland, 1881. Vol. I. - Table III. Scotland in Civil Counties, with their Town, Village, and Rural Groups, showing the Number of Families, Houses, Population, Persons Speaking Gaelic, and Rooms with Windows, in 1881 and Corresponding Population in 1871. Her Majesty's Stationery Office (HMSO), Edinburgh 1883.

**Scotland, Census Office** (1883): Ninth Decennial Census of the Population of Scotland, 1881. Vol. I. - Table IV. The Inhabited Islands of Scotland, showing the Number of Families, Houses, Population, Persons Speaking Gaelic, and Rooms with Windows in 1881, with the Corresponding Number of Persons in 1871. Her Majesty's Stationery Office (HMSO), Edinburgh 1883.

**Scotland, Census Office** (1883): Ninth Decennial Census of the Population of Scotland, 1881. Vol. I. - Table V. Parliamentary, Royal, and Police Burghs in Scotland showing the Number of Families, Houses, Population, Persons Speaking Gaelic, and Rooms with Windows; also the Parliamentary Districts of Burghs and Counties, with the Number of Electors on the Roll, and Members returned to Parliament in 188.. Her Majesty's Stationery Office (HMSO), Edinburgh 1883.

**Scotland, Census Office** (1883): *Ninth Decennial Census of the Population of Scotland, 1881. Vol. I. - Table VIII. Scotland in Registration Counties and Registration Districts, showing the Number of Families, Houses, Population, Persons Speaking Gaelic, and Rooms with Windows in 1881, and Corresponding Particulars in 1871.* Her Majesty's Stationery Office (HMSO), Edinburgh 1883.

**Scotland, Census Office** (1883): Ninth Decennial Census of the Population of Scotland, 1881. Vol. I. - Table IX. Scotland in School Board Counties Districts, showing the Number of Families, Houses, Population, Persons Speaking Gaelic, and Rooms with Windows in 1881. Her Majesty's Stationery Office (HMSO), Edinburgh 1883.

**Scotland, Census Office** (**1892**): Tenth Decennial Census of the Population of Scotland, 1891. Vol. II – Part I. Ages of the Population, Ages of the Children and Scholars, Civil or Conjugal Condition, Birthplaces. Her Majesty's Stationery Office (HMSO), Edinburgh 1892.

**Scotland, Census Office** (1893): Tenth Decennial Census of the Population of Scotland, 1891. Vol. I. – Table I. Scotland in Civil Counties and Parishes Showing the Number of Families, Houses, Population,



Persons Speaking Gaelic, and Rooms with Windows in 1891, and Corresponding Particulars in 1881. Her Majesty's Stationery Office (HMSO), Edinburgh 1893.

**Scotland, Census Office** (1893): Tenth Decennial Census of the Population of Scotland, 1891. Vol. I. – Table II. Scotland in Civil Counties with their Ecclesiastical Sub-divisions, Showing the Number of Families, Houses, Population, Persons Speaking Gaelic, and Rooms with Windows in 1891. Her Majesty's Stationery Office (HMSO), Edinburgh 1893.

**Scotland, Census Office** (**1893**): Tenth Decennial Census of the Population of Scotland, 1891. Vol. I. – Part III. Scotland in Civil Counties with their Town, Village, and Rural Groups, Showing the Number of Families, Houses, Population, Persons Speaking Gaelic, and Rooms with Windows in 1891. Her Majesty's Stationery Office (HMSO), Edinburgh 1893.

**Scotland, Census Office** (**1893**): Tenth Decennial Census of the Population of Scotland, 1891. Vol. I. – Table IV. The Inhabited Islands of Scotland Showing the Number of Families, Houses, Population, Persons Speaking Gaelic, and Rooms with Windows in 1891, with the Corresponding Number of Persons in 1881. Her Majesty's Stationery Office (HMSO), Edinburgh 1893.

**Scotland, Census Office** (**1893**): Tenth Decennial Census of the Population of Scotland, 1891. Vol. I. – Part V. Parliamentary, Royal, and Police Burghs in Scotland Showing the Number of Families, Houses, Population, Persons Speaking Gaelic, and Rooms with Windows in 1891. Her Majesty's Stationery Office (HMSO), Edinburgh 1893.

**Scotland, Census Office** (**1893**): Tenth Decennial Census of the Population of Scotland, 1891. Vol. I. – Table VIII. Scotland in Registration Counties and Registration Districts Showing the Number of Families, Houses, Population, Persons Speaking Gaelic, and Rooms with Windows in 1891 and Corresponding Particulars in 1881. Her Majesty's Stationery Office (HMSO), Edinburgh 1893.

**Scotland, Census Office** (1893): Tenth Decennial Census of the Population of Scotland, 1891. Vol. I. – Table IX. Scotland in School Board Counties and Districts Showing the Number of Families, Houses, Population, Persons Speaking Gaelic, and Rooms with Windows in 1891. Her Majesty's Stationery Office (HMSO), Edinburgh 1893.

**Scotland, Census Office** (1902): Eleventh Decennial Census of the Population of Scotland, 1901. Vol. I. – Table I. Scotland in Civil Counties and Parishes Showing the Number of Families, Houses, Population, Persons Speaking Gaelic, and Rooms with Windows in 1901, and Corresponding Particulars in 1891. His Majesty's Stationery Office (HMSO), Edinburgh 1902.

**Scotland, Census Office** (1902): Eleventh Decennial Census of the Population of Scotland, 1901. Vol. I. – Table II. Scotland in Registration Counties and Registration Districts Showing the Number of Families, Houses, Population, Persons Speaking Gaelic, and Rooms with Windows in 1901, and Corresponding Particulars in 1891. His Majesty's Stationery Office (HMSO), Edinburgh 1902.

Scotland, Census Office (1902): Eleventh Decennial Census of the Population of Scotland, 1901. Vol. I. – Table III. Scotland in School Board Counties and Districts, Showing the Number of Families, Houses, Population, Persons Speaking Gaelic, and Rooms with Windows in 1901, with the Explanation of the Difference between the Civil and School Board Counties. His Majesty's Stationery Office (HMSO), Edinburgh 1902.



**Scotland, Census Office** (1902): Eleventh Decennial Census of the Population of Scotland, 1901. Vol. I. – Table IV. Scotland in Civil Counties with their Ecclesiastical Sub-divisions, Showing the Number of Families, Houses, Population, Persons Speaking Gaelic, and Rooms with Windows in 1901. His Majesty's Stationery Office (HMSO), Edinburgh 1902.

**Scotland, Census Office** (1902): Eleventh Decennial Census of the Population of Scotland, 1901. Vol. I. – Table VII. The Municipal and Police Burghs of Scotland Showing the Number of Families, Houses, Population, Persons Speaking Gaelic, and Rooms with Windows in 1901, with the Corresponding Number of Persons in 1891. His Majesty's Stationery Office (HMSO), Edinburgh 1902.

**Scotland, Census Office** (1902): Eleventh Decennial Census of the Population of Scotland, 1901. Vol. I. – Table VIII. Municipal Wards of Burghs so Subdivided (Arranged Alphabetically), Showing the Number of Families, Houses, Population, Persons Speaking Gaelic, and Rooms with Windows in 1901. His Majesty's Stationery Office (HMSO), Edinburgh 1902.

**Scotland, Census Office** (1902): Eleventh Decennial Census of the Population of Scotland, 1901. Vol. I. – Table IX. County Districts of Scotland with their Electoral Divisions, Showing the Number of Families, Houses, Population, Persons Speaking Gaelic, and Rooms with Windows in 1901. His Majesty's Stationery Office (HMSO), Edinburgh 1902.

**Scotland, Census Office** (1902): Eleventh Decennial Census of the Population of Scotland, 1901. Vol. I. – Table X. Health Board Areas, Counties, Districts and Burghs of Scotland Showing the Number of Families, Houses, Population, Persons Speaking Gaelic, and Rooms with Windows in 1901. His Majesty's Stationery Office (HMSO), Edinburgh 1902.

**Scotland, Census Office** (1902): Eleventh Decennial Census of the Population of Scotland, 1901. Vol. I. – Table XI. Scotland in Civil Counties with their Town, Village, and Rural Groups, Showing the Number of Families, Houses, Population, Persons Speaking Gaelic, and Rooms with Windows in 1901. His Majesty's Stationery Office (HMSO), Edinburgh 1902.

**Scotland, Census Office** (1902): Eleventh Decennial Census of the Population of Scotland, 1901. Vol. I. – Table XII. The Inhabited Islands of Scotland Showing the Number of Families, Houses, Population, Persons Speaking Gaelic, and Rooms with Windows in 1901, with the Corresponding Number of Persons in 1891. His Majesty's Stationery Office (HMSO), Edinburgh 1902.

**Scotland, Census Office** (1912): Census of Scotland, 1911. Report on the Twelfth Decennial Census of Scotland. Vol. I. County Reports. Parts 5 (Aberdeen), 6 (Argyll), 8 (Banff), 10 (Bute), 11 (Caithness), 13 (Dumbarton), 16 (Elgin), 20 (Inverness), 26 (Nairn), 29 (Perth), 31 (Ross & Cromarty), 35 (Stirling) and 36 (Sutherland). His Majesty's Stationery Office (HMSO), Edinburgh 1912.

Scotland, Census Office (1912): Census of Scotland, 1911. Report on the Twelfth Decennial Census of Scotland. Vol. II. Populations, Ages and Conjugal Conditions, Birthplaces, Gaelic-speaking and Housing. His Majesty's Stationery Office (HMSO), Edinburgh 1912.

**Scotland, Census Office (1921)**: Census of Scotland, 1921. Preliminary Report on the Thirteenth Decennial Census of Scotland. His Majesty's Stationery Office (HMSO), Edinburgh 1921.



Scotland, Census Office (1922): Census of Scotland, 1921. Report on the Thirteenth Decennial Census of Scotland. Vol. I. County Reports. Parts 6 (Argyll), 10 (Bute), 18 (Inverness), 28 (Perth), 30 (Ross & Cromarty), 35 (Sutherland). His Majesty's Stationery Office (HMSO), Edinburgh 1922.

**Scotland, Census Office (1923)**: Census of Scotland, 1921. Report on the Thirteenth Decennial Census of Scotland. Vol. II. Populations, Ages and Conjugal Conditions, Birthplaces, Gaelic-speaking and Housing. His Majesty's Stationery Office (HMSO), Edinburgh 1923.

**Scotland, Census Office (1932)**: Census of Scotland, 1931. Report on the Fourteenth Decennial Census of Scotland. Vol. I. County Reports. Parts 7 (Argyll), 11 (Bute), 12 (Caithness), 14 (Dumbarton), 23 (Moray, Nairn), 18 (Inverness), 26 (Perth, Kinross), 28 (Ross & Cromarty) and 32 (Sutherland). His Majesty's Stationery Office (HMSO), Edinburgh 1932.

**Scotland, Census Office** (1933): Census of Scotland, 1931. Report on the Fourteenth Decennial Census of Scotland. Vol. II. Populations, Ages and Conjugal Conditions, Birthplaces, Gaelic-speaking and Housing. His Majesty's Stationery Office (HMSO), Edinburgh 1933.

**Scottish Council for Research in Education (1961)**: *Gaelic-speaking Children in Highland Schools*. University of London Press Ltd., London, 1961.

**Scottish Office Education Department (1976)**: Educational Research 1976: A Register of Current Educational Research Projects. Her Majesty's Stationery Office (HMSO), Edinburgh, 1976.

**Scottish Office Education Department (1994)**: *Provision for Gaelic Education in Scotland.* A Report by HM Inspectors of Schools, Edinburgh, 1994.

Smith, John A. (1968): The Position of Gaelic and Gaelic Culture in Scottish Education. In: Thomson, Derrick S. and Ian Grimble (eds.): The Future of the Highlands. Routledge & Kegan Paul, London, 1968.

Stephens, Meic (1976): Linguistic Minorities in Western Europe. Gwasg Gomer, Llandysul, 1976.

**Stornoway Gazette** (1992-2005): *Guth nan Eilean. Weekly Community Newspaper* (covering the Outer Hebrides). Stornoway, Isle of Lewis, 1992-2005.

The New Statistical Account of Scotland (1831-1845). 15 Volumes, Edinburgh, 1831-1845. Electronic version: <a href="http://edina.ac.uk/stat-acc-scot/">http://edina.ac.uk/stat-acc-scot/</a>

The Old Statistical Account of Scotland (1791-1799). 21 Volumes, Edinburgh, 1791-1799. Electronic version: <a href="http://edina.ac.uk/stat-acc-scot/">http://edina.ac.uk/stat-acc-scot/</a>

**Thomson, Derrick S.** (1976): Gaelic in Scotland: the Background – Gàidhlig an Albainn: Beagan Eachdraidh. In: Tomson, Derrick S. (ed.): Gàidhlig ann an Albainn. Gaelic in Scotland. Gairm, Glaschu (Glasgow), 1976.

**Thomson, Derrick S. (ed.) (1983)**: *The Companion Guide to Gaelic Scotland.* Blackwell, Oxford, 1983.



University of Strathclyde (1992-2005): Pupil numbers in Gaelic-medium education and as Gaelic learners in secondary schools (in numerous reports by Scottish Office, Scottish Executive, Highland Council, Comunn na Gàidhlig). Gaelic Dept, University of Strathclyde, Jordanhill Campus, 1992-2005.

Warrack, A. (1911): A Scots Dialect Dictionary. Chambers, 1991.

**Watson, W. J.** (1904): *Place Names of Ross and Cromarty*. Inverness, 1904 (published by Ross and Cromarty Heritage Society in 1974).

Watson, W. J. (1914): Bardachd Ghàidhlig – Gaelic Poetry 1550-1900. An Comunn Gaidhealach. Inverness, 1914.

**West Highland Free Press (1982-2005)**: *Weekly community newspaper* (covering Western Isles, Skye, West Lochaber and Wester Ross). *An t-Ath Leathan* (Broadford), Isle of Skye, 1982-2005.

Withers, Charles W. J. (1984): Gaelic in Scotland 1698 – 1981. The Geographical History of a Language. John Donald Publishers Ltd., Edinburgh, 1984.

**Withers, Charles W. J. (1989):** *On the Geography and Social History of Gaelic.* In: Gillies, William (ed.): *Gaelic and Scotland – Alba agus a'Ghàidhlig.* Edinburgh University Press, Edinburgh, 1989.

Withers, Charles W. J. (1990): Gaelic-speaking in Urban Lowland Scotland: The Evidence of the 1891 Census. In: Scottish Gaelic Studies Vol. XVI, University of Aberdeen, 1990.



#### III. Some Valuable Comments about Census Information

The interpretation of census figures (derived statistics in particular) is not as straightforward as the pure numbers might suggest. The author has taken great pains to compare like with like and the calculated tables with greatest geographical detail and age group information as possible. But the differences of census questions, enumeration districts and information details between years are quite substantial. It is therefore very important to notice the following facts:

- 1. Questions on *Gàidhlig* have been raised in census enumerations in Scotland since 1881. In this first instance, however, it was asked whether the person "<u>speaks Gaelic habitually</u>" and the information was provided by the enumerator. From 1891 onwards this wording was changed into "<u>speaks Gaelic</u>" and the information was given by the head of the household. Accordingly direct comparison of the results of 1881 and later years is not possible.
- 2. Until 1971 it was asked whether the person "speaks Gaelic and English" or "speaks Gaelic but not English" (Gaelic only). Due to the simple necessity to survive in an English dominated society and the considerable impact of the school system in fact all Gàidhlig-speaking people were forced to become bilingual - with the notable exceptions of pre-school children and very old people. These "Gaelic only" persons did neither, however, present those who had Gàidhlig as their natural and preferred language nor were they the only mother tongue speakers. This was already highlighted after the census 1911 by comments given by the then registrar general and the superintendent of statistics in the county report on Inverness (Census Office, Scotland, 1912): "When discussing the statistics of the Gaelic-speakers of Argyll we expressed an opinion that the reduction in the number of persons speaking Gaelic but unable to speak English should not be taken as a proof that the use of the language was being discontinued, and after making a similar study of statistics of the Gaelicspeakers of the islands of Inverness, we are in a position to repeat that opinion. One fact alone seems to justify such an expression, and that is that fully three-fourths of the children of less than school age, more than three but less than five, speak Gaelic exclusively. Such a condition seems possible only when Gaelic is the language habitually spoken in the homes, and this seems conclusive evidence of its wide and habitual use." Due to the ever increasing presence of English in the Gàidhlig community (mixed language marriages, in-migration of English only speakers, radio and television) more and more children under the age of 5 became bilingual and the census question proved to be irrelevant after the 2<sup>nd</sup> World War. Because of the very small numbers involved and the ambiguety of the question no census enumeration took place after 1971 on persons who spoke Gàidhlig but no English.
- 3. No data are available on persons speaking *Gàidhlig* outside Scotland in the rest of the United Kingdom. Census returns are, however, recorded in Canada where the *Gàidhlig* language survived as a community language in a few locations of the province of *Alba Nuadh* (Nova Scotia) well into the 1940s.
- 4. During Word War II no census was taken. Therefore no figures are available for 1941.
- 5. In 1971 the wording was changed from "speaks Gaelic" into "is able to speak Gaelic". This resulted in areas with low density of speakers in a substantial increase of *Gàidhlig*-speakers counted compared with 1961. These were essentially those who could speak *Gàidhlig* but did not have the opportunity to use it. In strongly *Gàidhlig*-speaking areas those who were able to speak *Gàidhlig* were also using the language. So in the islands and on the western seabord the figures should have remained comparable with previous censuses.
- 6. In 1981 the population basis was changed from <u>persons present on census night</u> to <u>usually resident persons</u>. In the light of increased mobility of the population this change was inevitable.



- 7. From 1971 onwards additional questions were asked on the ability of people to read *Gàidhlig* or to write *Gàidhlig*.
- 8. In 2001 another question was introduced on the ability of a person to understand spoken *Gàidhlig*. This may have had an influence on some people with only a small command of the language to record themselves as being able to understand rather than able to speak the language. Without this choice some of them might have enlisted themselves or their children as *Gàidhlig*-speaking in order to be counted at all. This may explain the small decrease of speakers in the age group of 3 to 4 despite the strong efforts by the *cròileagan* movement in the preceding decade.
- 9. Additionally in 2001 for the first time all children under the age of 3 were recorded with their knowledge of *Gàidhlig*. In previous enumerations these children were not counted or (in 1891 and 1901) only a few children were enumerated in this age group. In many census publications percentages were calculated by using the enumerated *Gàidhlig-speaking* population (aged 3 years and over) on the basis of the total population. This led to slightly lower percentages than actually existed.
- 10. Census counts are not strictly exact. Apart from inevitable small enumeration errors the census authorities have introduced measures to keep returns anonymous. For example in 1971 figures in tables were rounded to the nearest 0 or 5. This fact represented a major obstacle in using small area statistics for further evaluation because of the small numbers involved. Comparable measures were taken in later censuses but with smaller overall "uncertainties" of +/- 1 in general.
- 11. All census material used and reproduced in this study is Crown Copyright. The use of this material in this study has been allowed under the licence no. C02W0003665.
- 12. Further information may be obtained by contacting the General Register Office for Scotland at <a href="http://www.gro-scotland.gov.uk">http://www.gro-scotland.gov.uk</a>.



## IV. List of Census Output Areas with Numbers and Placenames

The following list provides detailed information on all postcode names included in individual census output areas and shows the abbreviations/numbers defining output areas in census statistics between 1961 and 2001.

Census Output Areas in					
Loch a'Bhraoin – Part A					
Map No.	Census output area	1961 1971	Area Co 1981 1991	2001	
01	Aichillidh Bhuidhe (Achiltibuie), Bad an Sgàlaidh (Baden-	CG	25AW10	60QT000269	
	scallie), Am Poll Glas (Polglass), Bad an Tairbeirt (Baden-		25AW09		
	tarbat), Achadh nan Càrnan (Achnacarnan), Na h-Eileanan		25AW11		
	Samhraidh (Summer Isles)		25AW12		
02	Alltan Dubh (Altandhu), Am Poll Bàn (Polbain), An Rif (Reiff), Dòrnaidh (Dornie), Bad an Tairbeirt (Badantarbat)	CG	25AW13	60QT001341	
03	A'Mhòr Choille (Morefield), Srath Canaird (Strathcanaird),	CG	25AW08	60QT000268	
	Achadh na h-Aird (Achnahaird), Loidse Langail (Langwell		25AW14		
	Lodge), Blaoghasairigh (Blughasary), An Rubha (Rhue),		25AX01		
	Inbhir Pollaidh (Inverpolly), Aird na Mara (Ardmair), Linne				
	Raineach (Linneraneach)				
04	Bruthaichean Ulapuil (Braes of Ullapool), Gleann Achaill	UD	25AW06	60QT000267	
	(Glen Achall)		25AW07		
05	Ulapul (Ullapool)	UD	25AW01A	60QT001098	
06	Ulapul (Ullapool)	UD	25AW01B	60QT001099	
07	Ulapul (Ullapool)	UD	25AW02A	60QT001100	
08	Ulapul (Ullapool)	UD	25AW02B	60QT001101	
09	Ulapul (Ullapool)	UD	25AW03B	60QT001722	
10	Ulapul (Ullapool)	UD	25AW03D	60QT001102	
11	Ulapul (Ullapool)	UD	25AW04A	60QT001293	
12	Ulapul (Ullapool)	UD	25AW04A	60QT001294	
13	Ulapul (Ullapool)	UD	25AW04B	60QT001103	
14	Ulapul (Ullapool)	UD	25AW04C	60QT001104	

Table A-1: List of locations within individual census output areas and official numbers for different census dates for *Loch a'Bhraoin* – 1961-2001 – Part A



Census Output Areas in					
Loch a'Bhraoin – Part B					
	Area Codes				
Map	Census output area	1961	1981	2001	
No.		1971	1991		
15	Leac Mhailm (Leckmelm), Tìr Alainn, Am Bràigh Mòr	UD	25AT04	60QT001340	
	(Braemore), A'Ghlaic Odhar (Glackow), Inbhir Lathail (In-				
	verlael), An Leitir Iùbh (Letterewe), An Coire Shalach (Cor-				
	rieshalloch), Àird Cheatharnaich (Ardcharnich), An Ruigh				
	Dhorcha (Rhidorroch)				
16	An Leitir (Letters), Allt na h-Airbhe (Altnaharrie), Blàr na	UD	25AT05	60QT000264	
	Leitheach (Blarnaleavoch), Aird na Dreaghainn (Ardin-				
	drean), Achadh an Dreaghainn (Auchindrean), Achadh				
	Lùinneachain (Achlunachan), Inbhir Bhraoin (Inverbroom),				
	An Ruigh Ruadh (Rhiroy), An Lagaidh (Loggie)				
17	Càrnach, Sgoraig (Scoraig), Ach' Dà Dhòmhnaill (Dundon-	UD	25AT06	60QT000265	
	nell), Eilean Darach, Am Bad Railleach (Badrallach)				
18	Bada Call (Badcaul), Camas nan Gall (Camusnagaul), Am	UD	25AT07	60QT000266	
	Bad Luachrach (Badluachrach), Àird Easaidh (Ardessie),				
	Doire nam Muc (Dornamuck), Am Bad Bèithe (Badbea)				

Table A-2: List of locations within individual census output areas and official numbers for different census dates for *Loch a'Bhraoin* – 1961-2001 – Part B

Census Output Areas in <i>Geàrrloch –</i> Part A				
Area Codes				odes
Map	Census output area	1961	1981	2001
No.		1971	1991	
19	Earradal Shuas (South Erradale), Portaigil (Port Hender-	GA	25AR01	60QT000245
	son), Na h-Obanan (Opinan), An Àird (Aird), An Rubha			
	Dearg (Redpoint), Bad an Inneail (Badantionail)			
20	Bad a'Chròtha (Badachro), Sìldeag (Shieldaig), Leac nan	GA	25AR02	60QT001337
	Saighead (Leacnasaide), A'Chathair Bheag (Kerrysdale),		25AR03	
	Eilean Thòiriosdal (Eilean Horrisdale)		25AR04	
21	An Àird Gheàrrloch (An Ard), Baile Theàrlaich (Charles-	GA	25AR05A	60QT001503
	town), Am Baile Mòr (Flowerdale)			
22	Uachdar Chàirn (Auchtercairn)	GA	25AR05A	60QT001504
23	An Srath (Strath), Uachdar Chàirn (Auchtercairn)	GA	25AR05B	60QT000246
	,			
24	Baile Ghobhainn (Smithstown), An Srath (Strath)	GA	25AR06A	60QT000247

Table A-3: List of locations within individual census output areas and official numbers for different census dates for *Geàrrloch* – 1961-2001 – Part A



Census Output Areas in  Geàrrloch- Part B				
			Area C	odes
Map No.	Census output area	1961 1971	1981 1991	2001
25	An Lòn Mòr (Lonemore), Baile Ghobhainn (Smithstown)	GA	25AR06B	60QT000248
26	Mìtheall (Mial), An Srath (Strath)	GA	25AR06C	60QT000249
27	Mealbhaig (Melvaig), Allt Ghrìsean (Aultgrishan), Rubha Rèidh, Alltan Phàdraig (Peterburn)	GA	25AR07A	60QT000250
28	Earradal Shìos (North Erradale), Sannda Mhòr (Big Sand), Sannda Bheag (Little Sand), Carn Dearg	GA	25AR07B	60QT000251
29	Ceann Loch Iùbh (Kinlochewe), Achadh na Sìne (Achnasheen), Leathad Ghobhainn (Ledgowan), Ath nan Ceann (Anancaun), Cromasaig, Loch a'Chroisg (Lochrosque), Bad a'Mhanaich (Badavanich)	GA	25AS03	60QT000254
30	Poll Iùbh (Poolewe)	GP	25AS05A	60QT000255
31	An Lòn Dubh (Londubh), Poll Iùbh (Poolewe), Inbhir Iùbh (Inverewe), Tùrnaig (Tournaig), Tollaidh (Tollie), Inbhirean (Inveran), Slèiteadal (Slattadale), Tealladal (Talladale), Loch Ma'Ruibhe (Loch Maree)	GP	25AS05B 25AS04	60QT000256
32	Inbhir Asdail (Inverasdale), Am Bràighe (Brae), Nàst (Naast), Bùra (Boor)	GP	25AS10A	60QT000262
33	An Uaghaidh (Cove), Inbhir Asdail (Inverasdale), Meallan a'Ghamhna (Mellangaun), Beinn Dòbhrain (Bendoran)	GP	25AS10B	60QT000263
34	Allt Bèithe (Aultbea), Buaile na Lùib (Bualnaluib), Ormasgaig (Ormiscaig), Taigh na Faoilinn (Tighnafiline)	GP	25AS07A	60QT000259
35	Meallan Theàrlaich (Mellon Charles)	GP	25AS07B	60QT000260
36	Druim a'Choirce (Drumchork), Allt Bèithe (Aultbea), Eilean Iùbh (Isle of Ewe)	GP	25AS08A 25AS09	60QT001338
37	An Leathad (Laide), Allt Bèithe (Aultbea), Taigh na Faoilinn (Tighnafiline), Am Bad Feàrna (Badfearn)	GP	25AS08B	60QT000261
38	Meallan Ùdraigil (Mellon Udrigle), An Leathad (Laide), Ùdraigil (Udrigle), Na h-Obanan (Opinan), Achadh Garbh (Achgarve)	GP	25AS06A	60QT000257
39	Sannda (Sand), An t-Eirthire Shìos (First Coast), An t-Eirthire Bhos (Second Coast), Gruinneard (Gruinard), Mungasdal (Mungasdale)	GP	25AS06B	60QT000258

Table A-4: List of locations within individual census output areas and official numbers for different census dates for *Geàrrloch* – 1961-2001 – Part B



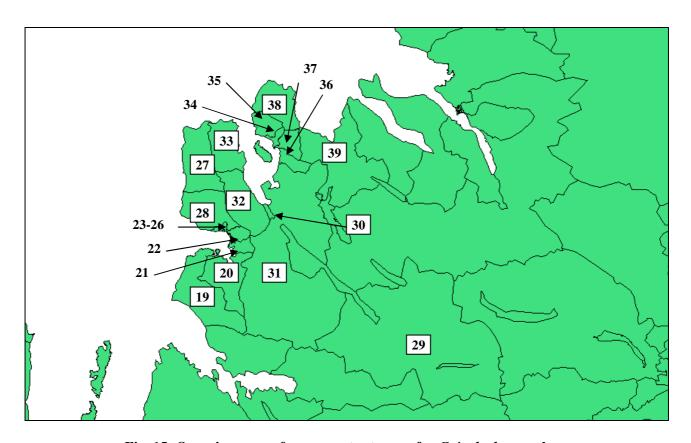


Fig. 15: Overview map of census output areas for *Geàrrloch* - numbers are provided in tables A-3 and A-4



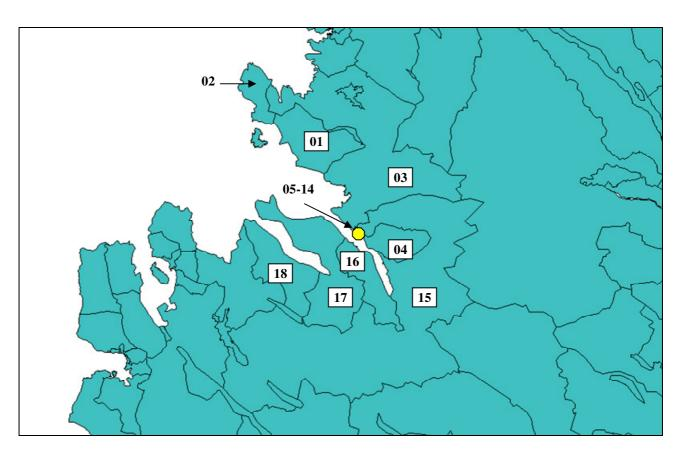


Fig. 16: Overview map of census output areas for *Loch Bhraoin* - numbers are provided in tables A-1 and A-2  $^{27}$ 

<sup>&</sup>lt;sup>27</sup> Digital boundaries courtesy of Ordnance Survey as part of the Geography Products provided by GROS for the 2001 census

### V. List of Tables

#### **REPORT**

1	Look Physics according to local congress data from 1991 to 1991	,
2	Loch Bhraoin according to local census data from 1881 to 1901  Number of persons speaking Gàidhlig and all Gàidhlig-speakers as share of population in the	9
4	ecclesiastic parish of <i>Poll Iù</i> (Poolewe) according to census data from 1881 to 1901	9
3	Number of persons speaking Gàidhlig and all Gàidhlig-speakers as share of population in the	10
3	ecclesiastic parish of Geàrrloch (Gairloch) according to census data from 1881 to 1901	10
4	Number of Gàidhlig-speakers (3 years and over) in Loch Bhraoin & Geàrrloch (Lochbroom &	11
•	Gairloch) and percentage of total population speaking Gàidhlig during 1881-1931	11
5	Number of Gàidhlig-speakers (3 years and over) in Loch Bhraoin & Geàrrloch (Lochbroom &	12
	Gairloch) and percentage of total population speaking Gàidhlig during 1951-2001	14
6	Households according to language abilities of parents and dependent children in 1991 for <i>Ros</i>	14
U	is Cromba, Cataibh & Loch Abar (Ross & Cromarty, Sutherland & Lochaber) and An t-	17
	Eilean Sgitheanach & Loch Aillse (Skye & Lochalsh)	
7	Number of people able to read Gàidhlig and Gàidhlig readers as a percentage of Gàidhlig-	16
•	speakers (1971-2001)	10
8	Number of people able to write Gàidhlig and Gàidhlig writers as a percentage of Gàidhlig-	16
	speakers (1971-2001)	
9	Knowledge of Gàidhlig in younger age groups in Loch Bhraoin (Lochbroom) in 2001 and	19
	1991	
10	Knowledge of Gàidhlig in younger age groups in Geàrrloch (Gairloch) in 2001 and 1991	21
11	Number and percentage of persons with knowledge of Gàidhlig in selected age groups for pri-	23
	mary school catchment areas according to the census 2001	
12	Number and percentage of persons able to speak Gàidhlig in the catchment area of Bun-sgoil	23
	Ulapuil (Ullapool Primary School) according to census results from 1981 – 2001	
13	Intergenerational viability and Gàidhlig-speakers born in Scotland in Loch Bhraoin and	24
	Geàrrloch compared with the whole Gaidhealtachd (Highland) local authority in 2001	
14	Number of Gàidhlig-speakers (aged 3 years and over) for the two civil parishes according to	26
	census data from 1881 to 2001	
15	Gàidhlig-speakers (aged 3 years and over) as percentage of total population for the two civil	26
	parishes according to census data from 1881 to 2001	
16	Number of persons speaking Gàidhlig between 1881 and 1891 – selected areas (civil and ec-	27
	clesiastic parishes, census registration districts, villages or inhabited islands) in Loch Bhraoin	
	& Geàrrloch	
<b>17</b>	Number of persons speaking Gàidhlig between 1901 and 1931 – selected areas (civil or eccle-	28
	siastic parishes, census registration districts, electoral areas, villages or inhabited islands) in	
	Loch Bhraoin & Geàrrloch	
18	Number of persons speaking Gàidhlig between 1951 and 1971 – selected areas (civil parishes	29
4.0	or county council electoral divisions) in Loch Bhraoin & Geàrrloch	
19	Number of persons speaking Gàidhlig and all Gàidhlig-speakers as a percentage of the popu-	29
	lation (aged three years and over) for pre-1975 county council electoral divisions (CCED) ac-	
••	cording to census data from 1961 to 2001	20
20	Number and percentage of Gàidhlig-speakers in different age groups in Loch Bhraoin	30
21	(Lochbroom) according to data from 1971 to 2001	20
21	Number and percentage of Gàidhlig-speakers for the census output areas in Loch Bhraoin	30
22	(Lochbroom) according to data from 1981 to 2001	21
22	Number and percentage of Gàidhlig-speakers for the census output areas in Geàrrloch (Gair-	31



sus dates for Geàrrloch - 1961-2001 - Part B

	loch) according to data from 1981 to 2001	
23	Number and percentage of <i>Gàidhlig-</i> speakers in different age groups in <i>Geàrrloch</i> (Gairloch) according to data from 1971 to 2001	31
24	Intergenerational viability and <i>Gàidhlig</i> -speakers born in Scotland in <i>Loch Bhraoin</i> (Lochbroom) according to census data of 2001	32
25	Intergenerational viability and <i>Gàidhlig</i> -speakers born in Scotland in <i>Geàrrloch</i> (Gairloch) according to census data of 2001 – Part A	33
26	Intergenerational viability and <i>Gàidhlig</i> -speakers born in Scotland in <i>Geàrrloch</i> (Gairloch) according to census data of 2001 – Part B	34

#### **ANNEXES**

A-1	List of locations within individual census output areas and official numbers for different census dates for <i>Loch a'Bhraoin</i> – 1961-2001 – Part A	48
A-2	List of locations within individual census output areas and official numbers for different census dates for <i>Loch a'Bhraoin</i> – 1961-2001 – Part B	49
A-3	List of locations within individual census output areas and official numbers for different census dates for <i>Geàrrloch</i> – 1961-2001 – Part A	49
A-4	List of locations within individual census output areas and official numbers for different cen-	50



# **VI. List of Figures**

#### **REPORT**

1	Overview map of area under investigation	5		
2	Gàidhlig-speakers (3 years and over) as percentage of total population between 1881 and 2001 – areas of Loch Bhraoin (Lochbroom) and Geàrrloch (Gairloch)			
3	Share of population speaking <i>Gàidhlig</i> and/or English in the study area according to census results in 1891, 1911 and 1931	11		
4	Percentage of children able to speak, read or write <i>Gàidhlig</i> in different age groups in 1981 – <i>Loch Bhraoin</i> (Lochbroom)	13		
5	Percentage of children able to speak, read or write <i>Gàidhlig</i> in different age groups in 1981 – <i>Geàrrloch</i> (Gairloch)	13		
6	Percentage of <i>Gàidhlig-</i> speakers in different age groups between 1971 and 2001 – Area of <i>Loch Bhraoin</i> (Lochbroom)	15		
7	Percentage of <i>Gàidhlig</i> -speakers in different age groups between 1971 and 2001 – Area of <i>Geàrrloch</i> (Gairloch)	15		
8	Persons able to read Gàidhlig as a percentage of Gàidhlig-speakers in different age groups 1 (1971-2001): Loch Bhraoin			
9	Persons able to read <i>Gàidhlig</i> as a percentage of <i>Gàidhlig</i> -speakers in different age groups (1971-2001): <i>Geàrrloch</i>	17		
10	Percentage of population able to understand or speak <i>Gàidhlig</i> and year of birth – <i>Loch Bhraoin</i> (Lochbroom) according to Census 2001	19		
11	Share of population living in neighbourhoods (census output areas) with different intensity of language knowledge in <i>Loch Bhraoin</i> (Lochbroom) according to Census 2001	20		
12	Percentage of population able to understand or speak <i>Gàidhlig</i> and year of birth – <i>Geàrrloch</i> (Gairloch) according to Census 2001	21		
13	Share of population living in neighbourhoods (census output areas) with different intensity of language knowledge in <i>Geàrrloch</i> (Gairloch) according to Census 2001	22		
14	Share of primary school children attending <i>Gàidhlig</i> -medium classes in <i>Loch Bhraoin</i> and <i>Geàrrloch</i> (September 1992 – September 2005)	25		
15 16	Overview map of census output areas for <i>Geàrrloch</i> Overview map of census output areas for <i>Loch Bhraoin</i>	51 52		



#### VII. List of Abbreviations

There are a number of abbreviations used in the text which might not be known by every reader. Therefore this short list intends to facilitate better understanding:

CCED County council electoral division

CP Civil parish

CNSA Comhairle nan Sgoiltean Araich: Gaelic playgroup association

Comhairle nan Eilean Official name of the Western Isles Council, the local government body of

(CNE) – later: the Outer Hebrides (with abbreviations)

Comhairle nan Eilean Siar

(CNES)

Cròileagan Gaelic speaking playgroup

Fèis Local art festival with normally some Gaelic courses

GLPS "Gaelic Language for the Primary School": Course as introduction of

Gaelic as second language

GME Gaelic medium education

GMU Gaelic medium unit: Class(es) with Gaelic medium education but as part

of an English medium school

GROS General Register Office for Scotland

LVI Language viability indicator
LCI Language community indicator

Mòd Gaelic language gathering (conversation, song and music) comparable to

the Welsh Eisteddfod

n/a Information is not available

OA (Census) output area: the smallest enumeration unit on which census data

are available

P1 Primary school year 1
P2 Primary school year 2
S1 Secondary school year 1
S2 Secondary school year 2

Sgoil Araich Gaelic speaking nursery school

Sràdagan Gaelic speaking clubs for primary school children

Vi Village according to census definition in 1881, 1891 and 1901



## Index of the Gàidhlig (Scottish Gaelic) Local Studies

	index of the Galdring (Scottish Gaenc) Lo		and E 1:4:
		1 <sup>st</sup> Edition	2 <sup>nd</sup> Edition
Vol. 01	Àird nam Murchan & Loch Abar an Iar	October 2003	August 2005
	(Ardnamurchan & West Lochaber)		
Vol. 02	Eilean Bharraigh	November 2003	September 2005
	(Isle of Barra)		
Vol. 03	Uibhist a Deas & Beinn a'Bhaoghla	December 2003	November 2005
	(South Uist & Benbecula)		
Vol. 04	Iar Thuath Chataibh	January 2004	November 2005
	(North-West Sutherland)		
Vol. 05	Uibhist a Tuath	January 2004	December 2005
	(North Uist)		
Vol. 06	Na Hearadh	February 2004	January 2006
	(Harris)		
Vol. 07	Eilean Leodhais: Na Lochan	March 2004	January 2006
	(Isle of Lewis: Lochs)		
Vol. 08	Eilean Leodhais: Uig & Carlabhagh	April 2004	January 2006
	(Isle of Lewis: Uig & Carloway)		
Vol. 09	Taobh Siar Rois: Loch Bhraoin & Geàrrloch	June 2004	January 2006
	(Wester Ross: Lochbroom & Gairloch)		
Vol. 10	Taobh Siar Rois: A'Chomraich, Loch Carrann & Loch Aillse	July 2004	-
	(Wester Ross: Applecross, Lochcarron & Lochalsh)		
Vol. 11	An t-Eilean Sgitheanach: Trondairnis, Diùirinis & Minginis	July 2004	-
	(Isle of Skye: Trotternish, Duirinish & Minginish)		
Vol. 12	An t-Eilean Sgitheanach: Port Righ, An Srath & Slèite	August 2004	-
	(Isle of Skye: Portree, Strath & Sleat)		
Vol. 13	Eilean Leòdhais: An Taobh Siar & Nis	April 2004	-
	(Isle of Lewis: Westside & Ness)		
Vol. 14	Eilean Leòdhais: Am Bac & An Rubha	May 2004	-
	(Isle of Lewis: Back & Point)		
Vol. 15	Eilean Leòdhais: Steòrnabhagh	May 2004	-
	(Isle of Lewis: Stornoway)		
Vol. 16	Ile, Diùra & Colbhasa	August 2004	-
	(Islay, Jura & Colonsay)		
Vol. 17	Gleann Comhann, Lios Mòr & Àird Chatain	September 2004	-
	(Glencoe, Lismore & Ardchattan)		
Vol. 18	An t-Oban & Latharna a Deas	October 2004	-
	(Oban & South Lorn)		
Vol. 19	An Gearasdan & Loch Abar an Ear	October 2004	-
T7 1 00	(Fort William & East Lochaber)	X 1 2004	
Vol. 20	Muile, Tiriodh & Colla	July 2004	-
T7 1 01	(Mull, Tiree & Coll)	D 1 2004	
Vol. 21	Bàideanach, Srath Spè, Nàrann & Bràighean Mhàrr	December 2004	-
<b>T</b> 7 1 22	(Badenoch, Strathspey, Nairn & Braes of Mar)	4 1 2007	
Vol. 22	Cataibh an Ear & Gallaibh	April 2005	-
<b>T</b> 7 1 22	(East Sutherland & Caithness)	M 2007	
Vol. 23	Inbhirnis & Loch Nis	May 2005	-
T7 1 04	(Inverness & Loch Ness)	1. 1. 2007	
Vol. 24	Taobh Sear Rois	March 2005	-
V. 1 25	(Easter Ross)	I 2007	
Vol. 25	Dal Riada & Cinn Tìre	June 2005	-
V. 1 00	(Mid Argyll & Kintyre)	I 2007	
Vol. 26	Comhal, Siorrachd Bhòid & Dùn Breatainn	June 2005	-
V. 1 05	(Cowal, County of Bute & Dumbarton)	4 4 2007	
Vol. 27	Siorrachd Pheairt & Sruighlea	August 2005	-
	(Perthshire & Stirling)		

