

### **Executive Summary**

This publication is part of a series dealing with local communities which were predominantly Gaelicspeaking at the end of the  $19^{th}$  century. Based mainly (but not exclusively) on local population census information the reports strive to examine the state of the language through the ages from 1881 until today. The most relevant information is gathered comprehensively for the smallest geographical unit possible and provided area by area – a very useful reference for people with interest in their own community. Furthermore the impact of recent developments in education (namely teaching in Gaelic medium and Gaelic as a second language) is analysed for primary school catchments.

Volume 6 is concerned with the southern part of the largest island of the Western Isles. Harris and its neighbouring island of Scalpay are traditionally considered as major strongholds of Gaelic in Scotland. This fact was underlined by impressively high percentages of Gaelic speakers in census counts right until 1981. However, the last two census dates saw a considerable weakening of the language community especially in the pre-school population. Currently language maintenance based solely on intergenerational transmission is not completely assured on Harris as in many other rural parts of the Outer Hebrides. Only in a few locations like the island of Scalpay the language remains remarkably strong in contrast to the population centres of Tarbert and Leverburgh. But still a very high proportion of islanders could at least understand spoken Gaelic (almost 80 %) in 2001.

© 2006 Text Copyright Kurt C. Duwe. All rights reserved except private and non-commercial use. Any other use has to be cleared by the author at Jägerstr. 120a, 21079 Hamburg, Germany (duwe@linguae-celticae.de) and it may also fall under restrictions of the Crown Copyright of census data. Individual reports may be downloaded from the Linguae Celticae website: <a href="http://www.linguae-celticae.org/GLS">http://www.linguae-celticae.org/GLS</a> english.htm.

<sup>&</sup>lt;sup>1</sup> Original census data shown or used were supplied and/or published by the General Register Office for Scotland. The use of this material in this study is permitted under Licence No. C02W0003665. Crown Copyright of census data is acknowledged.

### Foreword to the First Edition

Since 1881 every decennial population census in Scotland included a question about the "Gaelic-speaking" population. Despite some difficulty in interpreting this data (what really means to tick a box being able to speak Gaelic) this long-term data set holds a wealth of sociological and historical information. The series highlights the circumstances in which people speaking this Celtic language have lived and still live today. In most cases this data has been used only either for very problem-specific sociolinguistic studies or they were the basis of regional or Scotland wide analysis. However, it proved very difficult for people who were interested in their own local area to have a comprehensive overview of the number and distribution of Gaelic-speaking people right on their doorstep. This series is planned to cover all regions of Scotland where Scottish Gaelic (*A'Ghàidhlig* to be correct in its own words) was still spoken by a substantial part of the population at the start of the 20<sup>th</sup> century. Accordingly besides the main "Highland counties" of Sutherland, Ross & Cromarty, Inverness and Argyll the fringe areas of Bute (including the Isle of Arran), western Caithness, Nairn, North Dunbartonshire and more particularly Highland Perthshire will be covered. It is hoped that these small reports will be of interest not only to science people but also to those who have to cope with opinions like "Gaelic was never spoken here" in their own local community.

## Foreword to the Second Edition

Almost two years have passed since the publication of the first volume of this series. In the meantime a lot of "new" material has surfaced which merits to be publicised to a wider audience. In addition two years are sometimes a very long time when looking at the actual state of a dynamic process: the reanimation of Scottish Gaelic in a number of places. Therefore a second edition of the series is now being elaborated. Hopefully it will prove to be as popular as its predecessor.

**Important note**: Although this text is written in the modern lingua franca for the purpose of maximum readership the object has to take its rightful place. Therefore *Gàidhlig* place-names or expressions are preferred and the so-called English version is mentioned in brackets where appropriate. For those unfamiliar with the language: Every Gaelic expression is written in *italics* and the other place names are mainly examples of anglicisation efforts of early cartographers.

### Acknowledgements

The author is indebted to many organisations which have been very kind in providing information about the subject. I am very grateful for this active encouragement. Very special thanks go of course to the General Register Office for Scotland for the opportunity to use the census material in this study. The team at the Demographic Dissemination Branch has been very supportive. Crown Copyright on the census data is acknowledged gratefully. Very worthwhile was also the relentless assistance of Mrs. Melissa Barlow of the University of Texas and Mrs. Liz Mackie of the University of Aberdeen who both proved to be very successful in unearthing rare material of more than a century ago. And last but not least thank is also due to the many individuals with whom I spent endless hours of discussion witnessing true Highland hospitality. *Tapadh leibh a h-uile duine!* 

Wedel, An Dàmhar 2003 Hamburg, An t-Sultain 2005

Kurt C. Duwe



#### **Table of Contents**

Executive Summary	1
Foreword to the First Edition	2
Foreword to the Second Edition	2
Acknowledgements	2
Table of Contents	3
1 Introduction	3
2 The Historical Background	3
2.1 From Victorian times until the Second World War (Census 1881-1931)	3
2.2 Developments in the late 20 <sup>th</sup> century (Census 1951–2001)	3
2.3 Development of literacy in Gàidhlig between 1971 and 2001	3
3 The Situation of 2001 in Focus	3
3.1 General overview: Gàidhlig language capabilities in 2001	3
3.2 Children with knowledge of Gàidhlig in primary school catchments	3
4 Future Perspectives	3
I. Supplementary Tables	3
II. Literature and Data Sources	3
III. Some Valuable Comments about Census Information	3
IV. List of Census Output Areas with Numbers and Placenames	3
V. List of Tables	3
VI. List of Figures	3
VII. List of Abbreviations	3
Index of the Gàidhlig (Scottish Gaelic) Local Studies	3



### 1 Introduction

Geographically it is by far the largest island of the Outer Hebrides but it never really had a name of its own. The northern part is called *Leòdhas* (Lewis) and is separated from its southern neighbour *Na Hearadh* (Harris) by vast tracks of hill and moorland. For centuries this natural barrier was an effective hindrance to contacts between these communities but it lead also to the development of two very distinct dialects of *Gàidhlig*. In addition both parts of the island were separated by the administrative county boundary between Inverness-shire and Ross & Cromarty. This volume of the study is concerned with the less populated part of the island: *Na Hearadh* with its well-known ferry port of *An Tairbeart* (Tarbert). *Leòdhas* with the "island capital" of *Steòrnabhagh* (Stornoway) is dealt with in five separate volumes of this series.

The parish of *Na Hearadh* comprised quite a number of adjacent islands with residential populations well into the 20<sup>th</sup> century. The most famous examples of course were the islanders of far away *Hiort* (St. Kilda) who were evacuated at last in the 1930s. The thriving fishing community of *Scalpaigh* (Scalpay) is today connected to the main island by a causeway and has thereby secured an economic lifeline. The other smaller islands were all deserted decades ago, notably *Scarp* and *Tarasaigh* (Taransay). Although traditionally part of the civil parish of *Na Hearadh* the other inhabited island *Beàrnaraigh* (Berneray) is dealt with in vol. 5 of this series dealing with *Uibhist a Tuath* (North Uist).

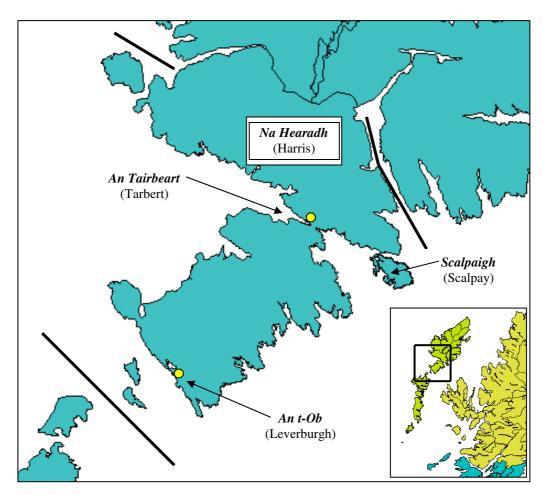


Fig. 1: Overview map of area under investigation<sup>2</sup>



<sup>&</sup>lt;sup>2</sup> Digital boundaries courtesy of Ordnance Survey as part of the Geography Products provided by GROS.

The majority of the approximately 2,000 inhabitants are Protestants. This puts its mark on everyday life even today although the once very strictly obeyed Sunday is not as quiet as it used to be. *Gàidhlig* was used in these congregations very extensively as everyday church language and this fact helped to keep it in a central position as vernacular in the community in the past.

Although *Na Hearadh* has lent its name to the famous Harris Tweed the occupation of weaving is nowadays not a very significant economic factor anymore. Most inhabitants now live in the two major settlements *An Tairbeart* (Tarbert) and *An t-Ob* (Leverburgh) and on the island of *Scalpaigh*. The more rural parts have especially suffered from depopulation. Overall the number of inhabitants now is far less than half of the figure in 1881 with more than 4,800 islanders. With this background in mind the following short chapters look into the historical development of the use of *Gàidhlig* in the area from the end of the 19<sup>th</sup> century till today – mainly highlighted by references to and analysis of population census results in local detail. Information on additionally available studies of language use and especially educational provision to study *Gàidhlig* (or even being educated through the medium of the language) is used where considered as appropriate.



## 2 The Historical Background

On *Na Hearadh* like the other Hebridean islands *Gàidhlig* has been the dominant community language for centuries. The language was so much an integral part of island society that the *New Statistical Account of Scotland* (1831-45) stated rather simplistic under the respective heading: "*Language. – The Gaelic language is universally spoken.*"

In fig. 2 the development of *Gàidhlig*-speaking intensity is shown for *Na Hearadh* and its more southerly neighbour *Uibhist a Tuath* (North Uist). In both areas a considerable decrease since 1981 can clearly be depicted in this illustration. Within the following sections the temporal evolution of language incidence is described in more detail with special emphasis of course on decadal census results.

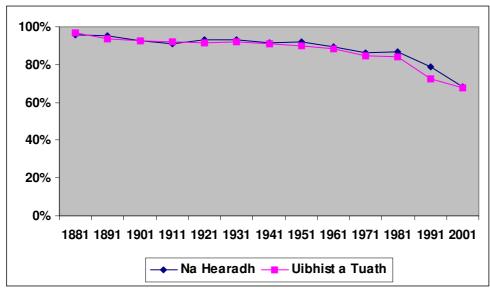


Fig. 2: *Gàidhlig*-speakers (3 years and over) as percentage of total population between 1881 and 2001 – civil parishes of *Na Hearadh* (Harris) and neighbouring *Uibhist a Tuath* (North Uist)<sup>3</sup>

#### 2.1 From Victorian times until the Second World War (Census 1881-1931)

Generally *Gàidhlig*-speaking remained almost universally spoken on *Na Hearadh* in this period (see table 1). The first census enumeration exercises on "Gaelic-speakers" in 1881 and 1891 saw practically none of the locally born population unable to speak the language. Even one half of the population spoke no English according to the census 1891. At pre-school age the majority of children in the Inverness-shire part of the Hebrides were returned as speaking no English at all even until 1931 (table 11) when the last census was taken before the war. Monolingual school education in English, however, effectively reduced overall the number of people who spoke only *Gàidhlig* (see fig. 3).

During the whole period *Gàidhlig*-speaking intensity was very high on the island, more to the contrary as in 1931 even the figures of 1901 were exceeded. Special strongholds of *Gàidhlig* were of course the remoter islands like *Scalpaigh* (Scalpay), *An Scarp, Hiort* (St. Kilda) and *Tarasaigh* (Taransay). All except *Scalpaigh* were sooner or later deserted by their inhabitants as a result of the harsh economic and of course natural climate.

<sup>&</sup>lt;sup>3</sup> There was no census taken in 1941 because of World War II – values are therefore interpolated between 1931 and 1951.

Na Hearadh								
Subject \ Census	1881	1891	1901	1911	1921	1931		
<i>Gàidhlig</i> -speakers (3 years +)	4,616	4,795	4,879	4,970	4,901	4,160		
% of total population	95.8 %	95.4 %	92.6 %	91.2 %	92.9 %	93.1 %		

# Table 1: Number of Gàidhlig-speakers (aged 3 years and over) in Na Hearadh (Harris) and percentage of<br/>total population speaking Gàidhlig during 1881-1931

Census information generally is very detailed for the years 1881, 1891 and 1901. Table 2 provides an overview of the individual strength of the language in different parts of the parish (see also tables 9 and 10 in the annex providing details of smaller islands and electoral areas). In all districts *Gàidhlig* speakers returned percentages well above the 90 % mark. Considering the fact that visitors and very young children (aged below 3 years) were included in the population base it can easily be implied that almost all local people used the Celtic language. In some more remote townships *Gàidhlig* monolinguals even had a handsome majority. This was not only true in isolated places like the island of *Hiort* (St. Kilda) but also in coastal hamlets such as *Ceann Dibig* (Kendibig) and *Drinisiadair* (Drinishader). There was almost no change in the strength of the language between 1881 and 1901.

A closer look at the original census forms of  $1891^4$  reveals that even the high figures in the census reports were essentially underestimates of the real strength of *Gàidhlig*. For example looking at the results of the enumeration district of *Caolas Stocanais & Leac a'Li* (Kyles Stockinish & Leckalee) the difference is obvious. Whereas the official census returns reported 232 persons speaking *Gàidhlig* (93.2 % of the total population) the figures of the usually resident population (aged three years or over) reveal a share of 96.1 % (Duwe, 2006). Just a handful of residents (9 individuals) had no "G" (Gaelic only) or "G&E" (Gaelic and English speaking) marks on their registration sheets. These persons were the members of just two prominent households. "*The certified schoolmaster originated from Ayrshire and apparently looked back to a long service in Aberdeenshire because his children were born in this Lowland area. The second family "with no Gaelic" was headed by a widowed house carpenter whose Dunbartonshire-born children also claimed to be unable to speak the language of their neighbours" (Duwe, 2006). All other households were entirely <i>Gàidhlig*-speaking with an equal share of monolingual and bilingual persons. Very pronounced, however, was the difference between women and men. Whereas most women did not speak English, most men were reported as speaking also the official language.

The status of *Gàidhlig* in education on *Na Hearadh* did not differ from the one of the other Invernessshire islands (see volumes 2, 3 and 5 for details). Therefore specific comments are not necessary here; the language was simply ignored or even discouraged in primary schools.

Right through to the eve of the Second World War *Gàidhlig* remained a strong community language in all places of *Na Hearadh* (table 2) although the number of speakers declined with the general trend of depopulation in the Outer Hebrides at the time. The famous linguist Carl Hj. Borgstrøm stayed for three weeks in *Stocanais* (Stockinish) to study the local dialect during November and December 1937. He remarked: "...even in the smaller towns like Tarbert, Gaelic is still the language of everyday use, though some persons have the habit of changing frequently from Gaelic into English and back again." (Borgstrøm ,1940). Linguistically the Gàidhlig spoken on *Na Hearadh* was considered to belong to the southern dialect of the Outer Hebrides and to differ significantly from the language of *Leòdhas* (Lewis).

<sup>&</sup>lt;sup>4</sup> After a period of 100 years information provided on the original census forms is publicly available. At the time of writing this is already the case for census returns of 1881, 1891 and 1901.

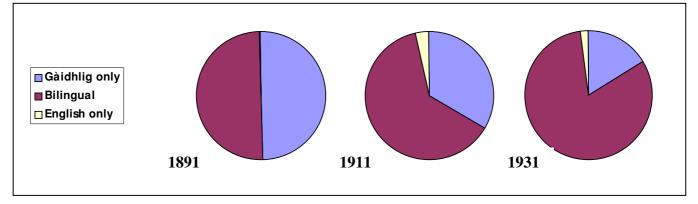
Number of persons					
selected distr	ricts of Na H	earadh – 18	881 - 1901		
Enumeration district(s)	All person	s speaking	Gàidhlig	of all G	gual share <i>àidhlig-</i> Ikers
	1881 <sup>6</sup>	1891	1901	1891	1901
Beàrnaraigh	416	484	481	291	362
(Berneray)	92.0 %	96.6 %	91.8 %	60.1 %	75.3 %
An t-Ob & Easaigh		485	434	145	147
(Leverburgh & Ensay)		97.2 %	96.0 %	29.9 %	33.9 %
Cuidhtinis		370	365	153	232
(Cuidinish)	1,343 97.0 %	95.6 %	91.7 %	41.4 %	63.6 %
Geocrab & Manais		337	388	173	239
(Geocrab & Manish)		95.7 %	94.2 %	51.3 %	58.0 %
Scarasta & Taobh Tuath		165	136	78	47
(Scarista & Northton)		94.8 %	95.8 %	47.3 %	34.6 %
Tarasaigh	55	56	65	23	35
(Taransay)	100.0 %	100.0 %	90.3 %	41.1 %	53.8 %
Scalpaigh	498	496	553	241	245
(Scalpay)	92.2 %	92.7 %	91.9 %	48.6 %	44.3 %
Stocanais & Leac a' Li		232	236	116	117
(Stockinish & Leckalie)		93.2 %	92.5 %	50.0 %	49.6 %
Scadabhagh		301	275	168	121
(Scadabay)		95.6 %	77.9 %	55.8 %	44.0 %
Drinisiadair		219	209	172	52
(Drinishader)		97.3 %	91.7 %	78.5 %	24.9 %
Ceann Dibig		129	120	120	26
(Kendibig)	2,012	98.5 %	96.8 %	93.0 %	21.7 %
An Tairbeart	96.2 %	426	478	150	106
(Tarbert)		94.9 %	89.3 %	35.2 %	22.2 %
Urgha & Caolas Scalpaigh		422	455	203	86
(Urgha & Kyles Scalpay)		96.8 %	92.5 %	48.1 %	18.9 %
Àird a'Mhulaidh		260	218	123	88
(Ardvourlie)		96.3 %	92.4 %	47.3 %	40.4 %
Abhainn Suidhe & Badarsaig		179	175	86	129
(Amhuinnsuidhe & Badersaig)		97.3 %	95.1 %	48.0 %	70.1 %
An Scarp	213	132	139	52	71
(Scarp)	100.0 %	92.3 %	86.9 %	39.4 %	51.1 %
Hiort	77	71	73	56	41
(St. Kilda)	100.0 %	100.0 %	94.8 %	78.9 %	56.2 %

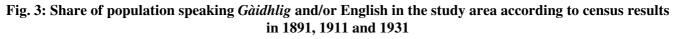
Table 2: Number of persons speaking Gàidhlig and all Gàidhlig-speakers as share of population in NaHearadh and nearby islands according to local census data from 1881 to 1901



<sup>&</sup>lt;sup>5</sup> Values of *Gàidhlig*-speakers above 50 % (and monolinguals exceeding 10 %) are denoted in bold figures.

<sup>&</sup>lt;sup>6</sup> Speaking "habitually" *Gàidhlig*.





#### 2.2 Developments in the late 20<sup>th</sup> century (Census 1951–2001)

Many of the islanders left *Na Hearadh* after the Second World War causing a severe reduction of the population through the decades. The ability of speaking *Gàidhlig*, however, remained very strong until 1981 (see table 3). All County Council Electoral Divisions (CCED) boasted more than 90 % of the population speaking *Gàidhlig* (table 11). There was even an under-estimation of *Gàidhlig*-speaking intensity in the census because the military personnel on *Hiort* (St. Kilda) was counted as part of the population of *Na Hearadh* (*Deas*) and this diluted the intensity artificially.

Na Hearadh								
Subject \ Census	1951	1961	1971	1981	1991	2001		
Gàidhlig-speakers (3 years +)	3,666	2,940	2,485	2,282	1,861	1,447		
% of total population	91.9 %	89.5 %	86.9 %	86.9 %	78.8~%	68.2 %		

# Table 3: Number of Gàidhlig-speakers (aged 3 years and over) in Na Hearadh (Harris) and percentage of<br/>total population speaking Gàidhlig during 1951-2001

In the *Gàidhlig*-speaking schoolchildren report (Scottish Council for Research in Education, 1961) the overwhelming majority of children lived in *Gàidhlig*-speaking homes and could then be considered as "mother tongue"-speakers. 358 of 380 primary school pupils were found to be first language speakers in 1957. In the first two primary stages of P1 and P2 in total 106 of 110 children understood *Gàidhlig*. The Inverness-shire Education Scheme started in 1960 (see Vol. 03 of this series) and probably had positive effects especially for those children who came to school without knowing any *Gàidhlig*. Within the coming years the effect of increased mobility of the population with the influx of more and more monolingual English speakers and the still widespread low self-esteem of *Gàidhlig* speakers had its effect also on the school population.

A comparable study by Mackinnon (1977) found only 190 of 286 primary school children (66.4 %) speaking *Gàidhlig* as first language in the 1972/1973 school year. This reduction then was mainly caused by the especially low figures (52.1 %) for first language speakers in *An Tairbeart*, whereas in the remaining rural schools the percentages still was very high at 86.9 %. Mackinnon concluded: *"Fifteen years have considerably weakened the incidence of Gaelic as a mother tongue amongst Harris primary school children, but this is far less marked in rural areas. ... It would seem that there are indications that the deliberate choice of English as a home language amongst the non-crofting 'working' or 'lower' class may be made as the result of a belief that Gaelic may 'hold back' the children in terms of their life chances. As this phenomenon is most pronounced in Tarbert, the principal commercial centre of the Isle of Harris, it can be seen that taken together with the centralisation of educational facilities and the concomitant bussing and mixing of the school* 



children there is a reinforcement of the pressures causing Gaelic to be shifted out of such domains of usage as communication with age-peers and recreational facilities." These circumstances did not differ very much in Na Hearadh from those in other parts of the Gaidhealtachd at that time. Many Gàidhlig speakers considered the language as something second rate and useless outside their own homes. The author himself met a very nice landlady on the island in the 1970s who "could only laugh at the very thought of bilingual street signs in Tarbert."

The cracks in the language front were slowly getting thicker but were not becoming apparent in the census of 1981. Language shift was occurring more between *Gàidhlig* as a first (or home) language or second language. An additional positive impact on the educational side was provided by the success of the bilingual project (Murray & Morrison, 1984) which is shown in figure 4 where at early primary school age pupils learnt to read and write the language (see also Vol. 02 of this series). All primary schools except *An Tairbeart* and the tiny school at *Reinigeadail* were involved.

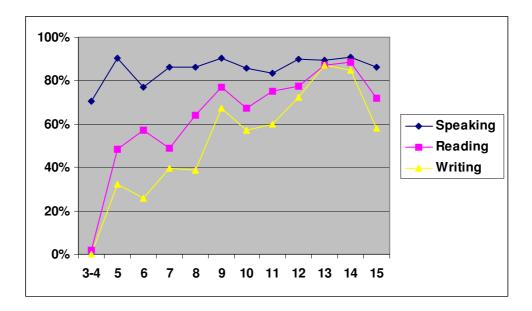


Fig. 4: Percentage of children able to speak, read or write *Gàidhlig* in different age groups in 1981 – *Na Hearadh* (Harris)

Between 1981 and 1991 a considerable reduction occurred in the *Gàidhlig*-speaking intensity in all groups (see fig. 5). The retreat of the language was most obvious of course around *An Tairbeart* whereas *Scalpaigh* remained as staunchly *Gàidhlig* as ever (table 13). During the following years the "Gaelic renaissance", however, was at last also reaching *Na Hearadh* and enthusiasm amongst parents for *Gàidhlig* medium spread. *Cròileagan* were established on *Scalpaigh*, in *An t-Ob* and *An Tairbeart*. Two Gàidhlig medium units were opened in *An Tairbeart* (1991) and *An t-Ob* (1992) with *sradagan* groups at both locations. But despite all this another severe decrease in the *Gàidhlig*-speaking pre-school population was experienced in 2001 (detailed analysis of the most recent census is provided in chapter 3 of this report.



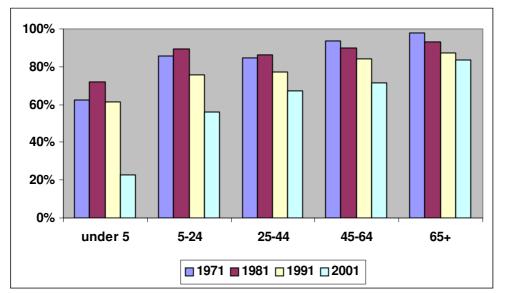


Fig. 5: Percentage of *Gàidhlig*-speakers in different age groups between 1971 and 2001 – Area of *Na Hearadh* (Harris)<sup>7</sup>

#### 2.3 Development of literacy in Gàidhlig between 1971 and 2001

Information on literacy became available from 1971 onwards: Census questions were introduced on the ability to read or write *Gàidhlig* (see tables 4 and 5 below). Generally literacy in the language on *Na Hearadh* was higher than in pre-dominantly Catholic areas of the Outer Hebrides. Reading or writing abilities were comparable to those achieved on *Uibhist a Tuath* (North Uist), *Leòdhas* (Lewis) and the northern parts of *An t-Eilean Sgitheanach* (Isle of Skye). This high literacy was attained in all age groups (see figure 6). The only significant improvements between 1971 and 2001 could and were achieved in primary school age from about 50 % to almost 80 % of pupils being able to read the language.

	Number of <i>Gàidhlig</i> -speakers with ability to read <i>Gàidhlig</i>				Percentage of <i>Gàidhlig</i> -speakers with ability to read <i>Gàidhlig</i>			
	1971	1981	1991	2001	1971	1981	1991	2001
Na Hearadh (Harris)	2,085	1,887	1,436	1,131	84.8 %	87.1 %	82.7 %	82.9 %

Table 4: Persons able to read Gàidhlig and Gàidhlig readers as share of Gàidhlig-speakers (1971-2001)

		Number of <i>Gàidhlig</i> -speakers with ability to write <i>Gàidhlig</i>				Percentage of <i>Gàidhlig</i> -speakers with ability to write <i>Gàidhlig</i>		
	1971	1981	1991	2001	1971	1981	1991	2001
Na Hearadh (Harris)	1,215	1,413	1,016	894	49.4 %	65.2 %	58.5 %	65.5 %

Table 5: Persons able to write Gàidhlig and Gàidhlig writers as share of Gàidhlig-speakers (1971-2001)



<sup>&</sup>lt;sup>7</sup> Under 5: *Gàidhlig* abilities in the age group 3-4 until 1991, in 2001 in all age groups 0-4.

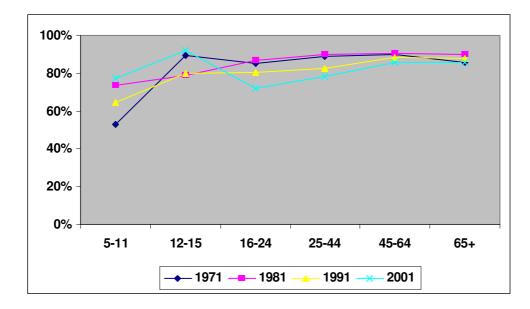


Fig. 6: Persons able to read *Gàidhlig* as a percentage of *Gàidhlig*-speakers on *Na Hearadh* (Harris) in different age groups (1971-2001)



## 3 The Situation of 2001 in Focus

Census results for 2001 were the most comprehensive and detailed information base ever provided for Scotland. This was also true for the inclusion of questions on *Gàidhlig* language knowledge. Two new aspects were introduced:

- 1. Persons were asked whether they were "able to understand spoken Gaelic".
- 2. Children under the age of 3 were enumerated regarding their language abilities.

The following sections will describe generally the distribution of language abilities (inter-generational and community by community) and the specific conditions of the younger age groups in local primary school catchments.

#### 3.1 General overview: Gàidhlig language capabilities in 2001

Special consideration is given to educational aspects in section 3.2 dealing with the young generation in school catchments. In general the following conclusions may be drawn from the 2001 census information for *Na Hearadh*:

- The percentages of the population knowing or speaking *Gàidhlig* are slowly increasing with age, primary and pre-school generations are well underrepresented (fig. 7).
- Table 6 shows a strong decrease of language abilities in all age groups since 1991. The difference of percentages speaking *Gàidhlig* between all ages and the younger generation is still small; there has been generally a contraction of the *Gàidhlig*-speaking population in all generations (very probably predominantly caused by the in-migration of English speakers).
- Looking at the results of the small area statistics (table 13) *Gàidhlig* speaking ability was lowest around *An Tairbeart* (57 %), but highest on *Scalpaigh* (88 %) and at *Seilebost* (91 %). The ability to understand spoken *Gàidhlig* varied between 66.4 % (*Aird Aiseig*) and 95.5 % (*Scalpaigh*).
- Figure 8 provides an insight on the relative strength of local language communities. The majority of the population lived in neighbourhoods where between 65 % and 80 % knew the language and the rest of the islanders were part of even stronger language communities.
- Literacy level were very high on *Na Hearadh* in 2001 as it was traditionally so in Protestant *Gàidhlig* speaking areas. Over two thirds of speakers could read and write the language and more than 80 % were able to read *Gàidhlig*.
- Children under 3 years of age show language intensities of 16.3 % (speaking) and 46.9 % (understanding). Those 23 children were not spread evenly over the island but were concentrated in the rural output areas of *Direcleit* and *Seilebost* (11), on the island of *Scalpaigh* (5) and around *An t*-*Ob* and *Roghadal* (5) in the south.
- The new category of understanding *Gàidhlig* recorded 188 respondents (9.5 %) on *Na Hearadh* in addition to those 1,369 (69.0 %) able to speak the language.



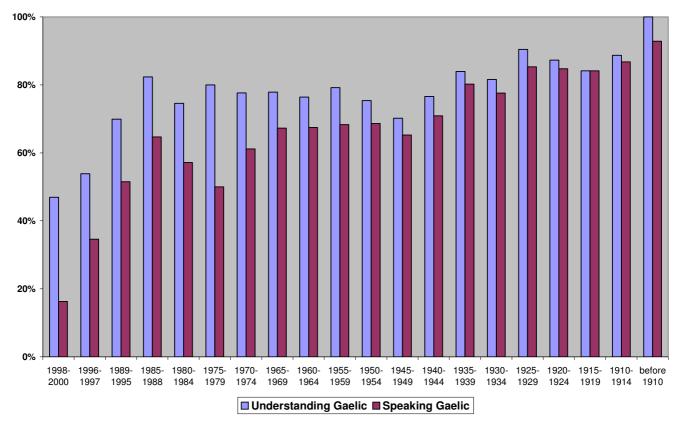


Fig. 7: Percentage of population able to understand or speak *Gàidhlig* and year of birth – area of *Na Hearadh* (Harris) according to Census 2001

Age group	2001						19	91	Diff.
		wing <sup>8</sup> lhlig	Able to speak & read <i>Gàidhlig</i>		Able to speak <i>Gàidhlig</i>		Able to speak <i>Gàidhlig</i>		2001 – 1991
0-2	23	46.9 %	0	0.0 %	8	16.3 %	n/a	n/a	n/a
3-4	14	53.8 %	0	0.0 %	9	34.6 %	40	61.5 %	- 26.9 %
5-11	114	69.9 %	65	39.9 %	84	51.5 %	108	69.9 %	- 18.4 %
12-15	98	82.4 %	71	59.7 %	77	64.7 %	84	80.8 %	- 16.1 %
16-24	87	77.0 %	44	38.9 %	61	54.0 %	178	77.5 %	- 23.5 %
3-24	313	74.3 %	180	38.3 %	231	54.9 %	410	74.1 %	- 19.2 %
All ages	1,557	78.5 %	1,131	57.0 %	1,369	69.0 %	1,737	78.8 %	- 9.8 %
Difference		- 4.2 %		- 18.7 %		- 14.1 %		- 4.7 %	

Table 6: Knowledge of Gàidhlig in younger age groups in Na Hearadh (Harris) in 2001 and 1991



 $<sup>^{8}</sup>$  Persons able to understand spoken *Gàidhlig* and/or able to speak, read or write *Gàidhlig*.

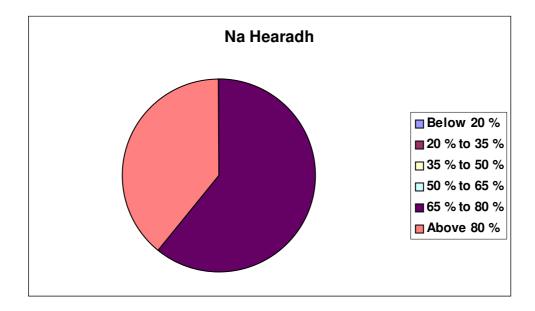


Fig. 8: Share of population living in neighbourhoods (census output areas) with different intensity of language knowledge in *Na Hearadh* (Harris) according to Census 2001

#### 3.2 Children with knowledge of Gàidhlig in primary school catchments

Aggregrating the information of the small area statistics for the catchments areas of local primary schools provides an interesting avenue to investigate the influence of local authority and parental attitudes towards *Gàidhlig*. It is possible to calculate numbers and percentages for different age groups and for the purpose of this investigation they have been attributed to pre-school age (0-4), primary school age (5-11) and secondary school age (12-15). As an additional indicator a column is provided in table 7 with the age group of 24-35 which is meant to represent the language abilities of possible parents.

<b>Primary School(s)</b>		"Pre-School" Age 0-4		"Primary" Age 5-11		"Secondary" Age 12-15		"Parents" Age 25-34	
An t-Ob	8	50.0 %	29	61.7 %	32	88.9 %	38	80.9 %	
(Leverburgh)									
Seilebost	2	40.0 %	5	83.3 %	6	66.7 %	11	84.6 %	
(Seilebost)									
Cliasmol	2	50.0 %	4	57.1 %	4	57.1 %	10	47.6 %	
(Cliasmol)									
An Tairbeart	18	52.9 %	50	67.6 %	37	77.1 %	64	78.1 %	
(Tarbert)									
Scalpaigh	7	43.8 %	26	90.0 %	19	100. %	24	92.3 %	
(Scalpay)									

 Table 7: Number and percentage of persons with knowledge of *Gàidhlig* in selected age groups for primary school catchment areas according to the census 2001



Generally the following conclusions may be drawn for the individual catchment areas of *Na Hearadh*:

- <u>Pre-school children</u>: Approximately one half of the children could understand the language. *Cròileagan* existed in *An Tairbeart, An t-Ob* and *Scalpaigh* at the time of the census which might have helped to sustain *Gàidhlig* knowledge in this age group. The percentage of understanding the language in 2001 at the age of 3 or 4 is comparable with the result of "able to speak" *Gàidhlig* in 1991. Percentages of *Gàidhlig* knowledge were substantially lower than those of the parental generation; the intergenerational language transition was not maintained sufficiently.
- <u>Primary school children</u>: The two larger primary schools provided *Gàidhlig* medium education: 26 GME children were counted in the 2000-2001 school year (out of 167 children), this means only 15.6 %. The remaining pupils experienced "bilingual" mainstream education which at least for *Seilebost* and *Scalpaigh* did succeed in producing a high percentage of language ability and/or (very probable) many of these children came from *Gàidhlig*-speaking homes. The provision of *sradagan* groups in *An Tairbeart* and *An t-Ob* might have also improved language proficiency at primary school age.
- <u>Secondary school children</u>: In the 2000/2001 school year in total 20 out of 57 pupils were learning *Gàidhlig* as "fluent speakers"; the rest were categorised as "learners" in the secondary stages S1 and S2. 15 pupils had gone through GME in local primary schools before entering secondary education. The remaining "fluent" children were probably mother-tongue speakers from the other smaller primary schools.
- <u>Parents</u>: The intensity of knowing *Gàidhlig* was generally high in all school catchments except perhaps at the small school of *Cliasmol*. As mentioned before the transfer of the language to the next generation does not seem to be sufficient to maintain *Gàidhlig* in the same intensity.

It is quite clear that the language on *Na Hearadh* is not as strongly maintained as in comparable strongholds of Cymraeg (the Welsh language) in Wales where the pre-school Welsh speaking percentage generally matches the values in the parental generation and primary school language knowledge is seldom lower than 80 %. The main differences between both language communities are of course the higher societal status of Cymraeg in Wales and the exclusive Welsh medium education in Welsh speaking areas. This unfavourable comparison holds of course true for all the other remaining *Gàidhlig* speaking "strongholds" in Scotland.



#### 4 Future Perspectives

Census results of 2001 can also be interpreted in terms of future viability and prospects of *Gàidhlig* in this island community. The language viability indicator  $LVI^9$  is negative although considerably more favourable than in the Outer Hebrides as a whole (table 8). On the other hand the language community indicator  $LCI^{10}$  of *Na Hearadh* is still very high.

	Knowledge of <i>Gàidhlig</i> in 2001								
Area	Young age (0-24)		All ages		<b>Difference</b> (Language viability indicator)	Born in Scotland (Language community indicator)			
Na Hearadh	336	71.5 %	1,557	78.5 %	- 7.0 %	86.5 %			
(Harris)						== 0 ~			
In comparison: Na h-Eileanan an Iar		57.2 %		70.4 %	- 13.2 %	75.8 %			

# Table 8: Intergenerational viability and Gàidhlig-speakers born in Scotland in Na Hearadh (Harris) compared with Na h-Eileanan an Iar (Western Isles) according to census data of 2001

The intensity of understanding *Gàidhlig* (table 15) at young age is especially high on *Scalpaigh* (almost 100 %) and lowest in *An Tairbeart* (56 %). Looking at the whole population *Scalpaigh* and *Seilebost* are the two strongholds, minimum values were recorded rather expectedly in the two main settlements of *An Tairbeart* and *An t-Ob*. Three out of 20 output areas had positive LVI values: *Sgarasta Mhòr, Caolas Scalpaigh* and parts of *Scalpaigh* itself. The LCI is generally higher than 80 % all other the place except at *Roghadal* and *An Tairbeart*. On the island of *Scalpaigh* and in many parts of rural *Na Hearadh* the LCI still exceeds even 90 %.

The present educational efforts do not seem to be sufficient to turn the tide and increase the number of fluent speakers in young age groups considerably. The uptake of *Gàidhlig*-medium education in the two larger primary schools is still comparatively low and comprises less than 20 % of the total intake (see fig. 9). This state may be improving by increasing the number of children attending the existing *cròilea-gan* and by a far higher profile of the language in public life. In 2003/2004 for example 36 children at the age 3 or 4 were enrolled at the *Gàidhlig*-medium day nurseries in *Scalpaigh*, *An Tairbeart* and *An t-Ob*. According to public consultations for a Language Management Plan of the Outer Hebrides in 2005 "of the 16 pupils in Seilibost School, only 5 have Gaelic. Of the 24 pupils in Scalpay School, 10 are fluent speakers." Perhaps not a heartening statement but at least there was still light at the end of the tunnel!

<u>In conclusion:</u> Language maintenance on *Na Hearadh* based exclusively on intergenerational transmission is not completely assured. This fact is also experienced in most other rural parts of the Outer Hebrides. A few locations like the island of *Scalpaigh* keep the language far better than the population centres of *An Tairbeart* and *An t-Ob*. But still a very high proportion of islanders could at least understand *Gàidhlig* in 2001.

<sup>&</sup>lt;sup>10</sup> LCI: The "Language Community Indicator" is a measure of the relative strength of the language in the "local" population. It is calculated here by taking the values for *Gàidhlig* knowledge only for those who were born in Scotland. This is a rough estimation as many who are born in Scotland come from English speaking homes but nevertheless it is a better approximation of language strength than looking simply at the resident population.



<sup>&</sup>lt;sup>9</sup> LVI: The "Language Viability Indicator" is a measure of the prospective reproductivity of language speakers in a community. It is here defined on the basis of knowledge of *Gàidhlig* in the census and is calculated by the difference of percentages between the age group below 25 years of age and the total population.

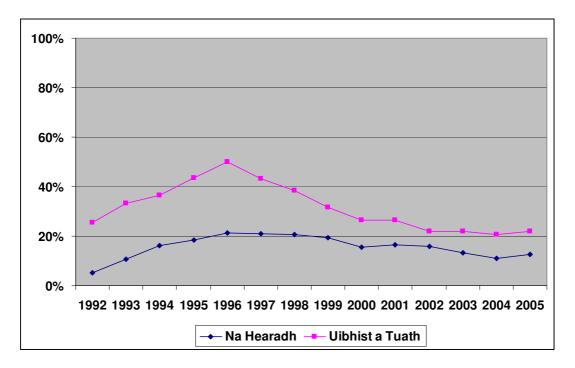


Fig. 9: Share of primary school children attending *Gàidhlig*-medium classes on *Uibhist a Tuath* and *Na Hearadh* (September 1992 – September 2005)<sup>11</sup>



<sup>&</sup>lt;sup>11</sup> Gaelic Dept, University of Strathclyde.

# I. Supplementary Tables

Gaelic and Gaelic only in 1881 and 1891:	Total	Gàidhlig	Gàidhlig
Na Hearadh <sup>12</sup>	Popula-	and Eng-	but no
<b>Census</b> /Selected Area	tion	lish	English
1881 (Speaking "habitually" Gaelic)	4,814	4,6	516
Inhabited island (included in the above)			
Na Hearadh (Harris) – island proper only	3,463	3,3	343
Scalpaigh (Scalpay)	540	49	98
Beàrnaraigh (Berneray)	452	41	16
An Scarp (Scarp)	213	21	13
Hiort (St. Kilda)	77	7	7
Tarasaigh (Taransay)	55	5	5
Easaigh (Ensay)	6		5
Ceileagraigh (Killegray)	6		5
Pabaigh (Pabbay)	2	2	2
Census registration districts (included in the above) –			
Na Hearadh a Tuath (North Harris)	2,844	2,723	
Na Hearadh a Deas (South Harris)	1,439	1,3	898
Beàrnaraigh (Berneray)	454	44	48
<i>Hiort</i> (St. Kilda)	77	7	7
1891	5,024	2,413	2,382
Inhabited island (included in the above)			
Na Hearadh (Harris) – island proper only	3,681	1,852	1,671
Scalpaigh (Scalpay)	517	226	253
Beàrnaraigh (Berneray)	501	291	193
An Scarp (Scarp)	143	52	80
Hiort (St. Kilda)	71	56	15
Soaigh (Soay)	15	-	14
Tarasaigh (Taransay)	56	23	33
Easaigh (Ensay)	11	5	6
Ceileagraigh (Killegray)	8	2	6
Pabaigh (Pabbay)	3	-	3
Sgeotasaigh (Scotasay)	18	15	2
Census registration districts (included in the above) –			
Na Hearadh a Tuath (North Harris)	2,981	1,364	1,459
Na Hearadh a Deas (South Harris)	1,468	841	576
Beàrnaraigh (Berneray)	504	193	291
Hiort (St. Kilda)	71	15	56

 Table 9: Number of persons speaking Gàidhlig in 1881 and 1891 – selected areas (civil parish, census registration districts or inhabited islands) in Na Hearadh

<sup>&</sup>lt;sup>12</sup> Civil parish of *Na Hearadh* (Harris) only. These figures therefore include the inhabitants of *Beàrnaraigh* which is commonly included in the statistics of *Uibhist a Tuath* (North Uist). Please see Vol. 05 of this series.

Gaelic and Gaelic only between 1901 and 1971:	Total	Gàidhlig	Gàidhlig
Na Hearadh <sup>13</sup>	Popula-	and Eng-	but no
<b>Census</b> /Selected Area	tion	lish	English
1901	5,271	2,662	2,217
Inhabited island (included in the above)	,	,	,
Na Hearadh (Harris) – island proper only	3,803	2,094	1,442
Scalpaigh (Scalpay)	587	298	240
Beàrnaraigh (Berneray)	524	119	362
An Scarp (Scarp)	160	68	71
Hiort (St. Kilda)	77	32	41
Soaigh (Soay)	16	-	15
Tarasaigh (Taransay)	72	30	35
Easaigh (Ensay)	8	4	4
Ceileagraigh (Killegray)	6	6	-
Pabaigh (Pabbay)	3	1	2
Sgeotasaigh (Scotasay)	15	10	5
Census registration districts (included in the above) –			
Na Hearadh a Tuath (North Harris)	3,191	1,833	1,101
Na Hearadh a Deas (South Harris)	1,476	677	711
Beàrnaraigh (Berneray)	527	120	364
Hiort (St. Kilda)	77	32	41
Electoral areas (included in the above) –			
Na Hearadh a Tuath (Harris North)	3,169	1,817	1,101
Na Hearadh a Deas (Harris South)	2,080	829	1,116
<b>1911</b> <i>Na Hearadh</i> (Harris) CP	5,449	3,247	1,723
<b>1921</b> <i>Na Hearadh</i> (Harris) CP	5,276	3,940	961
<b>1931</b> Na Hearadh (Harris) CP	4,468	3,466	694
<b>1951</b> Na Hearadh (Harris) CP	3,991	3,370	296
1961	3,284	2,823	117
County council electoral divisions (included in the above) –	0,201	_,	
Na Hearadh - Tuath (Harris North) CCED	1,239	1,061	40
Na Hearadh - Meadhon (Harris Middle) CCED	941	839	45
Na Hearadh - Deas (Harris South) CCED	1,104	923	32
Inhabited island (included in the above)	, .		
<i>Hiort</i> (St. Kilda)	65	-	-
<b>1971</b> <sup>14</sup> <i>Na Hearadh</i> (Harris) CP	2,885	2,460	25
County council electoral divisions (included in the above) –	,	,	_
Na Hearadh - Tuath (Harris North) CCED	1,065	900	*
Na Hearadh - Meadhon (Harris Middle) CCED	935	860	*
Na Hearadh - Deas (Harris South) CCED	860	690	*
Hiort (St. Kilda)	65	-	-

 Table 10: Number of persons speaking Gàidhlig between 1901 and 1971 – selected areas (civil parish, census registration districts, electoral areas or inhabited islands) in Na Hearadh

<sup>&</sup>lt;sup>14</sup> Due to rounding of figures to the nearest 0 and 5 it is impossible to provide exact "Gaelic only" numbers in 1971. The figures in the table should be read as "between 2,458 and 2,462" and "between 21 and 29" respectively.



<sup>&</sup>lt;sup>13</sup> Civil parish of *Na Hearadh* (Harris) only. These figures therefore include the inhabitants of *Beàrnaraigh* which is commonly included in the statistics of *Uibhist a Tuath* (North Uist). Please see Vol. 05 of this series.

Percentage of populat				sh	
in island paris	hes of former	Inverness-s	shire <sup>15</sup>		
Age group	1891	1901	1911	1921	1931
3-4	78.6 %	76.2 %	78.9 %	69.2 %	73.9 %
5-9	52.2 %	46.6 %	39.2 %	22.9 %	21.6 %
10-14	21.6 %	13.8 %	4.8 %	1.8 %	1.1 %
15-19	25.2 %	9.5 %	2.3 %	0.7 %	0.7 %
20-24	31.1 %	10.9 %	3.3 %	1.1 %	0.6 %
25-29	34.7 %	16.2 %	3.7 %	2.2 %	0.6 %
30-34	37.6 %	25.4 %	7.0 %	1.9 %	1.9 %
35-39	38.0 %	31.8 %	11.8 %	2.8 %	1.8 %
40-44	47.2 %	34.0 %	19.2 %	5.3 %	1.6 %
45-49	47.0 %	33.6 %	24.5 %	9.0 %	2.8 %
50-54	54.4 %	43.5 %	30.1 %	16.9 %	5.3 %
55-59	56.5 %	43.7 %	32.3 %	24.7 %	9.5 %
60-64	66.4 %	53.5 %	39.2 %	29.8 %	16.9 %
65-69	66.1 %	52.8 %	43.4 %	32.6 %	24.8 %
70-74	60.6 %	56.5 %	48.5 %	40.1 %	33.7 %
75-79	67.2 %	67.5 %	55.7 %	46.8 %	36.4 %
80 and over	74.1 %	71.5 %	65.4 %	58.7 %	47.2 %
Total "Gaelic only"	43.9 %	33.3 %	24.0 %	16.0 %	12.5 %

 Table 11: Percentage of persons speaking Gàidhlig but no English (aged three years and over) for different age groups in island parishes of former Inverness-shire between 1891 and 1931

Number of persons and percentage of <i>Gàidhlig</i> -speakers in former County Council Electoral Divisions (Inverness-shire) (Population aged 3 years and over)							
1961/7119611971198119912001							
Na Hearadh (Tuath)	HN	1,101	911	789	605	451	
(Harris (North) CCED)		92.8 %	90.3 %	93.0 %	83.4 %	64.8 %	
Na Hearadh (Meadhonach)	HC	884	872	779	641	494	
(Harris (Central) CCED)		98.0 %	96.4 %	92.8 %	90.7 %	76.4 %	
Na Hearadh (Deas)	HS	955	702	713	613	502	
(Harris (South) CCED)		96.4 %	91.8 %	83.1 %	77.7 %	69.1 %	
- excluding Hiort (St. Kilda)		(65)	(65)	(1)	(-)	(-)	

 Table 12: Number of persons speaking Gàidhlig and all Gàidhlig-speakers as a percentage of the population (aged three years and over) for pre-1975 county council electoral divisions (CCED)

<sup>&</sup>lt;sup>15</sup> Islands of *Barraigh* (Barra), *Uibhist a Deas* (South Uist), *Beinn a'Bhaoghla* (Benbecula), *Uibhist a Tuath* (North Uist), *Na Hearadh* (Harris), *An t-Eilean Sgitheanach* (Skye) and some smaller outlying islands (Scotland Census Office, 1932).



	Number and percentage of <i>Gàidhlig-</i> speakers <sup>16</sup> Na Hearadh						
Map No	Census output area					2	001
01	An t-Ob (Leverburgh) a & Hiort (St. Kilda)	188	84.8 %	153	68.8 %	69	75.0 %
02	Roghadal					59	62.1 %
03	An t-Ob (Leverburgh) b	93	80.9 %	69	66.3 %	80	64.0 %
04	Sgarasta Mhòr	21	83.3 %	66	75.9 %	56	70.0 %
	Taobh Tuath	89	92.4 %				
05	Fionnsabhagh			64	85.3 %	45	61.6 %
06	Manais	61	100. %	67	73.6 %	39	68.4 %
07	Horgabost	65	87.3 %	53	74.6 %	36	58.1 %
08	Seilebost	106	100. %	84	89.2 %	73	91.3 %
09	Stocanais	126	92.3 %	86	89.5 %	61	63.5 %
10	Direcleit	163	92.8 %	141	89.7 %	129	65.2 %
	Ceann Dibig	29	71.8 %				
11	Caolas Scalpaigh	145	84.7 %	116	92.7 %	71	68.9 %
12	Aird Aiseig	111	89.1 %	99	89.1 %	61	57.0 %
13	Abhainnsuidhe	100	100. %	67	100. %	51	71.8 %
14	An Tairbeart (Tarbert) a	342	90.6 %	184	80.6 %	82	65.6 %
15	An Tairbeart (Tarbert) b					51	68.0 %
16	Tairbeart an Ear			78	70.3 %	72	57.6 %
17	Tairbeart Siar	91	77.7 %	61	73.5 %	64	65.3 %
18	Eilean Scalpaigh: Taobh Deas	148	93.4 %	142	97.2 %	102	87.9 %
19	Eilean Scalpaigh: Taobh Meadhonach	290	94.2 %	207	95.4 %	111	79.3 %
20	Eilean Scalpaigh: Taobh Tuath					57	86.4 %

Table 13: Number and percentage of Gàidhlig-speakers for the census output areas in Na Hearadh (Har-	
ris) according to data from 1981 to 2001	

Na Hearadh: Gàidhlig-speaking in Age Groups (1971-2001)								
Age group	197	1 <sup>17</sup>	1981		1991		2001	
0-2	n/a	n/a	n/a	n/a	n/a	n/a	8	16.3 %
3-4	39 (+11)	58.1 %	33	71.7 %	40	61.5 %	9	34.6 %
5-24	540 (+5)	86.8 %	589	89.5 %	370	75.8 %	222	56.2 %
25-44	486 (+1)	85.6 %	424	86.2 %	349	77.1 %	278	67.3 %
45-64	658 (+2)	94.3 %	551	89.9 %	481	84.1 %	414	71.6 %
65 +	637 (+5)	97.1 %	571	93.3 %	497	87.1 %	438	83.7 %
Total (3 years +)	2,355 (+24)	90.0 %	2,168	89.5 %	1,737	78.8 %	1,361	70.3 %
Born in Scotland	n/a	n/a	2,138	92.7 %	1,726	87.4 %	1,340	78.4 %

Table 14: Gàidhlig-speakers in different age groups in Na Hearadh (Harris) from 1971 to 2001

<sup>&</sup>lt;sup>17</sup> Speakers of *Gàidhlig* but not English in 1971 are distributed in age groups according to general distribution for the counties of Inverness-shire and Ross & Cromarty (approximate numbers are given in brackets).



<sup>&</sup>lt;sup>16</sup> Statistical base is the population aged 3 years and over in 1981 and 1991 and the total population in 2001.

		Knowledge of <i>Gàidhlig</i> in 20					)1
Map No.	Output Area	Young age (0-24)		All ages		Difference (Language viability indicator)	Born in Scotland (Language community indicator)
01	An t-Ob a (Leverburgh) a	13	76.5 %	72	78.3 %	- 1.8 %	86.4 %
02	Roghadal	12	60.0 %	69	72.6 %	- 12.6 %	77.1 %
03	An t-Ob b (Leverburgh) b	29	65.9 %	93	74.4 %	- 8.5 %	84.9 %
04	Sgarasta Mhòr	16	80.0 %	58	72.5 %	+ 7.5 %	84.9 %
05	Fionnsabhagh	9	69.2 %	60	82.2 %	- 13.0 %	90.6 %
06	Manais	5	62.5 %	42	73.7 %	- 11.2 %	85.7 %
07	Horgabost	3	33.3 %	42	67.7 %	- 34.4 %	85.1 %
08	Seilebost	18	85.7 %	74	92.5 %	- 6.8 %	94.9 %
09	Stocanais	14	60.9 %	68	70.8 %	- 9.9 %	88.9 %
10	Direcleit	45	76.3 %	162	81.8 %	- 5.5 %	90.4 %
11	Caolas Scalpaigh	13	86.7 %	85	82.5 %	+ 4.2 %	87.2 %
12	Aird Aiseig	13	59.1 %	71	66.4 %	- 7.3 %	78.8 %
13	Abhainnsuidhe	11	73.3 %	56	78.9 %	- 5.6 %	90.3 %
14	An Tairbeart a (Tarbert) a	23	71.9 %	99	79.2 %	- 7.3 %	82.2 %
15	An Tairbeart b (Tarbert) b	15	75.0 %	58	77.3 %	- 2.3 %	79.3 %
16	Tairbeart an Ear	18	56.3 %	91	72.8 %	- 16.5 %	79.3 %
17	Tairbeart Siar	13	59.1 %	69	70.4 %	- 11.3 %	77.3 %
18	Scalpaigh: Taobh Deas	20	100. %	105	90.5 %	+ 9.5 %	95.5 %
19	Scalpaigh Meadhonach	32	76.2 %	120	85.7 %	- 9.5 %	90.1 %
20	Scalpaigh: Taobh Tuath	14	87.5 %	63	95.5 %	- 8.0 %	96.9 %

 Table 15: Intergenerational viability and Gàidhlig-speakers born in Scotland in Na Hearadh (Harris) according to census data of 2001



#### II. Literature and Data Sources

**Am Bratach (1992-2006)**: *Monthly Community Newspaper for Northwest-Sutherland. Srath Nabhair* (Strathnaver), Sutherland, 1992-2006.

**An Comunn Gaidhealach (1936)**: *Report of the Special Committee on the Teaching of Gaelic in Schools and Colleges. An Comunn Gaidhealach*, 1936.

Borgstrøm, Carl Hj. (1940): A Linguistic Survey of the Gaelic Dialects of Scotland. Vol. I. The Dialects of the Outer Hebrides. Norsk Tidsskrift for Sprogvidenskap. Norwegian Universities Press, Oslo, 1940.

**Borgstrøm, Carl Hj. (1941)**: A Linguistic Survey of the Gaelic Dialects of Scotland. Vol. II. The Dialects of Skye and Ross-shire. Norsk Tidsskrift for Sprogvidenskap. Norwegian Universities Press, Oslo, 1941.

**Campbell, John L. (1950)**: Gaelic in Scottish Education and Life, Past, Present, and Future. Second Edition, Revised and Extended. Saltire Society, Edinburgh, 1950.

Carmichael, Alexander (1899): Introduction. Carmina Gadelica, Vol. I, Edinburgh, 1899.

**Comhairle nan Sgoiltean Araich (1992-2005)**: *Aithisg na Bliadhna – Annual Report (several volumes 1992/1993 to 2004/2005)*. Inbhirnis (Inverness), 1992-2005.

**Comunn na Gàidhlig (1992):** *Plana Leasachaidh Deich Bliadhna airson na Gàidhlig ann an Iar Thuath Chataibh (A Ten Year Gaelic Development Plan for North & West Sutherland).* Buidheann Obrach Gàidhlig Iar Thuath Chataibh (North West Sutherland Gaelic Working Group). *Comunn na Gàidhlig, Ceann Loch Biorbhaidh* (Kinlochbervie), 1992.

**Comunn na Gàidhlig (1998-2002)**: Number of Pupils in Gaelic Medium Education in Scotland (Primary, Secondary and Nursery Classes) and Number of Pupils in Secondary Education Learning Gaelic (as Fluent Speakers or Learners) for School Years 1998-1999 to 2001/2002 Inclusively. Compiled by Gaelic Dept, University of Strathclyde, Jordanhill Campus. Inbhirnis (Inverness), 1998-2002.

Crofters Commission (1883): Minutes of Evidence and Report of the Crofters' Commission. 1883.

Dè tha dol? (1982-2006): Monthly Community Newspaper for Ardnamurchan and Moidart. Ath Tharracaill (Acharacle), Argyll, 1982-2006.

**Dixon, John H. (1886)**: *Gairloch and Guide to Loch Maree*. Co-operative Printing Company Limited. Edinburgh, 1886, reprinted in 1974 by Gairloch Parish Branch, Ross and Cromarty Heritage Society.

**Dorian, Nancy C. (1978)**: *East Sutherland Gaelic: The Dialect of the Brora, Golspie, and Embo Fishing Communities.* Dublin Institute for Advanced Studies, Dublin, 1978.

**Dorian, Nancy C. (1981)**: Language Death: The Life Cycle of a Scottish Gaelic Dialect. University of Pennsylvania Press, Philadelphia, 1981.



**Dorian, Nancy C. (1996)**: *Personal-pattern Variation in East Sutherland Gaelic*. In: Scottish Gaelic Studies, Vol. XVII, Special Volume: Feill-sgribhinn do Ruaraidh MacThomais (Festschrift for Professor D S Thompson), University of Aberdeen, 1996.

**Dunn, Catherine M. & A. G. Boyd Robertson (1989):** *Gaelic in Education*. In: Gillies, William (ed.): *Gaelic and Scotland – Alba agus a'Ghàidhlig*. Edinburgh University Press, Edinburgh, 1989.

**Duwe, Kurt (1977)**: *Die gälische Sprache im heutigen Schottland*. In: Europa Ethnica. Vol. 2/1977, Verlag Wilhelm Braumüller, Wien, 1977.

**Duwe, Kurt (1978)**: Sprache und Nationalbewegung im heutigen Wales. In: Europa Ethnica. Vol. 1/1978, Verlag Wilhelm Braumüller, Wien, 1978.

**Duwe, Kurt (1987)**: Beschränkte Kulturautonomie – ihre Möglichkeiten und Grenzen – aufgezeigt an den Erfahrungen in Schottland und Wales. In: Kurt Duwe (ed.) Regionalismus in Europa. Band 4 aus der Reihe: Demokratie, Ökologie, Föderalismus. Verlag Peter Lang, Frankfurt am Main Bern New York Paris, 1987.

**Duwe, Kurt (1987)**: Schottland: Die historische Entwicklung einer widersprüchlichen Nation. In: Kurt Duwe (ed.) Regionalismus in Europa. Band 4 aus der Reihe: Demokratie, Ökologie, Föderalismus. Verlag Peter Lang, Frankfurt am Main Bern New York Paris, 1987.

**Duwe, Kurt (1987)**: *Kulturelle Identität als Grundlage autonomistischer Strömungen*. In: Kurt Duwe (ed.) Regionalismus in Europa. Band 4 aus der Reihe: Demokratie, Ökologie, Föderalismus. Verlag Peter Lang, Frankfurt am Main Bern New York Paris, 1987.

**Duwe, Kurt (2003-2006)**: Gàidhlig (Scottish Gaelic) Local Studies. 27 volumes. Electronic publications: <u>http://www.linguae-celticae.org/GLS\_english.htm</u>. Wedel/Hamburg, 2003-2006.

**Duwe, Kurt (2005-2006)**: 1891 Gàidhlig (Scottish Gaelic) Local Profiles. Individual fact-sheets. Electronic publications: <u>http://www.linguae-celticae.org/GLP\_english.htm</u>. Wedel/Hamburg, 2005-2006. The profile cited in this report: <u>http://www.linguae-celticae.org/dateien/1891\_GLP\_091\_Stocanais.pdf</u>

Gaelic Society of Inverness (1888): Transactions of the Gaelic Society of Inverness, Vol. 15, 1888.

General Register Office, Edinburgh (1953-54): Census 1951. Report on the Fifteenth Census of Scotland. Vol. I. County Reports. Parts 7 (Argyll), 11 (Bute), 18 (Inverness), 26 (Perth & Kinross), 28 (Ross & Cromarty), 32 (Sutherland). Edinburgh, Her Majesty's Stationery Office (HMSO), 1953-1954.

General Register Office, Edinburgh (1954): Census 1951. Report on the Fifteenth Census of Scotland. Vol. III. General Volume. Population, Age, Sex and Conjugal Condition, Birthplace and Nationality, Gaelic-speaking Population and Housing (Houses, Households and Household Conveniences). Edinburgh, Her Majesty's Stationery Office (HMSO), 1954.

General Register Office, Edinburgh (1966): Census 1961 Scotland. Vol. VII. Gaelic, Edinburgh, Her Majesty's Stationery Office (HMSO), 1966.

General Register Office, Edinburgh (1966): Census 1961 Scotland. Gaelic, Supplementary Leaflet, Edinburgh, Her Majesty's Stationery Office (HMSO), 1966.

General Register Office, Edinburgh (1975): Census 1971 Gaelic Report. Her Majesty's Stationery Office, Edinburgh, 1975.

**General Register Office, Edinburgh (1975)**: Census 1971 Unpublished Tables. No.800 (Enumerated Population by those Speaking, Reading and Writing Gaelic, by Age and Sex for all Counties except Argyll, Inverness, Perth, Ross & Cromarty and Sutherland) and No. 801 (Enumerated Population by those Speaking, Reading and Writing Gaelic, by Age and Sex for Remaining Local Authority Areas in Perth County and Remaining County Council Electoral Divisions in the Counties of Argyll, Inverness, and Ross & Cromarty). Her Majesty's Stationery Office, Edinburgh, 1975.

**General Register Office, Edinburgh (1975)**: Index of Scottish Place Names from 1971 Census, with Location and Population (over 100 Persons) Scotland. Her Majesty's Stationery Office, Edinburgh, 1975.

General Register Office, Edinburgh (1976): Census 1971 Scotland. Report for Highland Region and Orkney, Shetland and Western Isles Islands Areas. Her Majesty's Stationery Office, Edinburgh, 1976.

General Register Office Scotland (1983): Census 1981 Gaelic Report. Edinburgh, Her Majesty's Stationery Office (HMSO), 1983.

**General Register Office Scotland (1983)**: Census 1981 Small Areas Statistics Table 40 (Output Areas and Civil Parishes), Highland, Western Isles, Argyll & Bute, Dumbarton, Perth & Kinross, and selected areas in North Ayrshire, Moray, and Kincardine & Deeside. Edinburgh, GROS, 1983.

**General Register Office Scotland (1994)**: 1991 Census – Cunntas-sluaigh 1991. Gaelic Language A'Ghàidhlig. Scotland Alba. Edinburgh, Her Majesty's Stationery Office (HMSO), 1994.

General Register Office Scotland (1994): 1991 Census – Cunntas-sluaigh 1991. Topic Monitor for Gaelic Language Scotland. Pàipear Comhairleachaidh Cuspaireil Gàidhlig Alba. Government Statistical Service, Edinburgh, 1994.

General Register Office Scotland (1994): Census 1991 Small Areas Statistics Table 67s (Output Areas, Civil Parishes, Electoral Wards). Highland, Western Isles, Argyll & Bute, Dumbarton, Perth & Kinross, and selected areas in North Ayrshire, Moray, and Kincardine & Deeside. Edinburgh, General Register Office Scotland, Edinburgh 1994.

**General Register Office Scotland (1994)**: 1991 Census. Monitors for Wards (Electoral Divisions) and Civil Parishes in Western Isles Islands Area, Highland Region, Tayside Region, Central Region and Strathclyde Region. (Five separate volumes). Government Statistical Service, Edinburgh, 1994.

General Register Office Scotland (1995): 1991 Census. Monitor for Inhabited Islands. Scotland. Government Statistical Service, Edinburgh, 1995.



General Register Office Scotland (2003): Census 2001 Small Areas Statistics Table 206 (Output Areas, Civil Parishes, Inhabited Islands); Univariate Table 12 (Output Areas, Civil Parishes), Key Statistics Table 6 (Output Areas, Civil Parishes, Inhabited Islands), Standard Table 206 (Statistical Wards), Theme Table T27 (Council Areas). General Register Office Scotland, Edinburgh, 2003.

**General Register Office Scotland (2003)**: Scottish Census Results OnLine (SCROL): Population Profiles (Information on Gaelic): Percentage of Total Population Speaking Gaelic – of Those Speaking Gaelic Percentage Born Outside Scotland. Information provided via <u>http://www.scrol.gov.uk</u>, General Register Office for Scotland, Edinburgh, 2003.

General Register Office Scotland (2005): Scotland's Census 2001 Gaelic Report. General Register Office Scotland, Edinburgh, 2005.

Gillies, William (1993): *Scottish Gaelic*. In: The Celtic Languages. Ball, Martin J. & James Fife (eds.). Routledge, New York, 1993.

**Grant, N. (1996)**: *Gaelic and Education in Scotland – Developments and Perspectives*. In: Scottish Gaelic Studies, Vol. XVII, Special Volume: Feill-sgribhinn do Ruaraidh MacThomais (Festschrift for Professor D S Thompson), University of Aberdeen, 1996.

**Highland Council (2006)**: *School Statistics 2000/2001 to 2005/2006: Pupils in Gaelic Medium Units.* Information provided via <u>http://www.highland.gov.uk</u>. Inverness, 2006.

Holmer, Nils M. (1938): *Studies in Argyllshire Gaelic*. Skrifter Utgivna av K. Humanistika Vetenskaps-Samfundet i Uppsala. Uppsala, 1938.

Holmer, Nils M. (1957): The Gaelic of Arran. Dublin Institute for Advanced Studies, Dublin, 1957.

Holmer, Nils M. (1962): The Gaelic of Kintyre. Dublin Institute for Advanced Studies, Dublin, 1962.

Hutchinson, Roger (2005): A Waxing Moon. The Modern Gaelic Revival. Mainstream Publishing Company (Edinburgh) Ltd., Edinburgh, 2005.

**James, Clive (1989)**: *What Future for Scottish Gaelic Speaking Communities?* Discussion Papers in Geolinguistics No. 14, Dept of Geography and Recreation Studies. Staffordshire Polytechnics, 1989.

James, Clive (1991): *Tiriodh agus Colla. A Social and Economic Geolinguistic Study.* Caeathro, Caernarfon, Cymru (Wales), 1991.

**Johnstone, Richard (1994)**: *The Impact of Current Developments to Support the Gaelic language – Review of Research.* CILT in collaboration with Scottish CILT, Stirling, 1994.

Johnstone, Richard, Wynne Harlen, Morag MacNeil, Bob Stradling & Graham Thorpe (1999): *The Attainment of Pupils Receiving Gaelic-medium Primary Education in Scotland.* Scottish CILT on behalf of the Scottish Executive Education Department, Stirling, 1999.

Kennedy, Michael (2002): *Gaelic Nova Scotia. An Economic, Cultural, and Social Impact Study.* Nova Scotia Museum. Curatorial Report No. 97. Halifax, Nova Scotia, Canada, 2002.



Macrow, Brenda G. (1953): Torridon Highlands. The Regional Books. Robert Hale Ltd., London, 1953.

MacDonald, Kenneth D. (1968): *The Gaelic Language, its Study and Development*. In: Thomson, Derrick S. and Ian Grimble (eds.): *The Future of the Highlands*. Routledge & Kegan Paul, London, 1968.

MacDonald, Sharon (1997): Reimagining Culture. Histories, Identities and the Gaelic Renaissance. Berg, Oxford New York, 1997.

MacKenzie, Hector L. (1978): *Gaelic in Kintyre*. Kintyre Magazine, Kintyre Antiquarian and Natural History Society, No. 31, Campbeltown, 1978.

MacKinnon, Kenneth K. (1974): The Lion's Tongue. Club Leabhar, Inbhirnis (Inverness), 1974.

**MacKinnon, Kenneth** (1977): *Language, Education & Social Processes in a Gaelic Community.* Routledge & Kegan Paul, London, Henley & Boston, 1977.

MacKinnon, Kenneth (1978): Gaelic in Scotland 1971: Some Sociological and Demographic Considerations of the Census Report for Gaelic. Hatfield Polytechnics, 1978.

**MacKinnon, Kenneth** (1984): 1981 Census. Gaelic in the Highland Region. An Comann Gaidhealach, 1984.

MacKinnon, Kenneth (1988): *Gaelic Language-maintenance and Viability in the Isle of Skye*. Hatfield Polytechnic, Hartford, 1988.

**MacKinnon, Kenneth** (1990): Language-maintenance and Viability in Gaelic-speaking Communities: Skye and the Western Isles in the 1981 Census. In: Scottish Gaelic Studies Vol. XVI, University of Aberdeen, 1990.

MacKinnon, Kenneth (1991): Gaelic: A Past & Future Prospect. Saltire Society. Edinburgh, 1991.

**MacKinnon, Kenneth** (1991): *The Gaelic Speech Community*. In: Alladina, Safder and Viv Edwards (eds.): Multilingualism in the British Isles: The Older Mother Tongues of Europe. Longman Linguistics Library, Longman. London and New York, 1991.

MacKinnon, Kenneth (1993): *Scottish Gaelic Today: Social History and Contemporary Status*. In: The Celtic Languages. Ball, Martin J. & James Fife (eds.). Routledge, New York, 1993.

**MacKinnon, Kenneth** (**1996**): *Social Class and Gaelic Language Abilities in the 1981 Census.* In: Scottish Gaelic Studies, Vol. XVII, Special Volume: Feill-sgribhinn do Ruaraidh MacThomais (Fest-schrift for Professor D S Thompson), University of Aberdeen, 1996.

**MacLeod, Donald J. (1976)**: *Gaelic in Public Life – A`Ghàidhlig am Beatha Fhollaiseach an t-Sluaigh.* In: Thomson, Derrick S. (ed.): *Gàidhlig ann an Albainn. Gaelic in Scotland.* Gairm, Glaschu (Glasgow), 1976. MacLeod, Donald J. (2003): An Historical Overview. In: Nicolson, Margaret and Matthew MacIver (eds.): Gaelic Medium Education. No. 10 of the Series on Policy and Practice in Education. Dunedin Academic Press, Edinburgh, 2003.

MacLeod, Finlay (1976): *Na Bun-sgoiltean - The Primary Schools*. In: Thomson, Derrick S. (ed.): *Gàidhlig ann an Albainn. Gaelic in Scotland*. Gairm, Glaschu (Glasgow), 1976.

**MacLeod, Murdo** (1976): A'Ghàidhlig anns na h-Àrd-sgoiltean – Gaelic in Secondary Schools. In: Thomson, Derrick S. (ed.): Gàidhlig ann an Albainn. Gaelic in Scotland. Gairm, Glaschu (Glasgow), 1976.

McLeod, Wilson (2001): *Gaelic in the New Scotland: Politics, Rhetoric and Public Discourse.* JEMIE Journal on Ethnopolitics and Minority Issues in Europe, Issue 02/2001. European Centre for Minority Issues (ECMI), Flensburg, Germany, 2001.

**McLeod, Wilson (2003):** *Gaelic Medium Education in the International Context.* In: Nicolson, Margaret and Matthew MacIver (eds.): Gaelic Medium Education. No. 10 of the Series on Policy and Practice in Education. Dunedin Academic Press, Edinburgh, 2003.

Mercer, John (1974): *Hebridean Islands. Colonsay, Gigha, Jura.* Blackie & Son Ltd. Glasgow and London, 1974.

Mitchell, Ian (1994): How the North's Linguistic Frontier was Re-drawn. West Highland Free Press, 1994.

**Murray, John and Catherine Morrison (1984)**: *Bilingual Primary Education in the Western Isles, Scotland.* Report of the Bilingual Education Project 1975-81. Acair, Stornoway, 1984.

**Murray, John (1989):** *Gaelic Education and the Gaelic Community*. In: Gillies, William (ed.): *Gaelic and Scotland – Alba agus a'Ghàidhlig*. Edinburgh University Press, Edinburgh, 1989.

Newton, Michael (1999): *Bho Chluaidh gu Calasraid* (From the Clyde to Callander). Acair, Steòrnabhagh (Stornoway), 1999.

Nicolson, Margaret & Matthew MacIver (2003): *Contexts and Futures*. In: Nicolson, Margaret and Matthew MacIver (eds.): Gaelic Medium Education. No. 10 of the Series on Policy and Practice in Education. Dunedin Academic Press, Edinburgh, 2003.

Nisbet, John (1963): *Bilingualism and the School.* In: Scottish Gaelic Studies Vol. X, Pt. 5, University of Aberdeen, 1963.

Nisbet, Jean (2003): *Managing Provision: The School Perspective*. In: Nicolson, Margaret and Matthew MacIver (eds.): Gaelic Medium Education. No. 10 of the Series on Policy and Practice in Education. Dunedin Academic Press, Edinburgh, 2003.

**Oban Times (1992-2006)**: *Weekly Community Newspaper* (covering the western Highlands and Islands of Scotland). Oban, Argyll, 1992-2006.

Roberton, Tim (2004): Moidart. Comann Eachdraidh Mùideart (Moidart Local History Group), 2004.

**Robertson, Boyd (2001):** *Regional Languages in Europe – Gaelic in Scotland.* In: Multilingualism Matters 118. The Other Languages of Europe. Demographic, Sociolinguistic and Educational Perspectives. Extra, Guus & Durk Gorter (eds.), Multilingual Matters Ltd., 2001.

**Scotland, Census Office (1883)**: *Ninth Decennial Census of the Population of Scotland, 1881. Vol. I. - Report.* Her Majesty's Stationery Office (HMSO), Edinburgh 1883.

**Scotland, Census Office (1883)**: Ninth Decennial Census of the Population of Scotland, 1881. Vol. I. -Table I. Scotland in Civil Counties and Parishes showing the Number of Families, Houses, Population, Persons Speaking Gaelic, and Rooms with Windows, in 1881 and Corresponding Particulars in 1871. Her Majesty's Stationery Office (HMSO), Edinburgh 1883.

**Scotland, Census Office (1883)**: Ninth Decennial Census of the Population of Scotland, 1881. Vol. I. -Table II. Scotland in Civil Counties with their Ecclesiastic Sub-divisions, showing the Number of Families, Houses, Population, Persons Speaking Gaelic, and Rooms with Windows, in 1881. Her Majesty's Stationery Office (HMSO), Edinburgh 1883.

**Scotland, Census Office** (1883): *Ninth Decennial Census of the Population of Scotland, 1881. Vol. I. -Table III. Scotland in Civil Counties, with their Town, Village, and Rural Groups, showing the Number of Families, Houses, Population, Persons Speaking Gaelic, and Rooms with Windows, in 1881 and Corresponding Population in 1871.* Her Majesty's Stationery Office (HMSO), Edinburgh 1883.

**Scotland, Census Office** (1883): *Ninth Decennial Census of the Population of Scotland, 1881. Vol. I. -Table IV. The Inhabited Islands of Scotland, showing the Number of Families, Houses, Population, Persons Speaking Gaelic, and Rooms with Windows in 1881, with the Corresponding Number of Persons in 1871.* Her Majesty's Stationery Office (HMSO), Edinburgh 1883.

**Scotland, Census Office (1883)**: Ninth Decennial Census of the Population of Scotland, 1881. Vol. I. -Table V. Parliamentary, Royal, and Police Burghs in Scotland showing the Number of Families, Houses, Population, Persons Speaking Gaelic, and Rooms with Windows; also the Parliamentary Districts of Burghs and Counties, with the Number of Electors on the Roll, and Members returned to Parliament in 188.. Her Majesty's Stationery Office (HMSO), Edinburgh 1883.

**Scotland, Census Office** (1883): *Ninth Decennial Census of the Population of Scotland, 1881. Vol. I. -Table VIII. Scotland in Registration Counties and Registration Districts, showing the Number of Families, Houses, Population, Persons Speaking Gaelic, and Rooms with Windows in 1881, and Corresponding Particulars in 1871.* Her Majesty's Stationery Office (HMSO), Edinburgh 1883.

**Scotland, Census Office (1883)**: Ninth Decennial Census of the Population of Scotland, 1881. Vol. I. -Table IX. Scotland in School Board Counties Districts, showing the Number of Families, Houses, Population, Persons Speaking Gaelic, and Rooms with Windows in 1881. Her Majesty's Stationery Office (HMSO), Edinburgh 1883.

**Scotland, Census Office (1892)**: Tenth Decennial Census of the Population of Scotland, 1891. Vol. II – Part I. Ages of the Population, Ages of the Children and Scholars, Civil or Conjugal Condition, Birth-places. Her Majesty's Stationery Office (HMSO), Edinburgh 1892.

**Scotland, Census Office (1893)**: Tenth Decennial Census of the Population of Scotland, 1891. Vol. I. – Table I. Scotland in Civil Counties and Parishes Showing the Number of Families, Houses, Population, Persons Speaking Gaelic, and Rooms with Windows in 1891, and Corresponding Particulars in 1881. Her Majesty's Stationery Office (HMSO), Edinburgh 1893.

**Scotland, Census Office (1893)**: Tenth Decennial Census of the Population of Scotland, 1891. Vol. I. – Table II. Scotland in Civil Counties with their Ecclesiastical Sub-divisions, Showing the Number of Families, Houses, Population, Persons Speaking Gaelic, and Rooms with Windows in 1891. Her Majesty's Stationery Office (HMSO), Edinburgh 1893.

**Scotland, Census Office (1893)**: Tenth Decennial Census of the Population of Scotland, 1891. Vol. I. – Part III. Scotland in Civil Counties with their Town, Village, and Rural Groups, Showing the Number of Families, Houses, Population, Persons Speaking Gaelic, and Rooms with Windows in 1891. Her Majesty's Stationery Office (HMSO), Edinburgh 1893.

**Scotland, Census Office (1893)**: Tenth Decennial Census of the Population of Scotland, 1891. Vol. I. – Table IV. The Inhabited Islands of Scotland Showing the Number of Families, Houses, Population, Persons Speaking Gaelic, and Rooms with Windows in 1891, with the Corresponding Number of Persons in 1881. Her Majesty's Stationery Office (HMSO), Edinburgh 1893.

**Scotland, Census Office (1893)**: Tenth Decennial Census of the Population of Scotland, 1891. Vol. I. – Part V. Parliamentary, Royal, and Police Burghs in Scotland Showing the Number of Families, Houses, Population, Persons Speaking Gaelic, and Rooms with Windows in 1891. Her Majesty's Stationery Office (HMSO), Edinburgh 1893.

**Scotland, Census Office (1893)**: Tenth Decennial Census of the Population of Scotland, 1891. Vol. I. – Table VIII. Scotland in Registration Counties and Registration Districts Showing the Number of Families, Houses, Population, Persons Speaking Gaelic, and Rooms with Windows in 1891 and Corresponding Particulars in 1881. Her Majesty's Stationery Office (HMSO), Edinburgh 1893.

**Scotland, Census Office (1893)**: Tenth Decennial Census of the Population of Scotland, 1891. Vol. I. – Table IX. Scotland in School Board Counties and Districts Showing the Number of Families, Houses, Population, Persons Speaking Gaelic, and Rooms with Windows in 1891. Her Majesty's Stationery Office (HMSO), Edinburgh 1893.

**Scotland, Census Office (1902)**: Eleventh Decennial Census of the Population of Scotland, 1901. Vol. I. – Table I. Scotland in Civil Counties and Parishes Showing the Number of Families, Houses, Population, Persons Speaking Gaelic, and Rooms with Windows in 1901, and Corresponding Particulars in 1891. His Majesty's Stationery Office (HMSO), Edinburgh 1902.

**Scotland, Census Office (1902)**: Eleventh Decennial Census of the Population of Scotland, 1901. Vol. I. – Table II. Scotland in Registration Counties and Registration Districts Showing the Number of Families, Houses, Population, Persons Speaking Gaelic, and Rooms with Windows in 1901, and Corresponding Particulars in 1891. His Majesty's Stationery Office (HMSO), Edinburgh 1902.



Scotland, Census Office (1902): Eleventh Decennial Census of the Population of Scotland, 1901. Vol. I. – Table III. Scotland in School Board Counties and Districts, Showing the Number of Families, Houses, Population, Persons Speaking Gaelic, and Rooms with Windows in 1901, with the Explanation of the Difference between the Civil and School Board Counties. His Majesty's Stationery Office (HMSO), Edinburgh 1902.

**Scotland, Census Office (1902)**: Eleventh Decennial Census of the Population of Scotland, 1901. Vol. I. – Table IV. Scotland in Civil Counties with their Ecclesiastical Sub-divisions, Showing the Number of Families, Houses, Population, Persons Speaking Gaelic, and Rooms with Windows in 1901. His Majesty's Stationery Office (HMSO), Edinburgh 1902.

**Scotland, Census Office (1902)**: Eleventh Decennial Census of the Population of Scotland, 1901. Vol. I. – Table VII. The Municipal and Police Burghs of Scotland Showing the Number of Families, Houses, Population, Persons Speaking Gaelic, and Rooms with Windows in 1901, with the Corresponding Number of Persons in 1891. His Majesty's Stationery Office (HMSO), Edinburgh 1902.

**Scotland, Census Office (1902)**: Eleventh Decennial Census of the Population of Scotland, 1901. Vol. I. – Table VIII. Municipal Wards of Burghs so Subdivided (Arranged Alphabetically), Showing the Number of Families, Houses, Population, Persons Speaking Gaelic, and Rooms with Windows in 1901. His Majesty's Stationery Office (HMSO), Edinburgh 1902.

**Scotland, Census Office (1902)**: Eleventh Decennial Census of the Population of Scotland, 1901. Vol. I. – Table IX. County Districts of Scotland with their Electoral Divisions, Showing the Number of Families, Houses, Population, Persons Speaking Gaelic, and Rooms with Windows in 1901. His Majesty's Stationery Office (HMSO), Edinburgh 1902.

**Scotland, Census Office (1902)**: Eleventh Decennial Census of the Population of Scotland, 1901. Vol. I. – Table X. Health Board Areas, Counties, Districts and Burghs of Scotland Showing the Number of Families, Houses, Population, Persons Speaking Gaelic, and Rooms with Windows in 1901. His Majesty's Stationery Office (HMSO), Edinburgh 1902.

**Scotland, Census Office (1902)**: Eleventh Decennial Census of the Population of Scotland, 1901. Vol. I. – Table XI. Scotland in Civil Counties with their Town, Village, and Rural Groups, Showing the Number of Families, Houses, Population, Persons Speaking Gaelic, and Rooms with Windows in 1901. His Majesty's Stationery Office (HMSO), Edinburgh 1902.

**Scotland, Census Office (1902)**: Eleventh Decennial Census of the Population of Scotland, 1901. Vol. I. – Table XII. The Inhabited Islands of Scotland Showing the Number of Families, Houses, Population, Persons Speaking Gaelic, and Rooms with Windows in 1901, with the Corresponding Number of Persons in 1891. His Majesty's Stationery Office (HMSO), Edinburgh 1902.

Scotland, Census Office (1912): Census of Scotland, 1911. Report on the Twelfth Decennial Census of Scotland. Vol. I. County Reports. Parts 5 (Aberdeen), 6 (Argyll), 8 (Banff), 10 (Bute), 11 (Caithness), 13 (Dumbarton), 16 (Elgin), 20 (Inverness), 26 (Nairn), 29 (Perth), 31 (Ross & Cromarty), 35 (Stirling) and 36 (Sutherland). His Majesty's Stationery Office (HMSO), Edinburgh 1912.

Scotland, Census Office (1912): Census of Scotland, 1911. Report on the Twelfth Decennial Census of Scotland. Vol. II. Populations, Ages and Conjugal Conditions, Birthplaces, Gaelic-speaking and Housing. His Majesty's Stationery Office (HMSO), Edinburgh 1912.

Scotland, Census Office (1921): Census of Scotland, 1921. Preliminary Report on the Thirteenth Decennial Census of Scotland. His Majesty's Stationery Office (HMSO), Edinburgh 1921.

Scotland, Census Office (1922): Census of Scotland, 1921. Report on the Thirteenth Decennial Census of Scotland. Vol. I. County Reports. Parts 6 (Argyll), 10 (Bute), 18 (Inverness), 28 (Perth), 30 (Ross & Cromarty), 35 (Sutherland). His Majesty's Stationery Office (HMSO), Edinburgh 1922.

Scotland, Census Office (1923): Census of Scotland, 1921. Report on the Thirteenth Decennial Census of Scotland. Vol. II. Populations, Ages and Conjugal Conditions, Birthplaces, Gaelic-speaking and Housing. His Majesty's Stationery Office (HMSO), Edinburgh 1923.

Scotland, Census Office (1932): Census of Scotland, 1931. Report on the Fourteenth Decennial Census of Scotland. Vol. I. County Reports. Parts 7 (Argyll), 11 (Bute), 12 (Caithness), 14 (Dumbarton), 23 (Moray, Nairn), 18 (Inverness), 26 (Perth, Kinross), 28 (Ross & Cromarty) and 32 (Sutherland). His Majesty's Stationery Office (HMSO), Edinburgh 1932.

Scotland, Census Office (1933): Census of Scotland, 1931. Report on the Fourteenth Decennial Census of Scotland. Vol. II. Populations, Ages and Conjugal Conditions, Birthplaces, Gaelic-speaking and Housing. His Majesty's Stationery Office (HMSO), Edinburgh 1933.

**Scottish Council for Research in Education** (1961): *Gaelic-speaking Children in Highland Schools*. University of London Press Ltd., London, 1961.

Scottish Office Education Department (1976): Educational Research 1976: A Register of Current Educational Research Projects. Her Majesty's Stationery Office (HMSO), Edinburgh, 1976.

Scottish Office Education Department (1994): Provision for Gaelic Education in Scotland. A Report by HM Inspectors of Schools, Edinburgh, 1994.

Smith, John A. (1968): *The Position of Gaelic and Gaelic Culture in Scottish Education*. In: Thomson, Derrick S. and Ian Grimble (eds.): *The Future of the Highlands*. Routledge & Kegan Paul, London, 1968.

Stephens, Meic (1976): Linguistic Minorities in Western Europe. Gwasg Gomer, Llandysul, 1976.

Stornoway Gazette (1992-2005): *Guth nan Eilean. Weekly Community Newspaper* (covering the Outer Hebrides). Stornoway, Isle of Lewis, 1992-2005.

The New Statistical Account of Scotland (1831-1845). 15 Volumes, Edinburgh, 1831-1845. Electronic version: <u>http://edina.ac.uk/stat-acc-scot/</u>

The Old Statistical Account of Scotland (1791-1799). 21 Volumes, Edinburgh, 1791-1799. Electronic version: <u>http://edina.ac.uk/stat-acc-scot/</u>



**Thomson, Derrick S. (1976)**: *Gaelic in Scotland: the Background – Gàidhlig an Albainn: Beagan Eachdraidh.* In: Tomson, Derrick S. (ed.): *Gàidhlig ann an Albainn. Gaelic in Scotland.* Gairm, Glaschu (Glasgow), 1976.

Thomson, Derrick S. (ed.) (1983): The Companion Guide to Gaelic Scotland. Blackwell, Oxford, 1983.

**University of Strathclyde** (1992-2005): *Pupil numbers in Gaelic-medium education and as Gaelic learners in secondary schools* (in numerous reports by Scottish Office, Scottish Executive, Highland Council, *Comunn na Gàidhlig*). Gaelic Dept, University of Strathclyde, Jordanhill Campus, 1992-2005.

Warrack, A. (1911): A Scots Dialect Dictionary. Chambers, 1991.

Watson, W. J. (1904): *Place Names of Ross and Cromarty*. Inverness, 1904 (published by Ross and Cromarty Heritage Society in 1974).

Watson, W. J. (1914): Bardachd Ghàidhlig – Gaelic Poetry 1550-1900. An Comunn Gaidhealach. Inverness, 1914.

West Highland Free Press (1982-2005): *Weekly community newspaper* (covering Western Isles, Skye, West Lochaber and Wester Ross). *An t-Ath Leathan* (Broadford), Isle of Skye, 1982-2005.

Withers, Charles W. J. (1984): Gaelic in Scotland 1698 – 1981. The Geographical History of a Language. John Donald Publishers Ltd., Edinburgh, 1984.

Withers, Charles W. J. (1989): On the Geography and Social History of Gaelic. In: Gillies, William (ed.): Gaelic and Scotland – Alba agus a'Ghàidhlig. Edinburgh University Press, Edinburgh, 1989.

Withers, Charles W. J. (1990): Gaelic-speaking in Urban Lowland Scotland: The Evidence of the 1891 Census. In: Scottish Gaelic Studies Vol. XVI, University of Aberdeen, 1990.



#### **III. Some Valuable Comments about Census Information**

The interpretation of census figures (derived statistics in particular) is not as straightforward as the pure numbers might suggest. The author has taken great pains to compare like with like and the calculated tables with greatest geographical detail and age group information as possible. But the differences of census questions, enumeration districts and information details between years are quite substantial. It is therefore very important to notice the following facts:

- 1. Questions on *Gàidhlig* have been raised in census enumerations in Scotland since 1881. In this first instance, however, it was asked whether the person "<u>speaks Gaelic habitually</u>" and the information was provided by the enumerator. From 1891 onwards this wording was changed into "<u>speaks Gaelic</u>" and the information was given by the head of the household. Accordingly direct comparison of the results of 1881 and later years is not possible.
- 2. Until 1971 it was asked whether the person "speaks Gaelic and English" or "speaks Gaelic but not English" (Gaelic only). Due to the simple necessity to survive in an English dominated society and the considerable impact of the school system in fact all Gàidhlig-speaking people were forced to become bilingual - with the notable exceptions of pre-school children and very old people. These "Gaelic only" persons did not, however, present those who had Gàidhlig as their natural and preferred language nor were they the only mother tongue speakers. This was already highlighted after the census 1911 by comments given by the then registrar general and the superintendent of statistics in the county report on Inverness (Census Office, Scotland, 1912): "When discussing the statistics of the Gaelic-speakers of Argyll we expressed an opinion that the reduction in the number of persons speaking Gaelic but unable to speak English should not be taken as a proof that the use of the language was being discontinued, and after making a similar study of statistics of the Gaelicspeakers of the islands of Inverness, we are in a position to repeat that opinion. One fact alone seems to justify such an expression, and that is that fully three-fourths of the children of less than school age, more than three but less than five, speak Gaelic exclusively. Such a condition seems possible only when Gaelic is the language habitually spoken in the homes, and this seems conclusive evidence of its wide and habitual use." Due to the ever increasing presence of English in the Gàidhlig community (mixed language marriages, in-migration of English only speakers, radio and television) more and more children under the age of 5 became bilingual and the census question proved to be irrelevant after the 2<sup>nd</sup> World War. Because of the very small numbers involved and the ambiguety of the question no census enumeration took place after 1971 on persons who spoke Gàidhlig but no English.
- 3. No data are available on persons speaking *Gàidhlig* outside Scotland in the rest of the United Kingdom. Census returns are, however, recorded in Canada where the *Gàidhlig* language survived as a community language in a few locations of the province of *Alba Nuadh* (Nova Scotia) well into the 1940s.
- 4. During Word War II no census was taken. Therefore no figures are available for 1941.
- 5. In 1971 the wording was changed from "<u>speaks Gaelic</u>" into "<u>is able to speak Gaelic</u>". This resulted in areas with low density of speakers in a substantial increase of *Gàidhlig*-speakers counted compared with 1961. These were essentially those who could speak *Gàidhlig* but did not have the opportunity to use it. In strongly *Gàidhlig-speaking* areas those who were able to speak *Gàidhlig* were also using the language. So in the islands and on the western seaboard the figures should have remained comparable with previous censuses.
- 6. In 1981 the population basis was changed from <u>persons present on census night</u> to <u>usually resident</u> <u>persons</u>. In the light of increased mobility of the population this change was inevitable.



- 7. From 1971 onwards additional questions were asked on the ability of people to read *Gàidhlig* or to write *Gàidhlig*.
- 8. In 2001 another question was introduced on the ability of a person to understand spoken *Gàidhlig*. This may have had an influence on some people with only a small command of the language to record themselves as being able to understand rather than able to speak the language. Without this choice some of them might have enlisted themselves or their children as *Gàidhlig-speaking* in order to be counted at all. This may explain the small decrease of speakers in the age group of 3 to 4 despite the strong efforts by the *cròileagan* movement in the preceding decade.
- 9. Additionally in 2001 for the first time all children under the age of 3 were recorded with their knowledge of *Gàidhlig*. In previous enumerations these children were not counted or (in 1891 and 1901) only a few children were enumerated in this age group. In many census publications percentages were calculated by using the enumerated *Gàidhlig-speaking* population (aged 3 years and over) on the basis of the total population. This led to slightly lower percentages than actually existed.
- 10. Census counts are not strictly exact. Apart from inevitable small enumeration errors the census authorities have introduced measures to keep returns anonymous. For example in 1971 figures in tables were rounded to the nearest 0 or 5. This fact represented a major obstacle in using small area statistics for further evaluation because of the small numbers involved. Comparable measures were taken in later censuses but with smaller overall "uncertainties" of +/- 1 in general.
- 11. All census material used and reproduced in this study is Crown Copyright. The use of this material in this study has been allowed under the licence no. C02W0003665.
- 12. Further information may be obtained by contacting the General Register Office for Scotland at <a href="http://www.gro-scotland.gov.uk">http://www.gro-scotland.gov.uk</a>.



## **IV. List of Census Output Areas with Numbers and Placenames**

The following list provides detailed information <u>on all postcode names</u> included in individual census output areas and shows the abbreviations/numbers defining output areas in census statistics between 1961 and 2001.

Census Output Areas in Na Hearadh – Part A							
		Area Codes					
Map No.	Census output area <sup>18</sup>	1961 1971	1981 1991	2001			
01	An t-Ob (Leverburgh), Easaigh, Ceileagraigh (Killegray) & Hiort (St. Kilda)	HS	56AD01 56AD02 56AD03 56AF15	60RJ000228			
02	Srannda, Borghasdal & Roghadal (Rodel)	HS	56AD01	60RJ000229			
03	An t-Ob (Leverburgh)	HS	56AD04	60RJ000193			
04	Taobh Tuath	HS	56AF03 56AD05	60RJ000038			
05	Fionnsabhagh, Cuidhtinis, Ceann a'Bhàigh, Aird Mhighe & Boirsearn	HS	56AF04A	60RJ000039			
06	Geocrab, Manais (Manish), Fleòideabhagh & Beacrabhaic	HC	56AF04B	60RJ000040			
07	Scarasta Mhòr, Horgabost, Na Buirgh & Tarasaigh	HS	56AF05 56AF06	60RJ000041			
08	Seilebost, Losgaintir & Horsacleit	HS	56AF07	60RJ000042			
09	Cliuthar, Leac a'Li, Stocainis, Caolas Stocainis, Liceasto, Grosa Cleit & Collam	HC	56AF08	60RJ000043			
10	Direcleit, Scadabhagh, Drinsiadair, Cadha, Greosabhagh, Miabhaig, Ceann Dibig & Plocrapol	HC	56AF09 56AF10	60RJ000044			
11	Caolas Scalpaigh, Urgha Beag, Carragraich, Reinigeadal & Oban	HN	56AF11	60RJ000045			
12	Aird Asaig, Bun Abhainn Eadarra, Màraig, Aird a'Mhulaidh, Scaladal & Bàgh Bhiogadail	HN	56AF12	60RJ000046			
13	Miabhaig, Abhainn Suidhe, Gobhaig, Cliasmol, Huisinis, Beitearsaig & An Scarp	HN	56AF13 56AF14	60RJ000195			
14	An Tairbeart (Tarbert)	HN	56AF01A	60RJ000201			

 Table A-1: List of locations within individual census output areas and official numbers for different census dates for Na Hearadh (Harris) – 1961-2001 – Part A

<sup>&</sup>lt;sup>18</sup> Placenames are given according to official information by the Ordnance Survey and used in modern maps. The placenames in the Outer Hebrides do have officially *Gàidhlig* names. "English" versions are only used in addition for major settlements. Therefore the old anglicised names are provided in table A-1 for a few prominent locations only.

	Census Output Areas in Na Hearadh – Part B						
MapCensus output areaArea Codes19611981200							
No.		1971	1991				
15	An Tairbeart (Tarbert)	HN	56AF01A	60RJ000202			
16	An Tairbeart an Ear	HN	56AF01B	60RJ000036			
17	An Tairbeart Siar & Leacainn	HN	56AF02	60RJ000037			
18	Scalpaigh bho Dheas	HC	56AE01	60RJ000035			
19	Scalpaigh Meadhonach	HC	56AE02	60RJ000199			
20	Scalpaigh bho Thuath	HC	56AE02	60RJ000200			

 Table A-2: List of locations within individual census output areas and official numbers for different census dates for Na Hearadh (Harris) – 1961-2001 – Part B

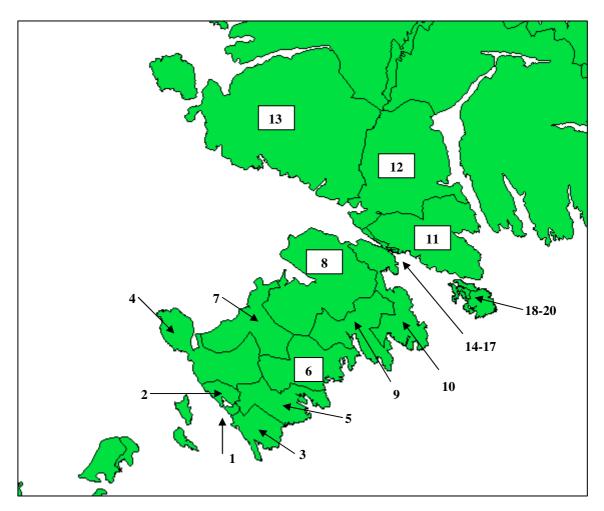


Fig. 10: Overview map of census output areas for *Na Hearadh* (Isle of Harris) - numbers are provided in tables A-1 and A-2<sup>19</sup>

<sup>&</sup>lt;sup>19</sup> Digital boundaries courtesy of Ordnance Survey as part of the Geography Products provided by GROS for the 2001 census

## V. List of Tables

#### REPORT

1	Number of Gàidhlig-speakers (aged 3 years and over) in Na Hearadh (Harris) and percent-	7
	age of total population speaking <i>Gàidhlig</i> during 1881-1931	
2	Number of persons speaking <i>Càidhlig</i> and all <i>Càidhlig</i> speakers as share of penulation in Ng	Q

- 2 Number of persons speaking *Gàidhlig* and all *Gàidhlig*-speakers as share of population in *Na* 8 *Hearadh* and nearby islands according to local census data from 1881 to 1901
- 3 Number of *Gàidhlig*-speakers (aged 3 years and over) in *Na Hearadh* (Harris) and percentage 9 of total population during 1951-2001
- 4 Persons able to read *Gàidhlig* and *Gàidhlig* readers as share of *Gàidhlig*-speakers (1971-2001) 11
- 5 Persons able to write *Gàidhlig* and *Gàidhlig* writers as share of *Gàidhlig*-speakers (1971-11 2001)
- 6 Knowledge of *Gàidhlig* in younger age groups in *Na Hearadh* (Harris) in 2001 and 1991 14
- 7 Number and percentage of persons with knowledge of *Gàidhlig* in selected age groups for primary school catchment areas according to the census 2001
- 8 Intergenerational viability and *Gàidhlig-speakers born in Scotland in Na Hearadh* (Harris) 17 compared with *Na h-Eileanan an Iar* (Western Isles) according to census data of 2001
- 9 Number of persons speaking *Gàidhlig* in 1881 and 1891 selected areas (county council elec- 19 toral divisions or inhabited islands) in *Na Hearadh*
- 10 Number of persons speaking *Gàidhlig* between 1901 and 1971 selected areas (civil parish, 20 census registration districts, electoral areas or inhabited islands) in *Na Hearadh*
- 11 Percentage of persons speaking *Gàidhlig* but no English (aged three years and over) for different age groups in island parishes of former Inverness-shire according to census data from 1891 to 1931
- 12 Number of persons speaking *Gàidhlig* and all *Gàidhlig*-speakers as share of population (aged 21 three years and over) for pre-1975 county council electoral divisions according to census data from 1961 to 2001 (*Beàrnaraigh* is included in *Na Hearadh Deas*)
- 13 Number and percentage of *Gàidhlig*-speakers for the census output areas in *Na Hearadh* 22 (Harris) between 1981 and 2001
- 14 *Gàidhlig-speakers in different age groups in Na Hearadh (Harris) from 1971 to 2001*
- 15 Intergenerational viability and *Gàidhlig*-speakers born in Scotland in *Na Hearadh* (Harris) 23 according to census data of 2001

#### ANNEXES

- A-1 List of locations within individual census output areas and official numbers for different cen- 37 sus dates for *Na Hearadh* (Harris) 1961-2001 Part A
- A-2 List of locations within individual census output areas and official numbers for different cen- 38 sus dates for *Na Hearadh* (Harris) 1961-2001 Part B



22

# **VI. List of Figures**

#### REPORT

1	Overview map of area under investigation	4
2	Gàidhlig-speakers (3 years and over) as percentage of total population between 1881 and	6
	2001 – civil parishes of Na Hearadh (Harris) and neighbouring Uibhist a Tuath (North Uist)	
3	Share of population speaking <i>Gàidhlig</i> and/or English in the study area according to census results in 1891, 1911 and 1931	9
4	Percentage of children able to speak, read or write <i>Gàidhlig</i> in different age groups in 1981 –	10
•	Na Hearadh (Harris)	10
5	Percentage of <i>Gàidhlig</i> -speakers in different age groups between 1971 and 2001 – Area of <i>Na</i>	11
	Hearadh (Harris)	
6	Persons able to read Gàidhlig as a percentage of Gàidhlig-speakers on Na Hearadh (Harris)	12
	in different age groups (1971-2001)	
7	Percentage of population able to understand or speak Gàidhlig and year of birth – area of Na	14
	Hearadh (Harris) according to Census 2001	
8	Share of population living in neighbourhoods (census output areas) with different intensity of	15
	language knowledge in Na Hearadh (Harris) according to Census 2001	
9	Share of primary school children attending Gàidhlig-medium classes on Uibhist a Tuath and	18
	Na Hearadh (September 1992 – September 2005)	
10	Overview map of census output areas for <i>Na Hearadh</i>	38

Overview map of census output areas for Na Hearadh 10

## **VII. List of Abbreviations**

There are a number of abbreviations used in the text which might not be known by every reader. Therefore this short list intends to facilitate better understanding:

CCED	County council electoral division
СР	Civil parish
CNSA	Comhairle nan Sgoiltean Araich: Gaelic playgroup association
Comhairle nan Eilean	Official name of the Western Isles Council, the local government body of
(CNE) – later:	the Outer Hebrides (with abbreviations)
Comhairle nan Eilean Siar	
(CNES)	
Cròileagan	Gaelic speaking playgroup
Fèis	Local art festival with normally some Gaelic courses
GLPS	"Gaelic Language for the Primary School": Course as introduction of
	Gaelic as second language
GME	Gàidhlig-medium education
GMU	<i>Gàidhlig</i> -medium unit: Class(es) with <i>Gàidhlig</i> -medium education but as
	part of an English medium school
GROS	General Register Office for Scotland
LVI	Language viability indicator
LCI	Language community indicator
Mòd	Gaelic language gathering (conversation, song and music) comparable to
	the Welsh Eisteddfod
n/a	Information is not available
OA	(Census) output area: the smallest enumeration unit on which census data
	are available
P1	Primary school year 1
P2	Primary school year 2
S1	Secondary school year 1
S2	Secondary school year 2
Sgoil Araich	Gaelic speaking nursery school
Sràdagan	Gaelic speaking clubs for primary school children



# Index of the Gàidhlig (Scottish Gaelic) Local Studies

		1 <sup>st</sup> Edition	2 <sup>nd</sup> Edition
Vol. 01	Àird nam Murchan & Loch Abar an Iar	October 2003	August 2005
V 01. U 1	(Ardnamurchan & West Lochaber)	October 2003	August 2005
Vol. 02	Eilean Bharraigh	November 2003	September 2005
V 01. 02	(Isle of Barra)	November 2003	September 2005
Vol. 03	Uibhist a Deas & Beinn a'Bhaoghla	December 2003	November 2005
v 01. 05	(South Uist & Benbecula)	Determoer 2003	November 2005
Vol. 04	Iar Thuath Chataibh	January 2004	November 2005
V 01. 04	(North-West Sutherland)	January 2004	November 2005
Vol. 05	Uibhist a Tuath	January 2004	December 2005
v 01. 05	(North Uist)	January 2004	Determoer 2003
Vol. 06	Na Hearadh	February 2004	January 2006
v 01. 00	(Harris)	1 columny 2004	January 2000
Vol. 07	Eilean Leodhais: Na Lochan	March 2004	
v 01. 07	(Isle of Lewis: Lochs)	March 2004	-
Vol. 08	Eilean Leodhais: Uig & Carlabhagh	April 2004	
v 01. 00	(Isle of Lewis: Uig & Carloway)	April 2004	
Vol. 09	Taobh Siar Rois: Loch Bhraoin & Geàrrloch	June 2004	_
V 01. 07	(Wester Ross: Lochbroom & Gairloch)	June 2004	
Vol. 10	Taobh Siar Rois: A'Chomraich, Loch Carrann & Loch Aillse	July 2004	_
v 01. 10	(Wester Ross: Applecross, Lochcarron & Lochalsh)	July 2004	
Vol. 11	An t-Eilean Sgitheanach: Trondairnis, Diùirinis & Minginis	July 2004	_
v 01. 11	(Isle of Skye: Trotternish, Duirinish & Minginish)	5 di j 200 i	
Vol. 12	An t-Eilean Sgitheanach: Port Righ, An Srath & Slèite	August 2004	-
	(Isle of Skye: Portree, Strath & Sleat)	Tugust 2001	
Vol. 13	Eilean Leòdhais: An Taobh Siar & Nis	April 2004	-
	(Isle of Lewis: Westside & Ness)		
Vol. 14	Eilean Leòdhais: Am Bac & An Rubha	May 2004	-
	(Isle of Lewis: Back & Point)		
Vol. 15	Eilean Leòdhais: Steòrnabhagh	May 2004	-
	(Isle of Lewis: Stornoway)	•	
Vol. 16	Ile, Diùra & Colbhasa	August 2004	-
	(Islay, Jura & Colonsay)	-	
Vol. 17	Gleann Comhann, Lios Mòr & Àird Chatain	September 2004	-
	(Glencoe, Lismore & Ardchattan)		
Vol. 18	An t-Oban & Latharna a Deas	October 2004	-
	(Oban & South Lorn)		
Vol. 19	An Gearasdan & Loch Abar an Ear	October 2004	-
	(Fort William & East Lochaber)		
Vol. 20	Muile, Tiriodh & Colla	July 2004	-
	(Mull, Tiree & Coll)		
Vol. 21	Bàideanach, Srath Spè, Nàrann & Bràighean Mhàrr	December 2004	-
	(Badenoch, Strathspey, Nairn & Braes of Mar)		
Vol. 22	Cataibh an Ear & Gallaibh	April 2005	-
	(East Sutherland & Caithness)		
Vol. 23	Inbhirnis & Loch Nis	May 2005	-
	(Inverness & Loch Ness)	Nr. 1.2007	
Vol. 24	Taobh Sear Rois (Easter Ross)	March 2005	-
Vol. 25	Dal Riada & Cinn Tìre (Mid Argyll & Kintyre)	June 2005	-
Vol. 26	Comhal, Siorrachd Bhòid & Dùn Breatainn	June 2005	-
	(Cowal, County of Bute & Dumbarton)		
Vol. 27	Siorrachd Pheairt & Sruighlea	August 2005	-
	(Perthshire & Stirling)		

