

Executive Summary

This publication is part of a series dealing with local communities which were predominantly Gaelicspeaking at the end of the 19^{th} century. Based mainly (but not exclusively) on local population census information the reports strive to examine the state of the language through the ages from 1881 until today. The most relevant information is gathered comprehensively for the smallest geographical unit possible and provided area by area – a very useful reference for people with interest in their own community. Furthermore the impact of recent developments in education (namely teaching in Gaelic medium and Gaelic as a second language) is analysed for primary school catchments.

The report does not only cover the traditional "Highland" districts of Badenoch and Nairn, but it also describes the situation in a *terra incognita* of Gaelic speech: The north-eastern fringe. Right until the First World War it was common place to hear Gaelic on the streets of Grantown-on-Spey, Tomintoul and even Braemar in Aberdeenshire. Equally unknown in many circles is the fact that the last "native speaker" of Aberdeenshire Gaelic died as late as the early 1980s. In Badenoch Gaelic still survived as a community language until the Second World War. Today the language is still being held up in the area by a very small number of speakers. Newtonmore in western Badenoch and Nairn are the only communities where Gaelic still show some flickering light with Gaelic-medium nursery and primary school education in local schools. Essentially arrived at rock bottom ironically the situation of Gaelic can only improve in this district.

© 2011 Text Copyright Kurt C. Duwe. All rights reserved except private and non-commercial use. Any other use has to be cleared by the author Kurt C. Duwe, Jägerstr. 120a, 21079 Hamburg, Germany (<u>duwe@linguae-celticae.de</u>) and it may also fall under restrictions of the Crown Copyright of census data. Individual reports may be downloaded from the Linguae Celticae website: http://www.linguae-celticae.org/GLS_english.htm.

¹ Original census data shown or used were supplied and/or published by the General Register Office for Scotland. The use of this material in this study is permitted under Licence No. C02W0003665. Crown Copyright of census data is acknowledged.

Foreword to the Series

Since 1881 every decennial population census in Scotland included a question about the "Gaelic-speaking" population. Despite some difficulty in interpreting this data (what really means to tick a box being able to speak Gaelic) this long-term data set holds a wealth of sociological and historical information. It highlights the circumstances in which people speaking this Celtic language have lived and still live today. In most cases this data has been used only either for very problem-specific sociolinguistic studies or they were the basis of regional or Scotland wide analysis. However, it proved very difficult for people who were interested in their own local area to have a comprehensive overview of the number and distribution of Gaelic-speaking people right on their doorstep. This series is planned to cover all regions of Scotland where Scottish Gaelic (*A'Ghàidhlig* to be correct in its own words) was still spoken by a substantial part of the population at the start of the 20th century. Accordingly besides the main "Highland counties" of Sutherland, Ross & Cromarty, Inverness and Argyll the fringe areas of Bute (including the Isle of Arran), western Caithness, Nairn, North Dunbartonshire and more particularly Highland Perthshire will be covered. It is hoped that these small reports will be of interest not only to science people but also to those who have to cope with opinions like "Gaelic was never spoken here" in their own local community.

Foreword to the Second Edition

Almost two years have passed since the publication of the first volume of this series. In the meantime a lot of "new" material has surfaced which merits to be publicised to a wider audience. In addition two years are sometimes a very long time when looking at the actual state of a dynamic process: the reanimation of Scottish Gaelic in a number of places. Therefore a second edition of the series is now being elaborated. Hopefully it will prove to be as popular as its predecessor.

Important note: Although this text is written in the modern lingua franca for the purpose of maximum readership the object has to take its rightful place. Therefore *Gàidhlig* place-names or expressions are preferred and the so-called English version is mentioned in brackets where appropriate. For those unfamiliar with the language: Every Gaelic expression is written in *italics* and the other place-names are mainly examples of anglicisation efforts of early cartographers.

Acknowledgements

The author is indebted to many organisations which have been very kind in providing information about the subject. I am very grateful for this active encouragement. Very special thanks go of course to the General Register Office for Scotland for the opportunity to use the census material in this study. The team at the Demographic Dissemination Branch has been very supportive – Mrs. Anne Blackwood should be mentioned here especially. Crown Copyright on the census data is acknowledged gratefully. Very worthwhile was also the relentless assistance of Mrs. Melissa Barlow of the University of Texas and Mrs. Liz Mackie of the University of Aberdeen who both proved to be very successful in unearthing rare material of more than a century ago. And last but not least thank is also due to the many individuals with whom I spent endless hours of discussion witnessing true Highland hospitality. *Tapadh leibh a huile duine!*

Wedel, An Dàmhar 2003 Hamburg, An t-Sultain 2005

Kurt C. Duwe



Table of Contents

Executive Summary	1
Foreword to the Series	2
Foreword to the Second Edition	2
Acknowledgements	2
Table of Contents	3
Introduction	4
1 The Historical Background	5
1.1From Victorian times until the Second World War (Census 1881-1931)1.1.1Bàideanach (Badenoch)1.1.2Nàrann (Nairn)1.1.3Moireabh (Moray)1.1.4Siorrachd Bhanbh (Banffshire)1.1.5Siorrachd Obar Dheathain (Aberdeenshire)	7 9 12 14 17 19
1.2Developments in the late 20th century (Census 1951–2001)1.2.1Bàideanach, Nàrainn & Srath Spé (Badenoch, Nairn & Strathspey)1.2.2Moireabh, Banbh & Siorrachd Obar Dheathain (Moray, Banff & Aberdeenshire)	21 21 22
1.3 Development of literacy in Gàidhlig between 1971 and 2001	23
2 The Situation of 2001 in Focus	24
2.1 General overview: Gàidhlig language capabilities in 2001	24
2.2 Children with knowledge of Gàidhlig in school catchments	26
3 Future Perspectives	28
I. Supplementary Tables	29
II. Literature and Data Sources	43
III. Some Valuable Comments about Census Information	54
IV. List of Census Output Areas with Numbers and Placenames	56
V. List of Tables	60
VI. List of Figures	62
VII. List of Abbreviations	63
Index of the Gàidhlig (Scottish Gaelic) Local Studies	64



Introduction

The North East Grampians with their straths and glens of Spey, Dee and Findhorn are the object of this study. Quite a number of county boundaries meet here on the hilltops of the Cairngorms in a sort of transition country between *Gàidhlig* and Doric tradition. Until 1974 the counties of Nairn, Moray, Banff, Aberdeen and Inverness all had their share of these Highland parishes. The population is concentrated in a few towns and villages in the lower parts of the straths with *An Aghaidh Mhòr* (Aviemore), *Inbhir Nàrainn* (Nairn) and *Baile Grannda* (Grantown-on-Spey) being the most important ones. Occupations today are mainly related to agriculture, whisky distilling and, of course, tourism.

Without doubt the most famous son of this area has been James Macpherson, the "father" of the Ossianic legends and tales. Traditionally *Gàidhlig* speaking this district experienced a dramatic decline of the language during the last century. Whereas in the 19th century *Gàidhlig* was still the main vernacular in *Bàideanach* (Badenoch) and could be heard frequently in *Inbhir Nàrainn* (Nairn) and even *Bràigh Mhàrr* (Braemar), the language today is confined to a few enthusiasts and a small bunch of fortunate *Gàidhlig* medium pupils. This report strives to explain how this development came about and where (if any) reasons for hope of language revival exist today.

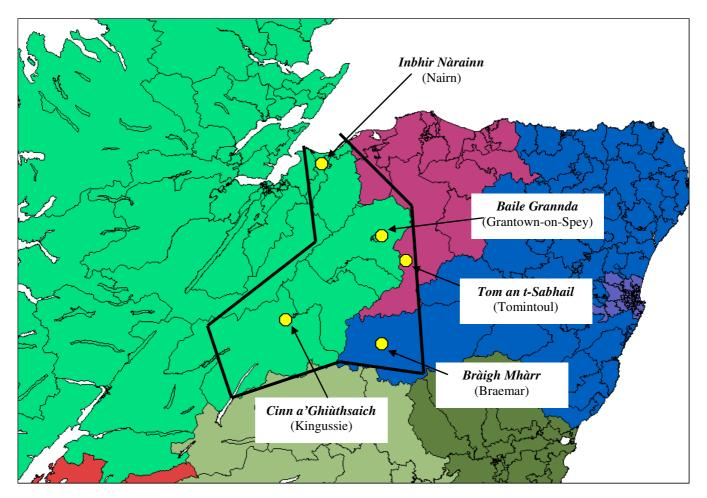


Fig. 1: Overview map of the investigation areas²

² Digital boundaries courtesy of Ordnance Survey as part of the Geography Products by GROS for the 2001 census.



1 The Historical Background

According to Withers (1984) *Gàidhlig* probably ceased to be commonly spoken in the east-central and coastal stretches of Aberdeenshire "some time between 1500 and 1600". Later the "language frontier" in north-eastern Scotland remained rather static; *Gàidhlig* only marginally giving ground to Doric speech in the lower stretches of Deeside and Strathspey. The scarce information sources from this period are mainly of ecclesiastic origin. Around 1650 still *Gàidhlig* speaking priests were called for in Morayshire places like *Cnoc Cheannachd* (Knockando), *Ràthais* (Rothes) or *Both Sheirm* (Boharm) because a substantial proportion of the people spoke only *Gàidhlig*. In 1705 the Synod of Aberdeen recognised even the parishes of *Mòrthlach* (Mortlach), *Srath Deathain* (Strathdon) and *A'Chabrach* (Cabrach) as *Gàidhlig*-speaking. At the same time *Gleann Buichead* (Glenbuchat) was mentioned in church records as location where the language was widely used (Withers, 1984). Considered as thoroughly *Gàidhlig*-speaking were parishes like *Nàrann* (Nairn), *Inbhir Athfhionn* (Inveravon) and even *Gleann Clàbha* (Glen Clova) in Angus (The General Assembly Committee for the Highland Libraries, 1705-08).

At the end of the 18th century the Old Statistical Account of Scotland (1791-99) provided a nationwide overview of the situation when parish priests gave their (often prejudiced) opinion about their flock and parish. These parish accounts nevertheless documented some sort of language boundary. The report on *Aodann na Coille* (Edinkillie) in Moray for example mentions: "*In the lower part of the parish, the Scotch dialect of the English language is only spoken; but, in the upper part, the Gaelic is still much in use.*" About neighbouring *Cnoc Cheannachd* (Knockando) the account reckons that "*the Gaelic was generally spoken here until about 50 years ago.*" Circumstances in the glens of Aberdeenshire did show the traditional language retreating further and further: "*...in the upper parts of the parishes of Tulloch and Glengairn ... some of the language spoken is English, or rather broad Scotch, excepting in Curgarff. The people there, especially in the upper part of that district, speak also a kind of Gaelic; but that language among them is much on the decline."* The language in parishes like *Caladar* (Cawdor) and *Bràigh Mhàrr* (Braemar), however, did still appear in a very healthy state in this period.

Some years earlier reports had been produced on behalf of the General Assembly Committee on the state of religion and education in the Highlands and Islands (Walker, 1808). A very remarkable result was the estimation of *Gàidhlig*-speaking parts of the population in Scottish counties about 1765: These were given for Aberdeen at 7.6 %, Banff at 9.7 %, Moray at 23.0 % and Nairn at 50.4 %. These estimations were very rough figures and have to be taken with a substantial pinch of salt. However, they underline that *Gàidhlig* still had a foothold in Scotlands North-East at the time.

Half a century later conditions for survival were even more precarious in the more marginal *Gàidhlig* communities. A rough definition of the "language boundary" then might be as follows: The "Celtic side" included the western half of *Nàrainn*, the whole parish of *Caladar*, the southern half of *Àird Chlach*, the western half of *Aodann na Coille*, the entire parishes of *Crombail* and *Cill Mhìcheil*, the uppermost part of *Srath Deathain* and the areas of *Gleann Garthain* and *Bràigh Mhàrr*.

The New Statistical Account of Scotland (1834-42) reported for the parish of *Cill Mhicheil* (Kirkmichael) in Banffshire: "*The language generally spoken is the Gaelic, but it has decreased very considerably within the last forty years. There is not an individual between twelve and forty years who cannot speak English. They all read English, and there are many of the rising generation who cannot speak Gaelic.*" Some additional hints about the linguistic division in nearby parishes were given by the descriptions about *Crombail* ("*Gaelic is the language generally spoken by the great body of the common people, particularly the old; but almost the whole population, young and old, speak and understand the English language. Indeed, in the lower part of the parish, English is preferred, from its proximity to Inveravon and Knockando, where no Gaelic is spoken.*") and Inbhir Athfhionn ("Towards the borders of Kirkmichael and Cromdale, Gaelic is spoken by a few; but it is fast dying out, and the number who either speak or understand it, is becoming smaller every year"). Further



downstream the situation was also not favourable like in *Dalais* (Dallas): "Not many years ago, the Gaelic language was spoken by the whole people of the parish, and most of the places still retain Gaelic names. There are not, however, now above twelve persons in the parish who understand that language." In neighbouring Cnoc Cheannachd (Knockando) things were similar: "Not very long ago, the Gaelic tongue was spoken in the parish. There are now, however, not above a dozen individuals who understand it, and not the half of these natives."

The state of *Gàidhlig* in rural *Siorrachd Nàrainn* (Nairnshire) seemed to be only slightly more comfortable. *Caladar* (Cawdor) was described as forming "the extreme limit of the Gaelic district in this direction, there being nothing but English spoken beyond its eastern boundary." In the adjacent parish of *Àird Chlach* (Ardclach) the language boundary was still existing along the well-known lines: "The language now generally spoken is English; but in the upper or southern district of the parish they continue to speak the native Gaelic, though, within the last forty years, it has been gradually losing ground ...".

In the area covered by this report – especially in *Bàideanach* - there were of course still strongholds of *Gàidhlig* where it was used as local vernacular by almost everyone – except nobility and schoolmasters of course. The parish priest of *Lagan* (Laggan) documented the widely belief of superiority held by the monolingual upper class: "*The language of the people is Gaelic; but many understand English, which is always spoken by the better sort of people.*"

Accordingly at the time of the first Gaelic census enumerations in 1881 the "bilingual corridor" ran from the town of *Inbhir Nàrainn* (Nairn) south-eastwards towards the upland village of *Tom an t-Sabhail* (Tomintoul) in Banffshire, then via *Bràigh Mhàrr* (Braemar) in Aberdeenshire to *Gleann Sìth* (Glen Shee) in Perthshire. This report then is concerned with the north-eastern *Gaidhealtachd* of *Bàideanach* (Badenoch), *Nàrann* (Nairn) and some neighbouring parishes in the counties of Moray, Banff and Aberdeen. Within a century the language was destined to total collapse in this area as fig. 2 illustrates clearly.

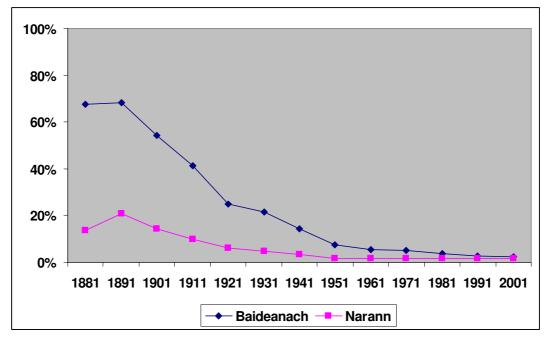


Fig. 2: *Gàidhlig*-speakers (aged 3 years and over) as percentage of total population between 1881 and 2001 in *Bàideanach* (Badenoch) in comparison with *Nàrann* (Nairn)³

³ There was no census taken in 1941 because of World War II – values are therefore interpolated between 1931 and 1951.



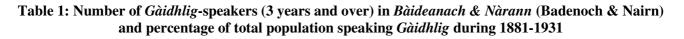
1.1 From Victorian times until the Second World War (Census 1881-1931)

Apart from Gaels in *Bàideanach* most of the *Gàidhlig*-speakers in the area were already beyond their prime age at the turn of the 19th century. Just a few children were fortunate enough to learn the language of their forebears as a mother tongue.

There were of course large geographical variations of the strength of *Gàidhlig* and these were documented in great detail in the early census results of 1881, 1891, 1901 and 1911. The first census questions in 1881 were concerned with those who were "habitually" speaking *Gàidhlig* and more than a third of the population of *Bàideanach* and *Nàrann* were still reported as using the language intensively. The vast majority of speakers was bilingual. A mere hundred were reported to speak "only" *Gàidhlig* in 1891 (tables 25-31). Until 1931 the number of speakers was to dwindle to just below 2,000 people in *Bàideanach* and *Nàrann* (see table 1).

In the neighbouring parishes of *Srath Spé* and the glens of *Am Monadh Ruadh* (Cairngorm Mountains) the language was vanishing even faster. Although widely considered as staunch Doric heartlands the counties of Moray (then called Elginshire), Banffshire and Aberdeenshire still boasted some *Gàidhlig* communities in their westernmost parts in the Grampian Mountains. Several districts around *Baile Grannda* (Grantown-on-Spey), *Tom an t-Sabhail* (Tomintoul) and *Bràigh Mhàrr* (Braemar) still had respectable *Gàidhlig*-speaking communities at the end of the 19th century. Largely ignored by the county administrations in Elgin, Banff and Aberdeen a few local folks still withstood the trend and stubbornly refused being assimilated in the culture of "Gods own Country". The following subchapters describe the local conditions in the five counties concerned in more detail.

Bàideanach & Nàrann ⁴											
Subject \ Census 1881 1891 1901 1911 1921 1931											
Gàidhlig-speakers (3 years +)	5,883	6,654	4,990	3,808	2,516	1,867					
% of total population	36.1 %	41.1 %	31.1 %	23.4 %	15.1 %	12.4 %					



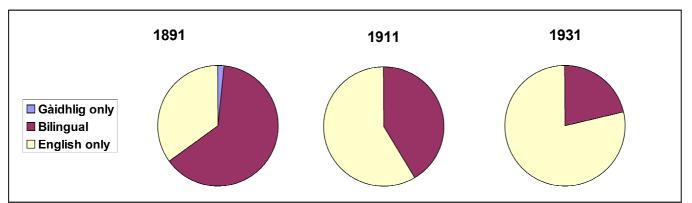


Fig. 3: Share of population speaking *Gàidhlig* and/or English in *Bàideanach* according to census results in 1891, 1911 and 1931

⁴ For the purpose of historic continuity only areas in the former counties of Inverness and Nairn are considered in this table. There are no local census data available for individual parts of Morayshire, Banffshire and Aberdeenshire for the period 1921-1971.



Number of persor western					kers in		
Area ⁵	All per	sons spe	aking G	Monolingual share of all <i>Gàidhlig</i> -speakers ⁷			
	1881	1891	1901	1911	1891	1901	1911
Baile a'Ghobhainn & Cluanaidh		131	107	96	2	_	_
(Balgown & Cluny)		70.1%	69.0%	66.7%	1.5%		
Garbhghaisg & An Lagan		106	69	47	4	2	1
(Gergask & Laggan)		82.2%	76.7%	58.8%	3.8%	2.9%	2.1%
Garbh Beag & Creathadh		73	56	38	10	3	_
(Garvabeg & Crathie)		86.9%	94.9%	62.3%	13.7%	5.4%	
Obar Ardair & Loch an Lagain	810	121	101	97	1	2	2
(Aberarder & Loch Laggan)	88.3%	82.9%	80.8%	71.3%	0.8%	2.0%	2.1%
Beinn Eallair & Ceann Locha		37	58	49	_	_	_
(Ben Alder & Kinloch)		69.8%	95.1%	69.0%			
Breacachaidh & Druim a'Ghaisg		107	83	69	3	1	_
(Breakachy & Drumgask)		77.0%	69.2%	63.9%	2.8%	1.2%	
Dail Chuinnidh & Druim Uachdar		131	97	74	6	1	-
(Dalwhinnie & Drumochter)		70.1%	50.8%	31.8%	4.6%	1.0%	
Cinn a'Ghiuthsaich	301	399	401	403	5	2	_
(Kingussie)	46.7%	53.9%	41.4%	34.4%	1.3%	0.5%	
Bail' Ùr an t-Slèibh	254	267	324	301	2	_	1
(Newtonmore)	83.0%	73.4%	67.8%	46.7%	0.7%		0.3%
Gleann Beannchar & Gleann Gòineig		148	111	75	_	_	_
(Glen Banchor & Glen Gynack)		80.4%	74.0%	55.6%			
Eadrais & Fothairis	489	91	67	36	1	_	_
(Ettridge & Phoness)	76.5%	70.5%	63.8%	43.9%	1.1%		
Gleann Tromaidh & Ruadhainn		73	52	41	2	_	_
(Glen Tromie & Ruthven)		64.6%	49.1%	46.6%	2.7%		
Druim a'Ghiuthsaich & Sgìre Innis		191	133	110	2	1	1
(Drumguish & Insh)	379	85.7%	77.8%	65.1%	1.0%	0.8%	0.9%
Gleann Fhèisidh	83.3%	245	151	114	1	1	_
(Glen Feshie)		74.0%	66.5%	56.7%	0.4%	0.7%	
Dail Radaidh & Lann a'Bhuilg		76	70	48	_	_	_
(Dalraddy & Lynwilg)	_	64.4%	54.7%	44.9%			
Dail a'Phùir & Ceann na Creige	452	97	117	104	5	1	1
(Dalifours & Kincraig)	69.6%	51.1%	57.6%	36.6%	5.2%	0.9%	1.0%
Baile Bhile & Lainn a'Chait		90	41	26	3	_	_
(Balavil & Lynchat)		70.3%	48.2%	27.7%	3.3%		
Inbhir Dhrùidh & Dr. na Cuingleum		107	64	40	1	1	_
(Inverdruie & Coylumbridge)	221	79.9%	68.1%	31.7%	0.9%	1.6%	
An Dùn & Loch an Eilein	75.4%	99	63	47	7	_	_
(Doune & Loch an Eilein)		75.0%	55.8%	40.2%	7.1%		

 Table 2: Number of persons speaking Gàidhlig and all Gàidhlig-speakers as share of population in western parts of Baideanach (Badenoch) between 1881 and 1911



⁵ Enumeration division or village.

 $^{^{6}}$ Percentages of *Gàidhlig*-speakers above 50 % are denoted in bold figures.

⁷ Percentages of monolingual *Gàidhlig*-speakers above 10 % are denoted in bold figures.

1.1.1 Bàideanach (Badenoch)

The upper straths and glens of **Bàideanach** were of course as strongly Gàidhlig as most of the Highlands in those days (see table 2). Remote Lagan reported the highest percentage with 88.3 % "habitual" Gàidhlig-speakers in 1881 but then all rural parts of the district had respectable figures, too. Albhaidh (Alvie) and Obar Neithich (Abernethy) had two-thirds of their population speaking the language in 1891. Even in villages like Bail' Ùr an t-Slèibh (Newtonmore) Gàidhlig was still predominant. The only exception from this rule was the small town of Cinn a'Ghiùthsaich (Kingussie) where English monoglots were already in the majority around 1901.

Gàidhlig monolingualism on the other hand was a minor issue in the area at the end of the 19th century and mainly confined to elderly people. In 1891 just 105 persons were returned as "speaking Gaelic only" in *Bàideanach*. In completely *Gàidhlig* speaking households the old generation sometimes returned to their mother tongue. Such family situation swiftly died out because almost all children were raised as English monoglots "to get on in life". Eventually no "Gaelic only" return was reported in *Bàideanach* during the 1931 census.

Generally *Gàidhlig* was still in a healthy state in the area in 1891. Intergenerational transmission appeared successful especially in the more western parishes. Analysis of original census forms enables a look at the birthplace of enumerated *Gàidhlig* speakers. Focussing on the civil parish of *Lagan* (Laggan) census returns (table 3) saw also many locally born children as *Gàidhlig* speakers. Thus the vast majority of speakers of the language was not "imported" from somewhere else. This fact was by the way also revealed by looking at census returns in eastern parts of *Bàideanach*.

Birthplace by civil parish or county	Number of <i>Gàidhlig</i> speakers by age enumerated in the civil parish of <i>Lagan</i> in 1891								
	Total	3-4	5-9	10-14	15-24	25-44	45-64	65+	
Lagan	373	11	51	64	62	88	55	42	
Cinn a'Ghiuthsaich & Sgire Innis	80	-	3	11	21	26	15	4	
Siorrachd Inbhirnis (a'chuid eile)	116	1	1	6	20	44	34	10	
Siorrachd Pheairt	28	-	3	-	8	7	10	-	
Rois & Chrombaidh	15	-	-	-	2	5	4	4	
Earra-Ghaidheal	13	-	2	-	2	4	4	1	
Àiteachan eile	28	-	-	3	6	12	7	-	

Table 3: Gàidhlig speakers by age and birthplace – census returns from enumeration divisions⁸ in the civilparish of Lagan (Laggan) in 1891

Further east at *Sgiath Churr & Drochaid Thulnain* on the left bank of the *Uisge Spè* (River Spey) the picture was slightly different from *Lagan* in 1891. The main settlement of this area was the hamlet of *Sgiath Churr* (Skye of Curr). The remaining population lived rather scattered around the district in a handful of farms and crofting dwellings like *Achadh na h-Annaid* (Achnahannet).

The analysis of individual census returns revealed (Duwe, 2006)⁹: "Although situated at the eastern language boundary the district was still mainly Gàidhlig speaking in 1891. English monolingualism was only prominent in the age groups below 15 years – in the remaining generations four out of five persons spoke Gàidhlig at that time. There were no "Gaelic only" speakers around on the other hand. The language was strongest in the

⁹ After a period of 100 years information provided on the original census forms is publicly available. At the time of writing this is already the case for census returns of 1881, 1891, 1901 and 1911.



⁸ Registration district of Laggan (seven enumeration divisions).

hamlet of Drochaid Thulnain (Dulnain Bridge) with 84.8 % of the usually resident population still speaking the traditional language. In original census report terms the district had a population of 437 persons of all ages. 216 enumerated inhabitants spoke "Gaelic and English" leading to an "official" share of Gàidhlig speakers of 49.4%. This was a substantial under-estimate of 8.3 % compared with the realistic figures taking into account only the usually resident population!"

Number of persor eastern p	-	-			kers in			
Area ¹⁰		sons spea			Monolingual share of all <i>Gàidhlig</i> -speakers ¹²			
	1881	1891	1901	1911	1891	1901	1911	
Coit a'Ghartain & Deisear		237	167	131	24	1	_	
(Boat of Garten & Deshar)		60.2%	48.0%	39.5%	10.1%	0.6%		
An Aghaidh Mhòr		230	171	108	9	2	1	
(Aviemore)	917	63.4%	46.8%	25.9%	3.9%	1.2%	0.9%	
Daothal	66.9%	314	208	141	6	3	_	
(Duthil)		49.4%	50.2%	43.9%	2.0%	1.5%		
Drochaid Churra		213	132	96	5	_	_	
(Carrbridge)		63.6%	43.6%	34.9%	2.3%			
Drochaid Thulnain & Sgiath Churr		188	116		_	1	_	
(Dulnain Bridge & Skye of Curr)	215	49.5%	41.7%	92		0.9%		
Achadh na h-Annaid & Mucrach	48.6%	28	36	25.9%	_	1	_	
(Auchnahannet & Muckrach)		49.1%	37.5%			2.9%		
Obair Neithich		237	198	176	3	_	_	
(Nethy Bridge)		49.1%	44.0%	37.4%	1.3%			
Ruigh a'Bhaic & Blàr Gorm		195	132	90	1	_	_	
(Revack & Blairgorm)		68.4%	49.1%	42.5%	0.5%			
Gleann Bhruthainn & Br. Obair N.	780	127	77	46	2	1	_	
(Glenbrown & Braes of Abernethy)	51.0%	63.2%	38.5%	24.2%	1.6%	1.3%		
Muilinn Gairbheach & Loch Gàrtain		100	75	34	4	_	_	
(Mullingaroch & Loch Garten)		75.8%	70.1%	33.7%	4.0%			
Cinn Chàrdainn & Tulach		182	165	140	5	2	_	
(Kincardine & Tulloch)		71.9%	65.2%	55.1%	2.7%	1.2%		

Table 4: Number of persons speaking Gàidhlig and all Gàidhlig-speakers as share of population in easternparts of Baideanach (Badenoch) between 1881 and 1911

Even in the easternmost parts of *Bàideanach*, however, percentages of language knowledge remained high – notably around *Loch Gàrtain* (Loch Garten) and *Daothal* (Duthil). The gradient in *Gàidhlig* speaking percentage from West to East was due to an ageing speaker community in the parishes near the county boundary. In figures 4 and 5 the age profiles of the *Gàidhlig* speaking populations of *Lagan* (Laggan) and *Sgiath Churr* (Skye of Curr) underline this fact.



¹⁰ Enumeration division or village.

¹¹ Percentages of *Gàidhlig*-speakers above 50 % are denoted in bold figures.

¹² Percentages of monolingual *Gàidhlig*-speakers above 10 % are denoted in bold figures.

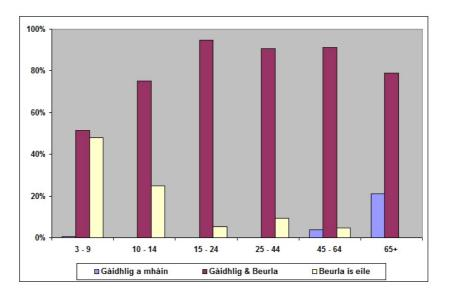


Fig. 4: Age profile in *Lagan* (Laggan) in 1891: Share of population speaking (1) *Gàidhlig*, (2) *Gàidhlig* & English, or (3) no *Gàidhlig* at all

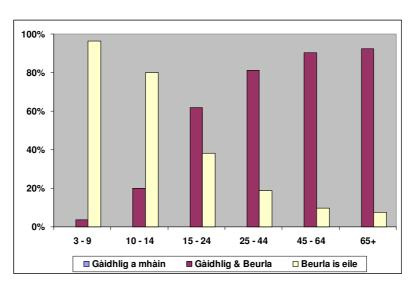


Fig. 5: Age profile in *Sgiath Churr* (Skye of Curr) in 1891: Share of population speaking (1) *Gàidhlig*, (2) *Gàidhlig* & English, or (3) no *Gàidhlig* at all

Gradually the local language retreated, however, with the fastest erosion taking place in the villages and townships of the eastern parishes. The parish of *Daothal & Ràta Mhurchais* (Duthil & Rothiemurchus) lost its *Gàidhlig* speaking majority in 1901. Eventually the western parish of *Lagan* (Laggan) was the last area in *Bàideanach* where *Gàidhlig*-speaking became a minority issue. This occurred in 1921. Ten years later the last census before World War II saw 36.4 % of the population of this remote parish able to speak the local tongue (table 24).



1.1.2 Nàrann (Nairn)

Further east the flat and fertile land of *Nàrann* (Nairn) had already seen its *Gàidhlig* tradition weakened before the first census information on *Gàidhlig*-speaking was collected. Tradition has it that "*Gaelic is spoken on the western banks of the River Nairn, English on the eastern* …" This statement may have had some merits a few decades before the 1881 census date. But notably roughly a third of inhabitants still spoke *Gàidhlig* in 1891 (see table 6) – especially in the western parishes of *Nàrann* bordering Inverness-shire. Nonetheless many local *Gàidhlig*-speakers were elderly and the demographic time bomb was ticking.

Birthplace by civil parish or county	Number of <i>Gàidhlig</i> speakers by age enumerated in rural parts of <i>Siorrachd Nàrainn</i> in 1891									
	Total	3-4	5-9	10-14	15-24	25-44	45-64	65+		
Crothaigh (Nàrann)	43	-	1	2	6	14	13	7		
Caladar	158	-	4	4	12	44	54	40		
Àird Chlach	98	-	1	-	5	30	33	29		
Nàrainn	68	-	-	2	9	17	24	16		
Allt Eireann	11	1	2	2	1	1	2	2		
Crothaigh & Dail Chrois (Inbhirnis)	74	-	1	1	16	25	25	6		
Siorrachd Inbhirnis (a'chuid eile)	447	-	3	7	51	157	144	85		
Siorrachd Mhoireibh	21	-	1	1	1	8	8	2		
Siorrachd Rois & Chrombaidh	235	-	1	3	40	83	84	24		
Àiteachan eile	48	1	1	-	4	18	20	4		

Table 5: Gàidhlig speakers by age and birthplace – census returns from enumeration divisions¹³ in the rural parts of Siorrachd Nàrainn (Nairnshire) in 1891

Those speakers were not exclusively migrants from "traditional" highland communities further west. A closer look at census returns from the rural parts of the county in 1891 reveals that a substantial number of speakers was of local origin (table 5). With the exception of *Allt Èireann* (Auldearn) every parish boasted significant numbers of locally born *Gàidhlig* speakers.

In 1891 local details (table 6) include high proportions of *Gàidhlig* speakers around *Canntra* (41.9 %), *Cluanais* (39.9 %) and *Cill Ràthaig* (38.9 %). On the other hand very interesting is the almost total absence of the language in the Fishertown part of *Inbhir Nàrainn*.

Some "corrected" 1891 details about two local areas in the south and west of the county are cited below (Duwe, 2006): "At this time intergenerational language transmission of the Gàidhlig language had almost come to a halt in the district of Flionais (Fleenas) and Cnoc an Eòrna (Knockaneorn). Whereas still a majority of residents beyond the age of 25 spoke the language almost none of the younger folk spoke the tongue of their ancestors. On the other hand Gàidhlig was still overwhelmingly spoken among the elderly. Geographically the strength of the language was rather diverse. The highest percentages were recorded in the tiny settlements around Beannchar & Na Bothachan (Banchor & Boath) and Cnoc an Eòrna & Tom Lòin (Knockaneorn & Tomloan) with a 40 % share of Gàidhlig speakers." – "The language had apparently declined in use since the 1870s as the age structure of the Gàidhlig speaking community suggests. It is quite clear that Caladar (Cawdor) had been a genuine part of the Gàidhlig speaking world as also locally born people were returned as speaking the traditional language as well as English. Gàidhlig was less strong in the village (26.6%) than in some other locations nearby like Baile nan Coitear & Baile an Todhair (Cotterton & Ballintore) where 64.3% still spoke the language."

¹³ Registration districts of Cawdor (6 enumeration divisions), Ardclach (6 enumeration divisions), Auldearn (5 enumeration divisions, Croy & Dalcross (enumeration divisions no. 1 and no. 2) and Nairn (enumeration divisions no. 13 and no. 14). Thus figures represent all parts of the county apart from the town of *Inbhir Nàrainn* (Nairn) itself.



Number of per district	sons and pe ts of <i>Siorracl</i>	-			kers in		
Area ¹⁴	All per	sons spe	aking <i>Gà</i>	Monolingual share of all <i>Gàidhlig-</i> speakers			
	1881	1891	1901	1911	1891	1901	1911
Inbhir Nàrainn (Baile Beag) ¹⁶		450	361	277	4	_	_
(Nairn (Small Burgh))		15.1%	11.2%	7.6%	0.9%		
Baile nan Iasgairean		57	14	18	_	_	_
(Fishertown)	300	5.6%	1.3%	2.3%			
Baile Bhlàir	7.2%	113	100	31	1	3	_
(Balblair)		29.2%	25.6%	13.5%	0.3%	1.5%	
Ach' Rèidh		60	44	21	_	_	_
(Achareidh)		24.0%	11.3%	8.1%			
Cill Droma		88	59	75	_	_	_
(Kildrummie)	270	30.3%	18.6%	19.5%			
Geadais	22.4%	89	74	51	_	_	_
(Geddes)		31.7%	24.0%	15.5%			
Cill Ràthaig		140	98	62	3	4	_
(Kilravock)	212	38.9%	33.8%	19.8%	2.2%	4.3%	
Canntra	33.4%	125	77	45	3	1	_
(Cantray)		41.9%	30.3%	31.3%	2.5%	1.3%	
Caladar		77	83	72	_	1	_
(Cawdor)		21.0%	22.4%	19.7%		1.2%	
A'Bhraclaich	239	112	50	32	1	_	_
(Brackla)	22.3%	32.3%	15.7%	6.4%	0.9%		
Cluanais		125	80	55	_	_	1
(Clunas)		39.9%	30.5%	25.3%			1.8%
Àird Chlach		72	44	22	_	_	_
(Ardclach)		19.1%	20.6%	11.3%			
Gleann Fùirneis	199	49	25	23	1	1	_
(Glenferness)	17.8%	14.9%	11.3%	9.3%	2.1%	4.2%	
Allt Mhìgeil		106	72	43	_	_	_
(Meikle Burn)		37.2%	21.4%	13.5%			
Allt Èireann	44	67	39	37	1	1	_
(Auldearn Village)	12.1%	18.4%	12.1%	11.3%	1.5%	2.5%	
Muighnis & Bràghaid	16	78	117	69	_	1	_
(Moyness & Brodie)	1.7%	8.2%	12.4%	7.5%		0.9%	

Table 6: Number of persons speaking Gàidhlig and all Gàidhlig-speakers as share of population in districtsof Siorrachd Nàrainn (Nairnshire) between 1881 and 1911

In 1911 in *Siorrachd Nàrainn* (Nairnshire) only 27 out of a total of 929 *Gàidhlig*-speakers were younger than 20 years. Even in those days, however, not all *Gàidhlig*-speakers in the county were immigrants from stronger *Gàidhlig*-speaking areas. Quoting official census reports: "Of those so returned (in Nairnshire) at this census, all except three were born in Scotland – 156 being born in the County of Nairn; 410 in the County of Inverness; and 263 in the County of Ross and Cromarty.....". Naturally enough most of these local-



¹⁴ Enumeration division, burgh or village.

¹⁵ Percentages of *Gàidhlig*-speakers above 50 % are denoted in bold figures.

¹⁶ Burgh apart from enumeration divisions no. 1 and no. 2 (Fishertown).

ly born *Gàidhlig*-speakers would have come from places like *Caladar* (Cawdor) or *Crothaigh* (Croy). In 1911 in Scotland as a whole 514 speakers were counted who were born in the county.

From 1921 onwards census information about the county unfortunately is rather scarce. No local detail about *Gàidhlig*-speakers is available about areas beyond the "traditional" Highland counties. County-wide figures are nonetheless revealing. The fate of the language, however, was predictable – without any official support and encouragement the number of *Gàidhlig*-speakers in the county fell sharply with 537 speakers (6.1 %) enumerated in 1921. Just 14 of those speakers were under 20 years of age.

In 1931 only 410 (5.2 %) were recorded in Siorrachd Nàrainn. In Scotland the number of speakers born in the county also decreased with 304 counted in 1921 and 194 in 1931. It is easy to contemplate that "native" speakers had disappeared shortly after Word War II.

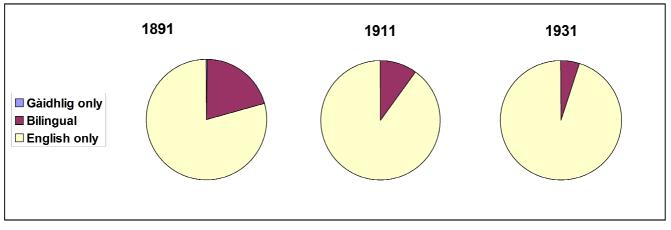


Fig. 6: Share of population speaking *Gàidhlig* and/or English in *Nàrann* according to census results in 1891, 1911 and 1931

1.1.3 *Moireabh* (Moray)

The county of Moray is not generally associated with the *Gàidhlig* language and culture although in former times inhabitants of parishes as far east as *Cnoc Cheannachd* (Knockando) and *Dalais* (Dallas) had been declared as *Gàidhlig* speakers. Nonetheless at the end of the 19th century a considerable number of native speakers lived within the boundaries of the county - especially in the Speyside town of *Baile Grannda* (Grantown-on-Spey) and its neighbouring rural parishes of *Crombail* (Cromdale) and *Àbhaidh* (Advie). In 1891 for example the majority of enumerated *Gàidhlig* speakers were native speakers in the rural parts of this Speyside region (see table 8).

Of course the strongholds of the language were to be found in places like *Druim Ghiuthais & An Damhath* (Druimgush & Dava) and *Inbhir Ailein & Lìon Mòr* (Inverallan & Lynemore) on the county boundaries with Inverness and Nairn. But even in the parishes of *Dìg & A'Mhòigh* (Dyke & Moy) and *Aodann na Coille* (Edinkillie) a few hamlets had respective percentages of *Gàidhlig* speakers (see table 7). In other places like *Dalais* (Dallas) and *Forrais* (Forres) most speakers originated from outside the county, however. Therefore it can be stated with some certainty that the "Gaelic speaking area" in the county was almost exclusively confined to the parish of *Inbhir Ailein, Crombail & Àbhaidh* (Inverallan, Cromdale and Advie) in 1891. Of course the language retreated further in the coming decades but even in 1911 some places had still more than 30 % *Gàidhlig* speakers counted in the census.



Number of perso western part							
Area ¹⁷	All per	sons spe	Monolingual share of all <i>Gàidhlig-</i> speakers				
	1881	1891	1901	1911	1891	1901	1911
Baile Grannda	183	468	338	159	4	_	_
(Grantown-on-Spey)	13.3%	32.9%	21.6%	11.7%	0.9%		
Druim Ghiuthais & An Damhath		142	80	68	_	_	_
(Druimgush & Dava)		46.0%	32.4%	33.8%			
Goirtean & Creagan	158	89	59	51	_	_	_
(Gorton & Creggan)	23.2%	35.9%	33.3%	21.2%			
Inbhir Ailein & Lìon Mòr	_	34	64	31	_	_	_
(Inverallan & Lynemore)		59.7%	28.7%	16.7%			
Baranachd Chrombail an Iar		62	34	18	1	_	_
(Barony of Cromdale West)		36.7%	17.7%	12.0%	1.6%		
Baranachd Chrombail an Ear	_	40	63	31	1	_	
(Barony of Cromdale East)		21.6%	27.4%	15.3%	2.6%		
Àbhaidh: Dail a'Mhàigh		27	28	12		_	
(Advie: Dalvey)	310	11.6%	11.6%	5.8%	_		
Àbhaidh: Gleann Tulchan	27.1%	32	19	9		_	_
(Advie: Glentulchan)		32.7%	24.1%	9.3%			
Achadh nan Arbha: Dail a'Phùir		50	36	25		_	_
(Achnarrow: Delliefure)		35.5%	30.0%	23.1%			
Achadh nan Arbha: An Doire Roid		89	63	37	1	_	_
(Achnarrow: Derraid)		46.6%	34.1%	27.6%	1.1%		
Dìg & A'Mhòigh (Tuath)		40	48	37	_	_	_
(Dyke & Moy (North))		7.8%	7.6%	5.9%			
Logaidh Bochanaidh & Taranaich	53	27	14	9	_	_	_
(Logiebuchany & Darnaway)	4.1%	17.2%	10.2%	7.1%			
Bràighean Mhòigh		26	19	11	_	_	_
(Braes of Moy)		10.7%	6.8%	4.1%			
Bràigh Mhoireibh		32	17	12	_	_	_
(Braemoray)	28	43.8%	32.7%	30.0%			
Aodann na Coille an Ear	2.4%	86	74	52	-	_	_
(Edinkillie East)		9.5%	9.1%	6.9%			
Dalais an Ear		7	4	2	_	_	_
(Dallas East)	5	1.8%	1.2%	0.7%			
Dalais an Iar	0.6%	22	21	17	_	_	1
(Dallas West)		4.6%	5.1%	4.5%			5.9%
Forrais	73	252	229	196	1	_	_
(Forres)	1.8%	6.3%	5.3%	4.4%	0.4%		
Forrais Dùthaich	3	62	47	16	_	1	_
(Forres Landward)	0.4%	7.5%	5.1%	3.1%		1.3%	

 Table 7: Number of persons speaking Gàidhlig and all Gàidhlig-speakers as share of population in western parts of Siorrachd Mhoireabh (Morayshire) between 1881 and 1911



¹⁷ Ecclesiastic parish, enumeration division or village.

¹⁸ Percentages of *Gàidhlig*-speakers above 50 % are denoted in bold figures.

Birthplace by civil parish or county	Number of <i>Gàidhlig</i> speakers by age enumerated in <i>Crombail</i> , Àbhaidh & Inbhir Ailein in 1891									
	Total	3-4	5-9	10-14	15-24	25-44	45-64	65+		
Crombail, Àbhaidh & Inbhir Ailein	326	-	6	7	42	103	117	51		
Siorrachd Mhoireibh (A'chuid eile)	5	-	-	1	1	-	1	2		
Siorrachd Inbhirnis	146	-	3	1	20	48	44	30		
Siorrachd Bhanbh	10	-	-	-	1	4	1	4		
Siorrachd Rois & Chrombaidh	18	-	-	-	1	11	4	2		
Siorrachd Nàrainn	9	-	-	-	-	1	1	7		
Àiteachan eile	16	-	-	-	1	6	3	6		

Table 8: Gàidhlig speakers by age and birthplace – census returns from rural enumeration divisions¹⁹ in the civil parish of Crombail, Àbhaidh & Inbhir Ailein (Cromdale, Advie & Inverallan) in 1891

As mentioned at some other occasion census results were underestimating the real strength of the language in census reports. Omitting children below the age of 3 and visitors statistics can provide an even more precise insight into the conditions of *Gàidhlig* in individual communities. Therefore also here some "corrected" 1891 details about an area around *An Doire Roid* (Derraid) are cited below (Duwe, 2006): "*The district investigated is situated in the middle reaches of Uisge Spè* (*River Spey*) on the outskirts of *Baile Grannda* (*Grantown-on-Spey*) in the south-western corner of the old county of Siorrachd Mhoireibh (Morayshire). People in those days were mainly engaged in activities related to farming. The inhabitants lived in a scattered patchwork of tiny groups of houses and farms. At this time the language was still in use by the majority of the usually resident population. English monolingualism was only dominant among children at or below school age. On the other hand nearly everyone beyond the age of 44 spoke the traditional tongue. Language knowledge was more common among women than men. Gàidhlig was spoken by the majority of locally born persons. There was even a number of speakers reported among those born outside the Gaidhealtachd. Gàidhlig presence was most strongly in the hillside settlements around An Doire Roid (Derraid) and Achadh an Arbha (Auchnarrow) where almost two thirds of the local folk spoke the language in 1891. There was one monolingual Gàidhlig speaker registered in the area: A 84 year old deaf annuitant in Creag Dubh (Craigdhu). She was born locally".

Also interesting regarding Siorrachd Mhoireibh (Moray- or Elginshire) is the official 1911 census report stating a.o.: "Of those enumerated in the County, and who are more than two years of age, 1214 were returned as able to speak Gaelic. Of them only 17 were less than 20 years of age, and all except one, a woman of over 85 and who was born in the County of Ross and Cromarty, were stated to be able to speak English as well as Gaelic. Of the Gaelic speakers, 470 were born in Inverness, 280 in Ross and Cromarty, 287 in the County of Elgin itself, and 45 in Sutherland. Five of those returned as speaking Gaelic are of Irish birth". In 1911 in Scotland as a whole 870 speakers were counted who were born in the county.

From 1921 onwards countywide figures are available, only. Later on the number of *Gàidhlig*-speakers in the county fell sharply with 812 speakers (2.0 %) enumerated in 1921. Among them was found only a tiny number of 10 speakers below the age of 20. In 1931 just 533 (1.3 %) were recorded in *Siorrachd Mhoireibh*. Speakers born in the county also decreased with 510 counted in 1921 and 308 in 1931 for Scotland as a whole.

¹⁹ Registration districts of Cromdale & Advie (all 6 enumeration divisions) and Inverallan (enumeration divisions no. 1 and no. 2). Thus figures represent the rural parts of the parish and do not comprise persons living in *Baile Grannda* (Grantown-on-Spey).



1.1.4 Siorrachd Bhanbh (Banffshire)

It is also not well known that *Gàidhlig* was spoken in parts of this county well into the 20th century. Geographically speaking this was the parish of *Cille Mhìcheil* (Kirkmichael) in the south-westernmost corner of the county including the village of *Tom an t-Sabhail* (Tomintoul). However, 1891 census results did show that the language had almost totally vanished in the parishes of *Inbhir Athfhinn* (Inveravon) and *Gleann Lìobhait* (Glenlivet) which had been formerly associated with the language (see table 10).

Birthplace by civil parish or county	Number of <i>Gàidhlig</i> speakers by age enumerated in the civil parish of <i>Cill Mhìcheil</i> in 1891									
	Total	3-4	5-9	10-14	15-24	25-44	45-64	65+		
Cill Mhìcheil	159	-	-	-	5	18	79	57		
Siorrachd Bhanbh (A'chuid eile)	10	-	-	-	-	1	5	4		
Siorrachd Inbhirnis	50	-	-	-	4	10	17	19		
Siorrachd Mhoireibh	8	-	-	-	1	1	3	3		
Àiteachan eile	21	-	-	-	3	6	8	4		

Table 9: Gàidhlig speakers by age and birthplace – census returns from enumeration divisions²⁰ in the civil parish of Cille Mhicheil (Kirkmichael) in 1891

Analysis of the original census forms of 1891 revealed that the majority of *Gàidhlig* speakers were born locally (table 9) in the parish of *Cille Mhìcheil* (Kirkmichael). The truth was also that no person below the age of 15 was found to speak the traditional language. The fate of *Gàidhlig* in this part of Scotland was clear to see. Circumstances in the village and the neighbouring glens were rather similar. Some "corrected" 1891 details (Duwe, 2006) are outlined here for two locations in the parish:

- 1. **Tom an t-Sabhail (Tomintoul):**"The Gàidhlig language was still spoken by almost one quarter of the usually resident population of the district (the village of Tomintoul). However, the language community was already heavily biased towards older generations. There was only an elderly woman who did not speak English. English monolingual persons held the majority among residents below the age of 45. Accordingly the Gàidhlig language had seized to be transmitted from parents to their children around the 1850s. The language had been of course traditionally used in the village as 25 % of those born in the parish were also Gàidhlig speaking."
- 2. Srath Athfhinn (Strath Avon): "The human settlements consisted of scattered farm houses and crofts on both banks of the middle course of Abhainn Athfhinn (River Avon). More than a third of the usually resident population still spoke Gàidhlig. Only a 66 years old woman was returned as speaking "Gaelic only". She was married to a local crofter and water bailiff. Her birthplace, however, was located on An t-Eilean Sgitheanach (Isle of Skye). The language was spoken by the majority of all persons older than 45. Accordingly it can be assumed that intergenerational language transmission had seized in this district roughly in the 1850s. On the other hand no school aged children were returned as speaking Gàidhlig. Gàidhlig -speakers were most prominent in the dwellings of Sròn a'Charbhaigh (Stroncharvie) and Tom Breac (Tombreck) with over 57 % of inhabitants speaking the traditional language."

The census results of 1901 and 1911 underlined the trend of continuing decline with only a few places reporting more than 10 % of *Gàidhlig* speakers in 1911 (table 10). *Dail nam Bò & Innis Ruaraidh* (Dalnabo & Inchrory) reported 19.0 % as a maximum result.

²⁰ Registration districts of Kirkmichael (all 6 enumeration divisions) and Tomintoul (all 4 enumeration divisions).



Number of person south-western p							
Area ²¹	All per	rsons spe	eaking G	Monolingual share of all <i>Gàidhlig-</i> speakers			
	1881	1891	1901	1911	1891	1901	1911
<i>Tom an t-Sabhail</i> (Tomintoul)		104 21.6%	90 17.5%	42 8.8%	1 1.0%	-	-
<i>Lagan a'Mhuilinn</i> (Lagganvulin)	138 20.1%	15 14.9%	6 7.5%	2 3.4%	-	-	-
Dail nam Bò & Innis Ruaraidh (Dalnabo & Inchrory)		31 35.8%	30 34.5%	19 19.0%	1 3.3%	_	_
Loinn (Lyne)		24 33.8%	11 15.1%	15	_	_	_
Baile na Lòin & Baile Raineach (Balnalon & Balranaich)	-	13 40.7%	5 12.8%	18.5%	1 7.7%	_	
<i>Foirleitir & Tom Breac</i> (Fodderletter & Tombrecks)	122	26 44.4%	15 34.9%	6 14.0%	_	_	_
Drochaidh Athfhinn (Bridge of Avon)	31.5%	13 25.5%	8 18.6%	8 15.1%	_	_	_
Gleann Conghlais (Glenconglass)	-	7 9.7%	14 17.7%	5 7.7%	_	_	_
Baile an Leis & Àird Gaoithe (Ballinlish & Ardgeith)	-	15 23.8%	5 6.6%	7 10.0%	_	_	_
Inbhir Athfhinn (Inveravon)	11 1.2%	28 3.3%	27 2.6%	14 1.9%	_	_	_
<i>Gleann Lìobhait</i> (Glenlivet)	7 0.4%	37 2.5%	26 1.8%	10 1.0%	_	_	_
Obar Lobhair (Aberlour)	14 0.7%	44 2.0%	36 1.4%	24 1.2%	_	_	-

Table 10: Number of persons speaking Gàidhlig and all Gàidhlig-speakers as share of population in south-
western parts of Siorrachd Bhanbh (Banffshire) between 1881 and 1911

Also in 1911 the official census report reads about *Siorrachd Bhanbh* (Banffshire): "Of the population of this County, 378 were returned as able to speak Gaelic as well as English, and none as speaking Gaelic but not English. Of these 378, 89 were born within the County, 118 in Inverness, 66 in Ross and Cromarty, 102 in other Scottish Counties, 2 in England, and 1 in Ireland." Just 26 enumerated speakers were younger than 20 years in 1911. In Scotland as a whole 309 speakers were counted who were born in this county.

After World War I until 1961 general figures for this county are available, only. In 1921 the number of *Gàidhlig*-speakers in the county fell sharply with 258 speakers (0.5 %) enumerated. Among them was only the tiny number of 10 speakers below the age of 20.

In 1931 just 159 (0.3 %) *Gàidhlig* speakers were recorded in *Siorrachd Bhanbh*. Speakers born in the county also decreased with 180 counted in 1921 and 117 in 1931 for Scotland as a whole.



²¹ Enumeration division or village.

1.1.5 Siorrachd Obar Dheathain (Aberdeenshire)

Upper Deeside was home to a dwindling number of Gàidhlig speaking families at the end of the 19th century. This fact was described very vividly by Ian Mitchell (1994) in his report "How the North's Linguistic Frontier Was Re-drawn": "*The more mountainous areas around Braemar were cleared to make sporting estates, 40 families were cleared from Glen Ey in the 1840s for example. But from the families of game-keepers children were still coming to school in Inverey around the turn of the century, with no English. ... Inverey itself was formed largely from those cleared from surrounding glens, and in 1881 about 85% of its population of 100 had Gaelic as their first language." During the next decades, however, the last pockets of Gàidhlig-speaking communities were disappearing, partly because tenants had no legal protection to stay on their land in contrast to the neighbouring "crofting counties". The last "native speakers of Aberdeenshire Gaelic" were to die only after World War II – the end of a century old saga.*

Birthplace by civil parish or county	Number of <i>Gàidhlig</i> speakers by age enumerated in the area of <i>Bràighean Mhàrr</i> and <i>Srath Deathain</i> in 1891									
	Total	3-4	5-9	10-14	15-24	25-44	45-64	65+		
Creichidh & Bràigh Mhàrr	262	1	5	10	18	52	96	80		
Gleann Garthain, Gleann Muice & Tulach	38	-	-	-	2	5	17	14		
Srath Deathain	7	-	-	-	-	1	4	2		
Siorrachd Obar Dheathain (A'chuid eile)	5	-	-	-	-	1	3	1		
Siorrachd Inbhirnis	29	-	-	1	5	11	10	2		
Àiteachan eile	34	-	-	-	4	10	21	9		

Table 11: Gàidhlig speakers by age and birthplace – census returns from enumeration divisions²² in Bràighean Mhàrr (Braes of Mar) and Srath Deathain (Strathdon) in 1891

Looking at original census forms it becomes clear that *Gàidhlig* must have been traditionally spoken around *Bràigh Mhàrr* (Braemar), in *Gleann Garthain* (Glengairn) and the uppermost parts of *Srath Deathain* (Strathdon) and speakers of the language were not born somewhere else in the Highlands. The vast majority of speakers in 1891 were born locally (table 11). The area west of *Bràigh Mhàrr* (Duwe, 2006) had a *Gàidhlig* speaking majority even in 1891 with the tiny village of *Inbhir Eidh* (Inverey) being the last stronghold of Aberdeenshire Gaelic with 82.1 % speakers.

In 1911 the situation in *Siorrachd Obar Dheathain* (Aberdeenshire) generally was described as follows in the general census report: "No persons speaking Gaelic exclusively were returned in the County, while 527 were returned as speaking Gaelic as well as English. ... Of them only twenty were less than twenty years old Those returned as born in the County of Aberdeen numbered 141, in Ross and Cromarty 140, in Inverness 118, in the rest of Scotland 125, in England 1, and in Ireland 2." The circumstances in the City of Aberdeen were similar: "By this Census no persons speaking Gaelic only, and 602 speaking Gaelic in addition to English were found ... Of the 602 Gaelic speakers in Aberdeen, 245 were born in the County of Ross and Cromarty, 113 were born in the County of Inverness, and 33 in Argyll. There were only 5 Gaelic speakers of Irish birth and presumably speaking Irish Gaelic." The majority of speakers in the City originated from the traditional Highland counties. In contrast the number of "indigenous" *Gàidhlig* speakers in the landward area of the county was still significant. In Scotland as a whole 557 speakers were counted who were born in this county.

²² Registration districts of Crathie & Braemar (all divisions), Strathdon (enumeration divisions no. 1 and 2) and Glengairn, Glenmuick & Tullach (enumeration divisions no. 1, 2, 3 and 6).



Number of person south-western parts						1		
Area ²³		sons spea		Monol	Monolingual share of all <i>Gàidhlig-</i> speakers			
	1881	1891	1901	1911	1891	1901	1911	
Achadh an Droighinn		82	69		_	_	_	
(Braemar - Auchendryne)		27.2%	19.7%	47				
Baile a'Chaisteil		29	18	9.4%	_	_	_	
(Braemar - Castleton)		21.6%	8.8%					
Coire Mùillidh		31	11	9	_	_	_	
(Corriemulzie)		60.8%	19.6%	15.3%				
Inbhir Eidh		64	34	16	_	_	_	
(Inverey)	234	82.1%	50.0%	27.1%				
Geallaidh & Àilean Choich	27.2%	28	27	21	-	_	_	
(Geldie & Allanquoich)		38.9%	47.4%	38.2%				
Inbhir Callda & Gleann Cluanaidh		22	4		_	_	_	
(Invercauld & Glen Clunie)		18.8%	5.5%	12				
Tom an t-Sabhail		14	11	11.4%	_	_	_	
(Tomintoul)		56.0%	33.3%					
Craichidh & Baile Mhoireil	25	45	33	18	_	_	_	
(Crathie & Balmoral)	3.4%	6.5%	5.5%	3.0%				
Gleann Muice & Tulach	4	27	22	16	_	_	_	
(Glenmuick & Tullich)	0.2%	1.7%	1.2%	0.8%				
Gleann Garthain	29	37	17	16	_	_	_	
(Glengairn)	6.6%	9.3%	5.4%	8.1%				
Corr Garaidh	11	22	14	9	_	_	_	
(Corgarff)	3.0%	5.9%	4.2%	3.0%				
Srath Deathain	25	19	5	2	_	_	_	
(Strathdon)	2.2%	2.0%	0.6%	0.3%				
Obar Dheathain (Baile Mór)	159	660	680	712	7	6	6	
(Aberdeen City)	0.2%	0.5%	0.5%	0.5%	1.1%	0.9%	0.8%	

Table 12: Number of persons speaking Gàidhlig and all Gàidhlig-speakers as share of population in southwestern parts of Siorrachd Obair Dheathain (Aberdeenshire) between 1881 and 1911

From 1921 onwards general figures are available only for Aberdeenshire and the City of Aberdeen. No local detail has been provided by census authorities. The downward trend in the number of *Gàidhlig*-speakers was reaffirmed in the 1921 census when 405 speakers (0.3 %) were enumerated in the county and 484 speakers (0.3 %) in the city. 13 respectively 31 speakers were found to be below the age of 20. In 1931 only 372 (0.3 %) were recorded in *Siorrachd Obar Dheathain* and 405 (0.3%) in the City. Speakers born in the county as a whole also decreased with 373 counted in 1921 and 315 in 1931 for Scotland as a whole.



²³ Enumeration division, burgh, city or village.

²⁴ Percentages of *Gàidhlig*-speakers above 50 % are denoted in bold figures.

1.2 Developments in the late 20th century (Census 1951–2001)

World War II was a major watershed for *Gàidhlig* in the Highlands. Around the Grampian Mountains figures proved even more disastrous in the 1951 census. Apart from some remote locations in *Bàideanach* just a *Gàidhlig* diaspora was left.

1.2.1 Bàideanach, Nàrainn & Srath Spé (Badenoch, Nairn & Strathspey)

In 1951 the language had disappeared as a community language in all districts of *Bàideanach*. Between 1931 and 1951 the population share of *Gàidhlig*-speakers in *Bàideanach & Nàrann* was almost cut by three from 12.4 % to 4.3 % (table 13).

Bàideanach & Nàrann										
Subject \ Census 1951 1961 1971 1981 1991 2001										
Gàidhlig-speakers (3 years +)	652	489	520	421	430	396				
% of total population 4.3 % 3.3 % 2.9 % 2.5 % 2.3 % 2.0 %										

Table 13: Number of Gàidhlig-speakers (3 years and over) in Bàideanach & Nàrann (Badenoch & Nairn)and percentage of total population speaking Gàidhlig during 1951-2001

With the incorporation of the traditionally *Gàidhlig* speaking area of *Crombail, Inbhir Ailein & Àbhaidh* and the town of *Baile Grannda* in Highland Region in 1974, prospects of a moderate revival of the traditional language in this more "Gaelic" local authority seemed to improve. However, no real effort was being made to raise the profile of the language there or even introduce *Gàidhlig* in local schools.

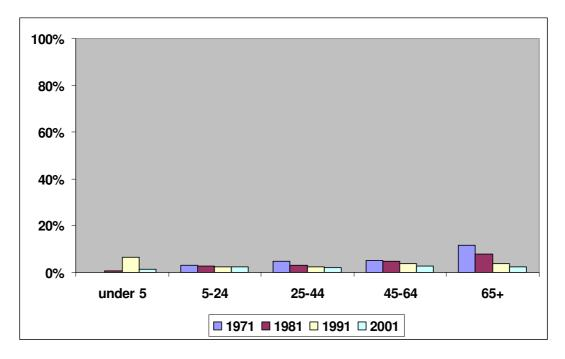


Fig. 7: Percentage of *Gàidhlig*-speakers in different age groups between 1971 and 2001 – Area of *Baide-anach* (Badenoch)²⁵



²⁵ Under 5: *Gàidhlig* abilities in the age group 3-4 until 1991, in 2001 in all age groups 0-4.

Developments in later decades were non-dramatic and secretive. Figure 7 presents the overall decrease of *Gàidhlig* speaking in different age groups until 2001. There was nothing really happening to raise the profile of the language – even the second language provision at Kingussie High School stopped in the 1970s. There was only one notable exception in the late 1980s: *Cròileagan* were founded in the small town of *Bail' Ùr an t-Slèibh* (Newtonmore) in eastern *Bàideanach* and in the harbour town of *Inbhir Nàrainn* (Nairn). Parental pressure meant that even *Gàidhlig*-medium units were opened in Newtonmore Primary School in the 1990/91 school year and in Millbank Primary School in the town of Nairn in 2006/07.

1.2.2 Moireabh, Banbh & Siorrachd Obar Dheathain (Moray, Banff & Aberdeenshire)

The parish of *Cille Mhicheil* and the town of *Tom an t-Sabhail* became part of Grampian Region in 1974 and afterwards in the *Moireabh* authority. Until today no improvement concerning *Gàidhlig* was made. The historical links with its linguistic past seem all but gone in the area.

In contrast the number of speakers in *Siorrachd Obar Dheathain* (Aberdeenshire) rose slightly between 1981 and 2001 (table 14). Educational provision of *Gàidhlig* medium became available in Gilcomstoun primary school in the City of Aberdeen in 1991. In 2008 Aberdeenshire even introduced second language teaching in some schools in Deeside and Upper Donside, a late acknowledgement of its linguistic past.

	Numb	er of Gà	<i>idhlig-</i> sp	eakers	Percentage of <i>Gàidhlig</i> -speakers				
	1971	1981	1991	2001	1971	1981	1991	2001	
Moireabh	n/a	522	470	460	n/a	0.7 %	0.6 %	0.5 %	
(Moray)									
Siorrachd Obar Dheathain	n/a	835	887	877	n/a	0.5 %	0.4 %	0.4 %	
(Aberdeenshire)									
Obar Dheathain (Baile Mòr)	1,240	1,106	1,134	1,422	0.7 %	0.6 %	0.6 %	0.7 %	
(Aberdeen City)									

 Table 14: Number and percentage of Gàidhlig-speakers (1971-2001) in Moireabh (Moray) and Siorrachd

 Obar Dheathain (Aberdeenshire)



1.3 Development of literacy in Gàidhlig between 1971 and 2001

From 1971 onwards census information became available on *Gàidhlig* literacy in local detail. Due to the relatively high proportion of *Gàidhlig* learners in the small language community the proportion of people able to read or write *Gàidhlig* were "relatively" high in 1971. During the next decades literacy increased considerably with a slightly better result in *Bàideanach* than in *Nàrann & Srath Spè* (tables 15 and 16).

		er of <i>Gài</i> ability to			Percentage of <i>Gàidhlig</i> -speakers with ability to read <i>Gàidhlig</i>				
	1971	1981	1991	2001	1971	1981	1991	2001	
Bàideanach	150	133	135	143	44.8 %	53.0 %	56.0 %	69.1 %	
(Badenoch)									
Nàrann & Srath Spè	106	114	117	144	48.2 %	53.3 %	47.8 %	57.1 %	
(Nairn & Strathspey)									
Moireabh	n/a	251	241	278	n/a	52.7 %	51.3 %	60.6 %	
(Moray)									
Siorrachd Obar Dheathain	n/a	396	478	571	n/a	52.2 %	53.9 %	65.6 %	
(Aberdeenshire)									
Obar Dheathain (Baile Mòr)	n/a	533	640	978	n/a	53.2 %	56.5 %	69.3 %	
(Aberdeen City)									

Table 15: Number of people able to read Gàidhlig and Gàidhlig readers as a percentage of Gàidhlig-
speakers (1971-2001)

		er of <i>Gài</i> ability to			Percentage of <i>Gàidhlig</i> -speakers with ability to write <i>Gàidhlig</i>				
	1971	1981	1991	2001	1971	1981	1991	2001	
Bàideanach	110	98	105	120	32.8 %	39.0 %	43.6 %	58.0 %	
(Badenoch)									
Nàrann & Srath Spè	72	82	107	111	32.7 %	38.3 %	43.7 %	44.0 %	
(Nairn & Strathspey)									
Moireabh	n/a	205	194	215	n/a	43.1 %	41.3 %	46.8 %	
(Moray)									
Siorrachd Obar Dheathain	n/a	320	397	461	n/a	42.2 %	44.8 %	52.9 %	
(Aberdeenshire)									
Obar Dheathain (Baile Mòr)	n/a	429	529	825	n/a	42.8 %	46.7 %	58.4 %	
(Aberdeen City)									

Table 16: Number of people able to write Gàidhlig and Gàidhlig writers as a percentage of Gàidhlig-
speakers (1971-2001)



2 The Situation of 2001 in Focus

Census results for 2001 were the most comprehensive and detailed information base ever provided for Scotland. This was also true for the inclusion of questions on *Gàidhlig* language knowledge. Two new aspects were introduced:

- 1. Persons were asked whether they were "able to understand spoken Gaelic".
- 2. Children under the age of 3 were enumerated regarding their language abilities.

The following sections describe generally the distribution of language abilities (inter-generational and community by community) and the specific conditions of the younger age groups in local school catchments.

2.1 General overview: Gàidhlig language capabilities in 2001

In both areas – *Bàideanach* and *Nàrann & Srath Spè* – the very low incidence of *Gàidhlig* knowledge is obvious. There are only marginal differences between the two.

In *Bàideanach* (Badenoch) in general the following conclusions may be drawn from the 2001 census information (special consideration is given to educational aspects in section 2.2 dealing with the young generation in school catchments):

- Language incidence in all age groups is very low. Just nine pre-school children knew some aspects of the language in 2001.
- A slight decrease in *Gàidhlig*-speaking has occurred since 1991 (table 17). In the age cohort of 3-24 the percentage of *Gàidhlig*-speakers is down by just 0.2 %.
- Of course results are not the same over the whole area. The local detail of census output areas show those being able to speak the language ranging from a share of almost zero per cent in a few eastern districts to some 7.4 % in *Bail Ùr ant-Slèibh* (Newtonmore). The corresponding figures for the "understands spoken Gaelic" category vary between around 1.4 % in *Ceann na Creige* (Kincraig) and almost 10 % in *Bail Ùr ant-Slèibh*.
- Literacy in the language is still improving with 69.1 % of speakers being able to read and a respectable 58.0 % of speakers able to write the language.
- In the new category of children aged less than 3 years three children were able to speak *Gàidhlig* and five children were able to understand spoken *Gàidhlig*.
- In addition to those able to speak *Gàidhlig* (2.4 % of the population) 140 inhabitants (1.6 %) were at least able to understand, read or write the language.
- The only location with any significant *Gàidhlig* presence is *Bail Ùr an t-Slèibh*.



Age group			20	01			19	91	Diff.
		ving ²⁶ dhlig	Able to speak & read <i>Gàidhlig</i>		Able to speak <i>Gàidhlig</i>		Able to speak <i>Gàidhlig</i>		2001 – 1991
0-2	5	1.8 %	-	-	3	1.1 %	-	-	-
3-4	4	2.0 %	1	0.5 %	3	1.5 %	12	6.5 %	- 5.0 %
5-11	25	3.5 %	18	2.5 %	24	3.3 %	6	0.8 %	+ 2.5 %
12-15	16	3.6 %	14	3.1 %	15	3.3 %	12	3.1 %	+ 0.2 %
16-24	18	2.6 %	8	1.1 %	8	1.1 %	33	3.0 %	- 1.9 %
3-24	63	3.0 %	41	2.0 %	50	2.4 %	63	2.6 %	- 0.2 %
All ages	348	4.0 %	144	1.6 %	207	2.4 %	237	3.1 %	- 0.7 %
Difference		- 1.0 %		+ 0.4 %		+/- 0.0 %		- 0.5 %	

Table 17: Knowledge of Gàidhlig in younger age groups in Bàideanach (Badenoch) in 2001 and 1991

Age group			20	01	2001						
		owing dhlig	Able to speak & read <i>Gàidhlig</i>		Able to speak <i>Gàidhlig</i>		Able to speak <i>Gàidhlig</i>		2001 – 1991		
0-2	3	0.7 %	-	-	1	0.2 %	-	-	-		
3-4	11	3.4 %	1	0.3 %	9	2.8 %	6	1.9 %	+ 0.9 %		
5-11	18	1.4 %	8	0.6 %	13	1.0 %	14	1.2 %	- 0.2 %		
12-15	4	0.5 %	1	0.1 %	3	0.4 %	6	0.8 %	- 0.4 %		
16-24	22	1.8 %	8	0.7 %	13	1.1 %	19	1.2 %	- 0.1 %		
3-24	55	1.5 %	18	0.5 %	38	1.1 %	45	1.2 %	- 0.1 %		
All ages	392	2.7 %	142	1.0 %	251	1.8 %	248	1.9 %	- 0.1 %		
Diff.		- 1.2 %		- 0.5 %		- 0.7 %		- 0.7 %			

Table 18: Knowledge of Gàidhlig in younger age groups in Nàrann & Srath Spè (Nairn & Strathspey) in2001 and 1991

The area of *Nàrann & Srath Spè* (Nairn & Strathspey) presented the following main characteristics according to 2001 census results:

- Generally and in all age groups language incidence is on a negligible level.
- A remarkable number of 14 pre-school children know at least some aspects of the language.
- Numbers and percentages of *Gàidhlig* speaking have essentially stayed the same between 1991 and 2001.
- Literacy in the language has improved since 1991 with 57.1 % of speakers being able to read and 44.0 % of speakers able to write the language.



²⁶ Persons able to understand spoken *Gàidhlig* and/or able to speak, read or write *Gàidhlig*.

- In the new category of children aged less than 3 years only one child was able to speak *Gàidhlig* and three understood spoken *Gàidhlig*.
- In addition to those able to speak *Gàidhlig* (1.8 % of the population) 141 inhabitants (0.9 %) were at least able to understand, read or write the language.

In general *Bàideanach, Nàrann* and *Srath Spè* could only be considered as part of the *Gàidhlig* Diaspora in 2001 showing only slightly higher language incidence than the national mean.

2.2 Children with knowledge of Gàidhlig in school catchments

The 2001 census data provide small area statistics where the knowledge of *Gàidhlig* can be traced in the smallest statistical units – this enables the compilation of "*Gàidhlig* knowledge vs. age" tabulations for the catchment areas of local primary schools. It is possible to calculate numbers and percentages for different age groups and for the purpose of this investigation they have been attributed to pre-school age (0-4), primary school age (5-11) and secondary school age (12-15). Additionally a column is provided in table 19 with the age group of 24-35 which may be representative of the language abilities of possible parents.

	Knowledge of <i>Gàidhlig</i> (Census 2001) in Selected Primary/Secondary School Catchment Areas										
Primary / Secondary School(s)	"Pre	-School'' ge 0-4	"Pr	"Primary" Age 5-11		"Secondary" Age 12-15		arents'' e 25-34			
Dail Chuinnidh	-		-	-	- Ag	-	2	8.7 %			
(Dalwhinnie)		60.00				1500					
Garbhghaisg (Gergask)	1	6.3 %	-	-	2	15.9 %	1	2.7 %			
Bail Ùr an t-Slèibh (Newtonmore)	4	7.7 %	17	21.0 %	11	21.1 %	7	6.9 %			
<i>Cinn a'Ghiùthsaich</i> (Kingussie)	1	1.1 %	2	1.5 %	-	-	4	2.1 %			
An Aghaidh Mhòr (Aviemore)	1	0.7 %	1	0.5 %	2	1.7 %	9	2.4 %			
Albhaidh (Alvie)	-	-	1	3.4 %	1	5.9 %	4	6.3 %			
Drochaid Charra (Carrbridge)	-	-	-	-	-	-	4	3.0 %			
<i>Obar Neithich</i> (Abernethy)	1	2.7 %	-	-	-	-	2	2.8 %			
Deisear (Deshar)	1	3.2 %	-	-	-	-	2	2.7 %			
Baile Grannda (Grantown-on-Spey)	1	0.7 %	6	2.4 %	2	1.4 %	4	1.2 %			
Inbhir Nàrainn (Nairn)	13	2.1 %	12	1.1 %	2	0.3 %	28	2.2 %			

Table 19: Number and percentage of people with knowledge of Gàidhlig in selected age groups for school catchment areas according to census 2001



Looking at the different age groups the following statements can be provided:

- <u>Pre-school children</u>: In 2000/2001 a few children attended *cròileagan* and *Gàidhlig* nursery education in *Bail Ùr an t-Slèibh* and *Inbhir Nàrainn*. This is clearly visible in the census results. The remaining territory is a "no man's land" as far as *Gàidhlig*-speaking children are concerned.
- <u>Primary school children</u>: In 2000/2001 some 17 GME children attended primary classes in *Bail Ùr an t-Slèibh*. Obviously *Gàidhlig* was not taught widely (or at all) in other primary schools.
- <u>Secondary school children</u>: In 2000/2001 some 11 children learned *Gàidhlig* as fluent speakers at Kingussie High School. These pupils had previously attended GME in their local primary school in Newtonmore. Apparently the language was not considered as useful subject to other pupils.
- <u>Parents</u>: A small proportion of parents still had some knowledge of *Gàidhlig* in every school catchment in the area.

In conclusion: Apart from the *Gàidhlig* medium provision in *Bail' Ùr an t-Slèibh* (Newtonmore) and – partially – in *Inbhir Nàrainn* (Nairn), the language did not play any role in the educational provision in 2001. The share of pupils in GME even in *Bàideanach* (Badenoch) is modest (fig. 8) and has stayed at this level almost since its introduction in the early 1990s.

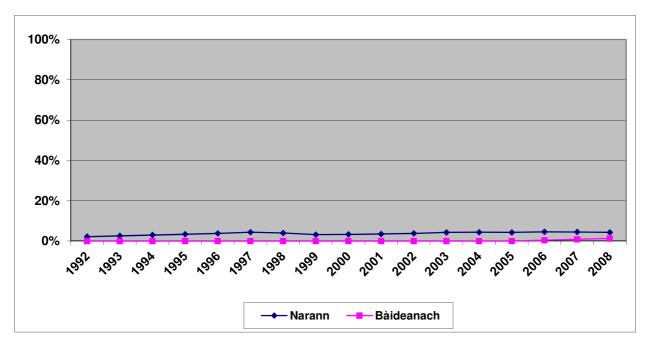


Fig. 8: Share of primary school children attending *Gàidhlig*-medium classes in *Bàideanach* (Badenoch) in comparison with neighbouring *Narann* (Nairn) (September 1992 – September 2008)²⁷



²⁷ Gaelic Dept, University of Strathclyde.

3 Future Perspectives

Some 4 % of Scottish-born residents in the area have still some knowledge of *Gàidhlig*. The language community indicator (LCI^{28}) is on a comparable (very low) level in both areas. Even here the language viability indicator (LVI^{29}) still points to poor intergenerational language-maintenance (table 20) which is due to a comparatively low language intensity in younger age groups.

			Kno	wledge o	of <i>Gàidhlig</i> in 200	1
Area	Young age (0-24)		All ages		Difference (Language viability indicator)	Born in Scotland (Language community indicator)
Bàideanach	68	2.9 %	348	4.0 %	- 1.1 %	4.6 %
(Badenoch)						
Nàrann & Srath Spè	58	1.4 %	392	2.7 %	- 1.3 %	3.1 %
(Nairn & Strathspey)						
In comparison:						
Gaidhealtachd (Highland)		7.0 %		8.9 %	- 1.9 %	10.0 %
Moireabh						
(Moray)		0.5 %		1.1 %	- 0.6 %	1.1 %
Siorrachd Obar Dheathain						
(Aberdeenshire)		0.5 %		0.8~%	- 0.3 %	0.8 %
Obar Dheathain (Baile Mòr)						
(Aberdeen City)		1.2 %		1.2 %	0.0 %	1.2 %

Table 20: Intergenerational viability and *Gàidhlig*-speakers born in Scotland in comparison with some local authorities according to census data of 2001

Locally the LVI is negative except around *Bail Ùr an t-Slèibh* (Newtonmore) due to the impact of GME in the local primary school (table 37). Intergenerational viability is only maintained in this township with positive LVI values between + 4 % and + 9 %. The LCI locally is small everywhere with maximum values of 11.7 % at *Bail Ùr an t-Slèibh* (Newtonmore) and 10.0 % at *An Lagan* (Laggan) further west. The knowledge of *Gàidhlig* in younger age-groups (tables 37 and 38) is negligible except in *Bail Ùr an t-Slèibh* (Newtonmore). Currently (2011) educational provision is still unsatisfactory. Second language teaching of *Gàidhlig* is provided in a few schools only. Still *Bail' Ùr an t-Slèibh* and *Inbhir Nàrainn* are the sole locations where parents can look for *Gàidhlig* medium education in the whole district. A planned GMU in *Inbhir Nàrainn* had opened at last in 2006.

<u>In conclusion</u>: Today the language is still being held up in the area by a very small number of speakers. *Bail Ùr an t-Slèibh* (Newtonmore) in western *Bàideanach* is the only community where *Gàidhlig* still shows some flickering light with Gaelic-medium nursery and primary school education in the local school. Parental demand on the contrary is high but so far only a further Gaelic-medium stream in *Inbhir Nàrainn* (Nairn) has been realised. Essentially arrived at rock bottom ironically the situation of *Gàidhlig* can only improve in this district.

 $^{^{29}}$ LVI: The "Language Viability Indicator" is a measure of the prospective reproductivity of language speakers in a community. It is here defined on the basis of knowledge of *Gàidhlig* in the census and is calculated by the difference of percentages between the age group below 25 years of age and the total population.



 $^{^{28}}$ LCI: The "Language Community Indicator" is a measure of the relative strength of the language in the "local" population. It is calculated here by taking the values for *Gàidhlig* knowledge only for those who were born in Scotland. This is a rough estimation as many who are born in Scotland come from English speaking homes but nevertheless it is a better approximation of language strength than looking simply at the resident population.

				Civil Parish			
	Inbhir	Crothaigh	Caladar	Àllt	Àird	Cill	Creichidh
Census	Nàrainn	& Dail	(Cawdor)	Eireann	Chlach	Mhìcheil	& Bràigh
	(Nairn)	Chrois ³⁰		(Auldearn)	(Ardclach)	(Kilmichael)	Mhàrr
		(Croy &					(Crathie &
		Dalcross)					Braemar)
1881 ³¹	570	212	239	60	199	260	259
1891	857	265	314	247	227	248	319
1901	652	182	204	156	141	184	198
1911	473	121	142	107	88	107	123
1961	77	n/a	n/a	n/a	n/a	n/a	n/a
1971	110	n/a	n/a	n/a	n/a	n/a	n/a
1981	127	5	22	8	4	9	6
1991	162	10	6	15	0	2	9
2001	150	11	13	18	7	9	5

I. Supplementary Tables

Table 21: Number of Gàidhlig-speakers (aged 3 years and over) for selected civil parishes in Nàrann,Banbh & Bràighean Mhàrr according to available census data from 1881 to 2001³²

				Civil Paris	h		
	Inbhir	Crothaigh	Caladar	Àllt	Àird	Cill Mhìcheil	Creichidh
Census	Nàrainn	& Dail	(Cawdor)	Eireann	Chlach	(Kirkmichael)	& Bràigh
	(Nairn)	Chrois		(Auldearn)	(Ardclach)		Mhàrr
		(Croy &					(Crathie &
		Dalcross)					Braemar)
1881	10.6 %	33.4 %	22.3 %	4.6 %	17.8 %	24.2 %	16.1 %
1891	16.4 %	45.8 %	30.6 %	18.8 %	22.9 %	23.8 %	20.8 %
1901	11.4 %	31.9 %	22.1 %	12.1 %	18.3 %	17.8 %	13.6 %
1911	8.0 %	21.6 %	16.8 %	8.6 %	11.6 %	12.2 %	8.3 %
1961	1.6 %	n/a	n/a	n/a	n/a	n/a	n/a
1971	1.4 %	n/a	n/a	n/a	n/a	n/a	n/a
1981	1.7 %	1.9 %	3.6 %	0.9 %	1.6 %	2.0 %	0.8 %
1991	2.1 %	3.1 %	0.8~%	1.4 %	_	0.4 %	1.1 %
2001	1.7 %	2.4 %	2.1 %	1.6 %	1.6 %	1.7 %	0.6 %

Table 22: Gàidhlig-speakers as percentage of total population for selected civil parishes in Nàrann, Banbh& Bràighean Mhàrr according to available census data from 1881 to 2001

³² Census information with local detail between 1921 and 1951 in particular was restricted to the "main" *Gàidhlig*-speaking counties. Therefore figures are not available for some of the "peripheral" civil parishes of the *Gaidhealtachd* for all years.



³⁰ The remainder of this civil parish was part of Inverness-shire (see Vol. 23 of this series).

³¹ The 1881 census question was concerned with "habitually" speaking Gaelic.

			Civil Pa	arish		
	<i>Obar Neithich &</i>	Albhaidh	Daothal &	Cinn a'	Lagan	Crombail, In-
Census	Cinn Chàrdainn	(Alvie)	Ràta	Ghiùthsaich	(Laggan)	bhir Ailein &
	(Abernethy &		Mhurchais	& Innis		Àlbhaidh
	Kincardine)		(Duthil &	(Kingussie &		(Cromdale, Inver-
			Rothie-	Insh)		allan & Advie) ³³
			murchus)			
1881	780	504	1,138	1,371	810	866
1891	838	439	1,416	1,280	666	1,237
1901	651	319	947	1,198	540	778
1911	487	243	667	1,046	436	441
1921	330	174	451	742	282	n/a
1931	204	131	297	599	226	n/a
1951	56	29	113	224	90	n/a
1961	40	22	67	159	57	n/a
1971	30	20	115	150	30	45
1981	25	19	76	106	25	48
1991	16	12	83	99	27	55
2001	20	6	50	119	9	52

Table 23: Number of Gàidhlig-speakers (aged 3 years and over) for the six civil parishes in Bàideanach &Srath Spè according to census data from 1881 to 2001

		Civil Parish					
	Obar Neithich &	Albhaidh	Daothal &	Cinn a'	Lagan	Crombail, In-	
Census	Cinn Chàrdainn	(Alvie)	Ràta	Ghiùthsaich	(Laggan)	bhir Ailein &	
	(Abernethy &		Mhurchais	& Innis		Àlbhaidh	
	Kincardine)		(Duthil &	(Kingussie &		(Cromdale, Inver-	
			Rothie-	Insh)		allan & Advie)	
			murchus)				
1881	51.0 %	71.3 %	68.4 %	69.0 %	88.3 %	23.8 %	
1891	61.9 %	66.9 %	58.2 %	65.9 %	77.7 %	35.7 %	
1901	50.9 %	59.8 %	47.5 %	54.6 %	73.2 %	24.1 %	
1911	39.7 %	41.2 %	34.3 %	42.5 %	57.8 %	15.3 %	
1921	23.3 %	26.0 %	18.3 %	27.3 %	42.5 %	n/a	
1931	18.2 %	24.2 %	13.9 %	25.3 %	36.4 %	n/a	
1951	5.1 %	5.9 %	5.0 %	9.4 %	16.0 %	n/a	
1961	4.0 %	4.8 %	3.1 %	7.0 %	10.3 %	n/a	
1971	3.4 %	5.0 %	4.0 %	6.5 %	7.6 %	1.8 %	
1981	3.5 %	4.4 %	2.5 %	4.7 %	6.9 %	1.9 %	
1991	1.8 %	2.3 %	2.2 %	3.9 %	5.8 %	1.9 %	
2001	1.9 %	1.4 %	1.3 %	4.2 %	3.2 %	1.7 %	

Table 24: Gàidhlig-speakers as percentage of total population for the six civil parishes in Bàideanach &Srath Spè according to census data from 1881 to 2001

³³ This civil parish was part of Morayshire until 1974. Information on *Gàidhlig*-speaking for census returns in 1921-1961 was not published in local detail for this county.



Gaelic and Gaelic only between 1881 and 1911:	Total Po-	Gàidhlig	Gàidhlig
Bàideanach ³⁴	pulation	and Eng-	but no
Census /Selected Area		lish	English
1881 (Speaking "habitually" Gaelic) <i>Bàideanach</i>	6,805	4,6	503
Obar Neithich & Cinn Chàrdainn (Abernethy & Kincardine) CP	1,530	,	80
Albhaidh (Alvie) CP	707		04
Daothal & Ràta Mhurchais (Duthil & Rothiemurchus) CP	1,664	1,1	138
Lagan (Laggan) CP	917		10
Cinn a'Ghiùthsaich & Innis (Kingussie & Insh) CP	1,987		371
included in the above			
Cinn a'Ghiùthsaich (Kingussie) Vi	645	30	01
Bail' Ùr an t-Slèibh (Newtonmore) Vi	306	2.	54
Daothal (Duthil) EP	1,371	9.	17
Ràta Mhurchais (Rothiemurchus) EP	293	22	21
1891 Bàideanach	6,802	4,318	105
Obar Neithich & Cinn Chàrdainn (Abernethy & Kincardine) CP	1,354	826	12
Albhaidh (Alvie) CP	656	431	8
Daothal & Ràta Mhurchais (Duthil & Rothiemurchus) CP	1,994	1,148	52
Lagan (Laggan) CP	850	640	20
Cinn a'Ghiùthsaich & Innis (Kingussie & Insh) CP	1,948	1,273	13
included in the above	1,270	1,270	10
<i>Cinn a'Ghiùthsaich</i> (Kingussie) Vi	740	394	5
Bail' Ùr an t-Slèibh (Newtonmore) Vi	364	265	2
Drochaid Charra (Carrbridge) Vi	335	208	5
Daothal (Duthil) EP	1,728	950	44
<i>Ràta Mhurchais</i> (Rothiemurchus) EP	266	198	8
1901 Bàideanach	6,739	3,623	32
<i>Obar Neithich & Cinn Chàrdainn</i> (Abernethy & Kincardine) CP	1,279	644	7
Albhaidh (Alvie) CP and CCED	533	318	1
Daothal & Ràta Mhurchais (Duthil & Rothiemurchus) CP	1,995	938	9
Lagan (Laggan) CP	738	532	8
Cinn a'Ghiùthsaich & Innis (Kingussie & Insh) CP	2,194	1,191	7
included in the above	_,_,		
Bail' Ùr an t-Slèibh (Newtonmore) Vi	478	324	-
Drochaid Charra (Carrbridge) Vi	303	132	-
Cinn a'Ghiùthsaich a Tuath (Kingussie North) CCED	628	435	2
Cinn a'Ghiùthsaich a Deas (Kingussie South) CCED	577	357	3
Cinn a'Ghiùthsaich (Baile Beag) (Kingussie Burgh) ED and Vi	989	399	2
Lagan a Tuath (Laggan North) CCED	429	326	7
Lagan a Deas (Laggan South) CCED	309	206	1
Obar Neithich (Abernethy) CCED	1,279	644	7
Daothal (Duthil) CCED	1,788	822	8
<i>Ràta Mhurchais</i> (Rothiemurchus) CCED	207	116	1
1911 Bàideanach	6,979	2,870	9
<i>Obar Neithich & Cinn Chàrdainn</i> (Abernethy & Kincardine) CP	1,228	486	1
Albhaidh (Alvie) CP	590	241	2
Daothal & Ràta Mhurchais (Duthil & Rothiemurchus) CP	1,943	666	1
Lagan (Laggan) CP	754	434	2
Cinn a'Ghiùthsaich & Innis (Kingussie & Insh) CP	2,464	1,043	3

Table 25: Number of persons speaking Gàidhlig between 1881 and 1911 – selected areas (civil and ecclesias-tic parishes, electoral divisions, villages and burghs) in Bàideanach

³⁴ Figures are provided for areas in the parish boundaries of 1901. In previous censuses a number of detached parts of land of Nairnshire were located as small enclaves in Inverness-shire, Moray and Ross & Cromarty. In order to enable historical comparisons these enclave figures are integrated in their larger surrounding parishes also regarding 1881 and 1891.



Gaelic and Gaelic only between 1921 and 1971:	Total Po-	Gàidhlig	Gàidhlig
Bàideanach	pulation	and Eng-	but no
	pulation	lish	English
Census/Selected Area	7.000		-
1921 Bàideanach	7,926	1,977	2
Obar Neithich & Cinn Chàrdainn (Abernethy & Kincardine) CP	1,416	330	-
Albhaidh (Alvie) CP	670	173	1
Daothal & Ràta Mhurchais (Duthil & Rothiemurchus) CP	2,458	451	-
Lagan (Laggan) CP	664	281	1
Cinn a'Ghiùthsaich & Innis (Kingussie & Insh) CP	2,718	742	-
1931 Bàideanach	6,784	1,457	-
Obar Neithich & Cinn Chàrdainn (Abernethy & Kincardine) CP	1,123	204	-
Albhaidh (Alvie) CP	541	131	-
Daothal & Ràta Mhurchais (Duthil & Rothiemurchus) CP	2,136	297	-
Lagan (Laggan) CP	621	226	-
Cinn a'Ghiùthsaich & Innis (Kingussie & Insh) CP	2,363	599	-
included in the above			
Cinn a'Ghiùthsaich (Baile Beag) (Kingussie Small Burgh)	1,067	204	-
1951 Bàideanach	6,814	507	5
Obar Neithich & Cinn Chàrdainn (Abernethy & Kincardine) CP	1,099	56	-
Albhaidh (Alvie) CP	488	29	-
Daothal & Ràta Mhurchais (Duthil & Rothiemurchus) CP	2,272	112	1
Lagan (Laggan) CP	562	90	-
Cinn a'Ghiùthsaich & Innis (Kingussie & Insh) CP	2,393	220	4
included in the above			
Cinn a'Ghiùthsaich (Baile Beag) (Kingussie Small Burgh)	1,075	68	4
1961 Bàideanach	6,472	341	4
Obar Neithich & Cinn Chàrdainn (Abernethy & Kincardine) CP	1,008	40	-
Albhaidh (Alvie) CP and CCED	454	22	-
Daothal & Ràta Mhurchais (Duthil & Rothiemurchus) CP	2,191	65	2
Lagan (Laggan) CP	551	57	-
Cinn a'Ghiùthsaich & Innis (Kingussie & Insh) CP	2,268	157	2
included in the above	,		
Cinn a'Ghiùthsaich (Baile Beag) (Kingussie Small Burgh)	1,079	57	-
Obar Neithich (Abernethy) CCED	837	38	-
Coit a'Ghartain (Boat of Garten) CCED / Daothal (Duthil) CCED	458 / 758	4/37	- / -
Cinn a'Ghiùthsaich (Tuath) (Kingussie North) CCED	880	66	-
Cinn a'Ghiùthsaich (Deas) (Kingussie South) CCED	272	34	2
Lagan a Tuath (Laggan North) CCED / Lagan a Deas (Laggan South) CCED	283/230	33/24	-/-
Ràta Mhurchais (Rothiemurchus) CCED	992	26	2
1971 ³⁵ Bàideanach	6,850	345	*
Obar Neithich & Cinn Chàrdainn (Abernethy & Kincardine) CP	890	30	*
Albhaidh (Alvie) CP and CCED / Lagan (Laggan) CP	400 / 395	20/30	*/*
Daothal & Ràta Mhurchais (Duthil & Rothiemurchus) CP	2,840	115	*
Cinn a'Ghiùthsaich & Innis (Kingussie & Insh) CP	2,325	150	*
included in the above	_,	100	
<i>Cinn a'Ghiùthsaich (Baile Beag)</i> (Kingussie Small Burgh)	1,105	80	*
<i>Obar Neithich</i> (Abernethy) CCED	770	25	*
Coit a'Ghartain (Boat of Garten) CCED / Daothal (Duthil) CCED	500/810	20/30	*/*
<i>Cinn a'Ghiùthsaich (Tuath)</i> (Kingussie North) CCED	950	50	*
<i>Cinn a'Ghiùthsaich (Deas)</i> (Kingussie South) CCED	270	20	*
Lagan a Tuath (Laggan North) CCED / Lagan a Deas (Laggan South) CCED	250 / 145	20/10	*/*
Ràta Mhurchais (Rothiemurchus) CCED	1,050	65	*
	,		1

Table 26: Number of persons speaking Gàidhlig between 1921 and 1971 – selected areas (civil parishes, electoral divisions and burghs) in Bàideanach

 $\overline{}^{35}$ Due to rounding of figures to the nearest 0 and 5 it is impossible to provide "Gaelic only" numbers in 1971.

Gaelic and Gaelic only between 1881 and 1971:	Total Po-	Gàidhlig	Gàidhlig
Nàrann ³⁶	pulation	and Eng-	but no
Census /Selected Area		lish	English
1881 (Speaking "habitually" Gaelic) Nàrann	9,481	1.2	280
Inbhir Nàrainn (Nairn) CP -	5,368		70
<i>Crothaigh</i> (Croy) CP (Nairnshire Part)	634		12
Caladar (Cawdor) CP	1,070		39
Àllt Eireann (Auldearn) CP	1,292		50
Àird Chlach (Ardclach) CP	1,117	1	99
included in the above	, .		
Inbhir Nàrainn (Baile Beag) (Nairn Small Burgh)	4,165	3	00
Àllt Eireann (Auldearn) Vi	363	4	14
1891 Nàrann	9,133	1,894	16
Inbhir Nàrainn (Nairn) CP -	5,222	852	5
Crothaigh (Croy) CP (Nairnshire Part)	579	259	6
Caladar (Cawdor) CP	1,026	313	1
Àllt Eireann (Auldearn) CP	1,315	244	3
Àird Chlach (Ardclach) CP	991	226	1
included in the above			
Inbhir Nàrainn (Baile Beag) (Nairn Small Burgh)	4,014	503	4
Àllt Eireann (Auldearn) Vi	364	66	1
1901 Nàrann	9,291	1,325	10
Inbhir Nàrainn (Nairn) CP -	5,732	649	3
Crothaigh (Croy) CP (Nairnshire Part)	570	179	3
Caladar (Cawdor) CP	925	203	1
Àllt Eireann (Auldearn) CP	1,292	154	2
Àird Chlach (Ardclach) CP	772	140	1
included in the above			
Inbhir Nàrainn (Baile Beag) (Nairn Small Burgh)	4,487	391	-
Àllt Eireann (Auldearn) Vi and CCED	313	38	1
Caladar (Cawdor) CCED / Àird Chlach (Ardclach) CCED	371/214	82 / 44	1/-
Gleann Fùirneis (Glenferness) CCED / Allt Mhìgeil (Meikle Burn) CCED	222 / 336	24 / 72	1/-
Muighnis (Moyness) CCED / Bràghaid (Brodie) CCED	446 / 533	60/56	-/1
A'Bhraclaich (Brackla) CCED / Cluanais (Clunas) CCED	318/262	50/80	-/-
Cill Ràthaig (Kilravock) CCED	290	94	4
Canntra (Cantray) CCED	254	76	1
Geadais (Geddes) CCED	351	82	-
Cill Droma (Kildrummie) CCED	455	105	2
Inbhir Nàrainn (Nairn) CCED	439	71	1
1911 Nàrann	9,319	929	2
1921 Nàrann	8,790	537	-
1931 Nàrann	8,294	410	-
1951 Nàrann	8,284	140	-
1961 Nàrann	8,423	144	-
included in the above			
Inbhir Nàrainn (Baile Beag) (Nairn Small Burgh)	4,667	77	-
1971 Nàrann	11,050	175	*
1971 Ivarann	11,000		
<i>Inbhir Narainn (Baile Beag)</i> (Nairn Small Burgh)	11,000	110	*

Table 27: Number of persons speaking Gàidhlig between 1881 and 1971 – selected areas areas (civil and ecclesiastic parishes, electoral divisions, villages and burghs) in Nàrann (Nairn)

³⁶ Figures are provided for areas in the parish boundaries of 1901. Accordingly the figures concerning the county of Nairn are different from old census publications which included also inhabitants of the parishes of Daviot & Dunlichity, Dyke & Moy, Moy & Dalarossie, Petty and Urquhart & Logie Wester in 1881 and 1891.



Gaelic and Gaelic only between 1881 and 1971:	Total Po-	<i>Gàidhlig</i>	<i>Gàidhlig</i>
Moireabh	pulation	and Eng-	but no
Census/Selected Area		lish	English
1881 (Speaking "habitually" Gaelic) <i>Moireabh</i>	43,788	1,0)59
Crombail, Inbhir Ailein & Àlbhaidh (Cromdale, Inverallan & Advie) CP	3,642	80	56
Dìg & A'Mhòigh (Dyke & Moy) CP	1,236	5	3
Aodann na Coille (Edinkillie) CP	1,175	2	8
Dalais (Dallas) CP	915		5
included in the above			
Baile Grannda (Grantown-on-Spey) Vi	1,374	10	8 <i>3</i>
Forrais (Forres) Town	4,030	7	'3
Crombail (Cromdale) EP	1,145	3.	10
Inbhir Ailein (Inverallan) EP	2,497	5.	56
1891 Moireabh	43,453	2,263	12
Crombail, Inbhir Ailein & Àlbhaidh (Cromdale, Inverallan & Advie) CP	3,463	1,230	7
Dìg & A'Mhòigh (Dyke & Moy) CP	1,044	103	_
Aodann na Coille (Edinkillie) CP	983	118	-
Dalais (Dallas) CP	860	29	-
included in the above			
Baile Grannda (Grantown-on-Spey) Vi	1,423	464	4
Forrais (Forres) Town	3,971	251	1
Àlbhaidh (Advie) EP	330	59	-
Crombail (Cromdale) EP	659	226	3
Inbhir Ailein (Inverallan) EP	2,474	945	4
1901 Moireabh	44,800	1,865	2
<i>Crombail, Inbhir Ailein & Àlbhaidh</i> (Cromdale, Inverallan & Advie) CP	3,229	778	2
Dig & A'Mhòigh (Dyke & Moy) CP	1,049	81	-
Aodann na Coille (Edinkillie) CP	869	91	-
Dalais (Dallas) CP	738	25	-
included in the above	730	25	-
Baile Grannda (Grantown-on-Spey) Vi	1,568	338	
Forrais (Forres) Town	4,313	229	-
Àlbhaidh (Advie) EP	321	47	-
Crombail (Cromdale) EP	695	190	_
Inbhir Ailein (Inverallan) EP	2,587	691	2
			1
	43,427	1,213	1
Crombail, Inbhir Ailein & Àlbhaidh (Cromdale, Inverallan & Advie) CP	2,881	441	-
Aodann na Coille (Edinkillie) CP	789	64	-
Dalais (Dallas) CP	656	16	1
included in the above	1 45 1	175	
Baile Grannda (Grantown-on-Spey) Vi	1,451	175	-
Àlbhaidh (Advie) EP	303	21	-
Crombail (Cromdale) EP	575	106	-
Inbhir Ailein (Inverallan) EP	2,003	314	-
1921 Moireabh	41,561	816	-
1931 Moireabh	40,806	533	-
1951 Moireabh	48,218	268	
1961 Moireabh	46,301	247	2
1971 Moireabh	51,500	430	*
<i>Crombail, Inbhir Ailein & Àlbhaidh</i> (Cromdale, Inverallan & Advie) CP	2,465	45	*
included in the above	2,705	75	
Baile Grannda (Grantown-on-Spey) / Crombail (Cromdale) CCED	1,600/865	30/15	*
Zane eranna (erano in or ope), i eroniour (eroniado) celb	1,0007.005	00/10	l

 Table 28: Number of persons speaking Gàidhlig between 1881 and 1971 – selected areas areas (civil and ecclesiastic parishes, electoral divisions, villages and burghs) in Moireabh (Moray)



Gaelic and Gaelic only between 1881 and 1971:	Total Po-	Gàidhlig	Gàidhlig	
Siorrachd Bhanbh	pulation	and Eng-	but no	
Census /Selected Area		lish	English	
1881 (Speaking "habitually" Gaelic) Banbh	62,736	331		
Cill Mhicheil (Kirkmichael) CP	1,073	20	50	
Inbhir Athfhinn (Inveravon) CP	2,568	18		
included in the above				
Tom an t-Sabhail (Tomintoul) Vi	478	7	'9	
Cill Mhicheil (Kirkmichael) RD	387	122		
Tom an t-Sabhail (Tomintoul) RD	686	1.	38	
Inbhir Athfhinn (Inveravon) RD	952	1	1	
Gleann Lìobhait (Glenlivet) RD	1,616		7	
1891 Banbh	64,190	639	3	
Cill Mhìcheil (Kirkmichael) CP	1,043	245	3	
Inbhir Athfhinn (Inveravon) CP	2,319	65	-	
included in the above				
Tom an t-Sabhail (Tomintoul) Vi	506	103	1	
Cill Mhicheil (Kirkmichael) RD	348	97	1	
Tom an t-Sabhail (Tomintoul) RD	695	148	2	
Inbhir Athfhinn (Inveravon) RD	842	28	-	
Gleann Lìobhait (Glenlivet) RD	1,477	37	-	
1901 Banbh	61,488	499	-	
Cill Mhicheil (Kirkmichael) CP	1,035	184	-	
Inbhir Athfhinn (Inveravon) CP	2,201	53	-	
included in the above	,			
Tom an t-Sabhail (Tomintoul) Vi	515	90	-	
Cill Mhicheil (Kirkmichael) RD	353	58	-	
Tom an t-Sabhail (Tomintoul) RD	682	126	-	
Inbhir Athfhinn (Inveravon) RD	760	27	-	
Gleann Lìobhait (Glenlivet) RD	1,441	26	-	
1911 Banbh	61,402	378	-	
Cill Mhicheil (Kirkmichael) CP	879	107	-	
Inbhir Athfhinn (Inveravon) CP	2,017	24	-	
included in the above	,			
Tom an t-Sabhail (Tomintoul) Vi	479	42	-	
Cill Mhicheil (Kirkmichael) RD	242	44	-	
Tom an t-Sabhail (Tomintoul) RD	637	63	-	
Inbhir Athfhinn (Inveravon) RD	754	14	-	
Gleann Lìobhait (Glenlivet) RD	1,263	10	-	
1921 Banbh	57,293	258	-	
1931 Banbh	54,907	159	-	
1951 Banbh	50,148	146	-	
1961 Banbh	44,000	126	3	
1971 ³⁷ Banbh	43,505	305	*	

 Table 29: Number of persons speaking Gàidhlig between 1881 and 1971 – selected areas areas (civil and ecclesiastic parishes, electoral divisions, villages and burghs) in Siorrachd Bhanbh (Banffshire)

³⁷ Due to rounding of figures to the nearest 0 and 5 it is impossible to provide "Gaelic only" numbers in 1971.

Gaelic and Gaelic only between 1881 and 1921:	Total Po-	Gàidhlig	Gàidhlig
Siorrachd Obar Dheathain		0	but no
	pulation	and Eng-	
Census/Selected Area		lish	English
1881 (Speaking "habitually" Gaelic) Siorrachd Obar Dheathain	267,990	80)7
Creichidh & Bràigh Mhàrr (Crathie & Braemar) CP	1,611	2.	59
Gleann Muice, Tulach & Gleann Garthain (Glenmuick, Tullich & Glengairn)	2,109	3	3
Srath Deathain (Strathdon) CP	1,068	2	3
included in the above			
Obar Dheathain (Baile Mòr) (Aberdeen City)	105,189	1.	59
Gleann Garthain (Glengairn) EP	437	2	9
Gleann Muice & Tulach (Glenmuick & Tullich) EP	1,672	4	4
Bràigh Mhàrr (Braemar) EP	859	2.	34
Corr Garaidh (Corgarff) EP	370		1
Creichidh (Crathie) EP	735		5
Srath Deathain (Strathdon) EP	1,068	2	3
1891 Siorrachd Obar Dheathain	281,332	1,534	8
Creichidh & Bràigh Mhàrr (Crathie & Braemar) CP	1,534	319	-
Gleann Muice, Tulach & Gleann Garthain (Glenmuick, Tullich & Glengairn)	2,299	68	-
Srath Deathain (Strathdon) CP	1,183	37	-
included in the above	,		
Bràigh Mhàrr (Braemar) Vi	482	111	-
Obar Dheathain (Baile Mòr) (Aberdeen City)	124,943	653	7
Gleann Garthain (Glengairn) EP	396	37	-
Gleann Muice & Tulach (Glenmuick & Tullich) EP	1,600	27	-
Bràigh Mhàrr (Braemar) EP	835	273	-
Corr Garaidh (Corgarff) EP	371	22	-
Creichidh (Crathie) EP	689	45	-
Srath Deathain (Strathdon) EP	935	19	-
1901 Siorrachd Obar Dheathain	304,439	1,365	8
Creichidh & Bràigh Mhàrr (Crathie & Braemar) CP	1,452	198	-
Gleann Muice, Tulach & Gleann Garthain (Glenmuick, Tullich & Glengairn)	2,469	41	-
Srath Deathain (Strathdon) CP	1,096	19	-
included in the above	,		
Bràigh Mhàrr (Braemar) Vi	516	80	-
Obar Dheathain (Baile Mòr) (Aberdeen City)	153,503	706	6
Gleann Garthain (Glengairn) EP	317	17	-
Gleann Muice (Glenmuick) EP	1,867	22	-
Bràigh Mhàrr (Braemar) EP	846	164	-
Corr Garaidh (Corgarff) EP	333	14	-
Creichidh (Crathie) EP / Srath Deathain (Strathdon) EP	596 / 859	33/5	-/-
1911 Siorrachd Obar Dheathain	312,177	1,129	_
Creichidh & Bràigh Mhàrr (Crathie & Braemar) CP	1,485	123	-
included in the above	1,700		
Bràigh Mhàrr (Braemar) Vi	502	47	-
<i>Obar Dheathain (Baile Mòr)</i> (Aberdeen City)	163,891	602	-
Gleann Garthain (Glengairn) EP	197	14	-
Gleann Muice (Glenmuick) EP	1,805	12	-
Bràigh Mhàrr (Braemar) EP	880	105	-
Corr Garaidh (Corgarff) EP	299	9	_
<i>Creichidh</i> (Crathie) EP	605	18	-
1921 Siorrachd Obar Dheathain	301,016	852	1
included in the above	,		
<i>Obar Dheathain (Baile Mòr)</i> (Aberdeen City)	158,963	484	-
i i i i i i i i j j	· /· ==	i	

 Table 30: Number of persons speaking Gàidhlig between 1881 and 1921 – selected areas areas (civil and ecclesiastic parishes, electoral divisions, villages and burghs) in Siorrachd Obar Dheathain (Aberdeenshire)



Gaelic and Gaelic only between 1931 and 1971:	Total	Gàidhlig	Gàidhlig
Siorrachd Obar Dheathain	Population	and Eng-	but no
Census/Selected Area		lish	English
1931 Siorrachd Obar Dheathain	312,859	776	1
included in the above			
Obar Dheathain (Baile Mòr) (Aberdeen City)	167,258	405	-
1951 Siorrachd Obar Dheathain	327,529	789	3
1961 Siorrachd Obar Dheathain	305,560	753	3
included in the above			
Obar Dheathain (Baile Mòr) (Aberdeen City)	196,087	479	3
1971 Siorrachd Obar Dheathain	445,035	2,100	*
included in the above			
Obar Dheathain (Baile Mòr) (Aberdeen City)	182,070	1,240	*

 Table 31: Number of persons speaking Gàidhlig between 1931 and 1971 – county and city in Siorrachd

 Obar Dheathain (Aberdeenshire)



	Number of persons and percentage of <i>Gàidhlig</i> -speakers in former County Council Electoral Divisions (Inverness-shire) and the County of Nairn							
		n aged 3 ye	ars and ove	r)	-			
	1961/71							
Area	Code	1961	1971	1981	1991	2001		
Cinn a'Ghiuthsaich (Baile Beag)	KI	57	80	44	40	34		
(Kingussie (Small Burgh))		5.5 %	7.5 %	3.7 %	3.3 %	2.3 %		
Lagan a Tuath	LN	33	20	13	18	13		
(Laggan (North) CCED)		11.7 %	8.7 %	5.7 %	7.4 %	4.5 %		
Lagan a Deas	LS	24	10	12	9	6		
(Laggan (South) CCED)		10.4 %	7.4 %	11.9 %	6.4 %	3.1 %		
Cinn a'Ghiuthsaich Tuath	KN	66	50	23	12	19		
(Kingussie (North) CCED)		7.7 %	5.5 %	4.7 %	2.4 %	2.7 %		
Cinn a'Ghiuthsaich Deas	KS	36	20	60	56	62		
(Kingussie (South) CCED)		13.2 %	7.7 %	6.6 %	5.8 %	6.5 %		
Albhaidh	AL	22	20	14	13	7		
(Alvie CCED)		5.0 %	5.3 %	3.4 %	3.2 %	1.6 %		
Ràta Mhurchais	RM	28	65	41	43	30		
(Rothiemurchus CCED)		2.8~%	4.1 %	2.8 %	2.6 %	1.3 %		
Coit a'Ghartain	BG	4	20	6	11	5		
(Boat of Garten CCED)		0.9 %	4.2 %	3.4 %	3.2 %	1.6 %		
Daothal	DU	37	30	13	22	16		
(Duthil CCED)		5.0 %	3.9 %	1.4 %	2.0~%	1.4 %		
Obar Neithich	AN	38	30	25	13	18		
(Abernethy CCED)		4.5 %	4.1 %	4.4 %	2.6 %	2.6 %		
Baile Grannda (Baile Beag)	GS	n/a	30	42	46	51		
(Grantown-on-Spey (Small Burgh))			$2.0 \ \%$	2.6 %	2.1 %	2.4 %		
Crombail (Sgireachd)	CR	n/a	15	11	6	3		
(Cromdale (District))			1.8 %	1.8 %	0.9 %	0.4 %		
Inbhir Nàrainn (Baile Beag)	NB	77	110	123	163	151		
(Nairn (Small Burgh))		1.6 %	1.4 %	1.8 %	2.2 %	1.8 %		
Nàrann Duthaich	NR	67	70	38	33	49		
(Nairn Rural)		$2.0 \ \%$	2.4 %	1.9 %	1.3 %	1.9 %		

Table 32: Number of persons speaking *Gàidhlig* and all *Gàidhlig*-speakers as share of population (agedthree years and over) for pre-1975 county council electoral divisions according to census data from 1961 to2001



	Number and percentage of Gàidhlig-speakers						
Bàideanach							
Map No	Census output areas	1	981	1	991	2001	
01	Dail Chuinnidh (Dalwhinnie)	12	11.6 %	9	6.2 %	6	3.0 %
02	An Lagan (Laggan)	13	5.5 %	18	7.2 %	13	4.3 %
03	Bail' Ùr an t-Slèibh (Newtonmore) a	19	7.4 %	10	3.2 %	22	6.9 %
04	Bail' Ùr an t-Slèibh (Newtonmore) b	19	5.1 %	28	6.0 %	29	5.6 %
05	Bail' Ùr an t-Slèibh (Newtonmore) c	22	7.2 %	18	8.6 %	11	7.4 %
06	Gleann Tromaidh (Glentromie)	7	4.4 %	6	2.8 %	15	5.2 %
07	Cinn a'Ghiùthsaich (Kingussie) a	18	2.5 %	19	2.9 %	16	2.4 %
08	Cinn a'Ghiùthsaich (Kingussie) b	26	5.1 %	21	3.5 %	18	2.1 %
09	Ceann na Creige (Kincraig)	16	5.0 %	6	2.0 %	4	1.2 %
10	An Aghaidh Mhòr (Aviemore) a	34	3.0 %	34	3.0 %	22	1.8 %
11	An Aghaidh Mhòr (Aviemore) b	7	1.9 %	9	1.5 %	8	0.7 %
12	Albhaidh (Alvie)	14	3.3 %	13	3.1 %	7	1.6 %
13	Drochaid Charra (Carrbridge)	12	2.8 %	19	3.3 %	11	1.5 %
14	Coit a'Ghartain (Boat of Garten)	6	1.4 %	11	2.3 %	5	0.8 %
15	Cinn Drochaid (Nethy Bridge)	25	4.4 %	13	2.5 %	18	2.5 %
16	Drochaid Thulnain (Dulnain Bridge)	1	0.2 %	3	0.7 %	5	1.1 %

Table 33: Number and percentage of Gàidhlig-speakers for census output areas in Bàideanach (Badenoch)according to data from 1981 to 2001

	Bàideanach: Gàidhlig-speaking in Age Groups (1971-2001)									
Age group	197	^{71 38}	19	81	- 19	1991)01		
0-2	n/a	n/a	n/a	n/a	n/a	n/a	3	1.1 %		
3-4	-	-	1	0.8 %	12	6.5 %	3	1.5 %		
5-24	65	3.2 %	51	2.6 %	51	2.3 %	47	2.5 %		
25-44	80	4.8 %	56	3.2 %	54	2.3 %	50	2.1 %		
45-64	80	5.0 %	68	4.8 %	72	3.7 %	65	2.6 %		
65 +	120	11.7 %	75	7.8 %	48	3.9 %	39	2.5 %		
Total (3 years	345	5.3 %	251	4.0 %	237	3.1 %	204	2.4 %		
and over)										
Born in Scotland	n/a	n/a	239	4.4 %	218	3.6 %	187	2.9 %		

Table 34: Number and percentage of Gàidhlig-speakers in different age groups in Bàideanach(Badenoch) between 1971 and 2001



³⁸ Numbers in 1971 were rounded to the nearest 0 or 5.

	Number and percentage of <i>Gàidhlig-</i> speakers ³⁹ Nàrann & Srath Spè							
Map No	Civil parish	1	981	1991		2	001	
51	Crothaigh (Croy)	5	1.9 %	11	3.1 %	11	2.4 %	
52	Caladar (Cawdor)	21	3.6 %	6	0.8 %	13	2.1 %	
53	Àllt Eireann (Auldearn)	8	0.9 %	16	1.4 %	18	1.6 %	
54	Àird Chlach (Ardclach)	4	1.6 %	I	-	7	1.6 %	
55	Inbhir Nàrainn (Nairn)	123	1.7 %	163	2.1 %	151	1.7 %	
56	Baile Grannda (Grantown-on-Spey) a	15	2.1 %	20	2.0 %	26	2.8 %	
57	Baile Grannda (Grantown-on-Spey) b	15	3.5 %	12	1.7 %	12	1.9 %	
58	Baile Grannda (Grantown-on-Spey) c	12	2.3 %	14	2.4 %	13	2.2 %	
59	Crombail (Cromdale)	11	1.7 %	6	0.9 %	3	0.4 %	

Table 35: Number and percentage of Gàidhlig-speakers for selected areas in Nàrann (Nairn) and Srath Spè(Strathspey) between 1981 and 2001

Nà	ìrann & S	rath Spè: C	<i>Gàidhlig-</i> sp	peaking in	Age Grou	ps (1971-2	001)	
Age group	19'	71 ⁴⁰	19	81	19	1991)01
						<u> </u>		
0-2	n/a	n/a	n/a	n/a	n/a	n/a	1	0.2 %
3-4	1	0.2 %	-	-	6	1.9 %	9	2.8 %
5-24	49	1.0 %	33	0.9 %	39	1.1 %	29	0.9 %
25-44	68	1.9 %	75	2.4 %	70	1.9 %	57	1.6 %
45-64	59	2.3 %	61	2.3 %	75	2.4 %	75	1.9 %
65 +	43	2.5 %	45	2.1 %	58	2.3 %	80	2.9 %
Total (3 years	220	1.7 %	214	1.8 %	248	1.9 %	250	1.8 %
and over)								
Born in Scotland	n/a	n/a	197	2.0 %	229	2.1 %	227	2.0 %

Table 36: Number and percentage of Gàidhlig-speakers in different age groups in Nàrann & Srath Spè(Nairn & Strathspey) according to data from 1971 to 2001

⁴⁰ Numbers in 1971 were rounded to the nearest 0 or 5. The * for the age group between 3 and 4 means less than three *Gàidhlig*-speaking children and possibly zero. Distribution in age groups was calculated on the basis of county-wide data about Nairnshire and Morayshire – no local census information was published for these counties in 1971.



³⁹ Statistical base is the population aged 3 years and over for 1981 and 1991 and the total population in 2001.

		Knowledge of <i>Gàidhlig</i> in 2001								
Map No.	Output Area	Young age (0-24)		All ages		Difference (Language viability indicator)	Born in Scotland (Language community indicator)			
01	Dail Chuinnidh (Dalwhinnie)	-	-	9	4.6 %	- 4.6 %	4.4 %			
02	An Lagan (Laggan)	4	5.9 %	22	7.3 %	- 1.4 %	10.0 %			
03	<i>Bail' Ùr an t-Slèibh a</i> (Newtonmore) a	12	18.5 %	31	9.7 %	+ 8.8 %	11.7 %			
04	<i>Bail' Ùr an t-Slèibh b</i> (Newtonmore) b	17	12.1 %	40	7.8 %	+ 4.3 %	8.3 %			
05	<i>Bail' Ùr an t-Slèibh c</i> (Newtonmore) c	5	17.2 %	12	8.1 %	+ 9.1 %	8.9 %			
06	Gleann Tromaidh (Glentromie)	6	9.2 %	19	6.6 %	+ 2.6 %	8.6 %			
07	<i>Cinn a'Ghiuthsaich a</i> (Kingussie) a	3	1.7 %	23	3.4 %	- 1.7 %	4.4 %			
08	<i>Cinn a'Ghiuthsaich b</i> (Kingussie) b	3	1.4 %	32	4.4 %	- 3.0 %	5.4 %			
09	Ceann na Creige (Kincraig)	-	-	5	1.4 %	- 1.4 %	2.2 %			
10	An Aghaidh Mhòr a (Aviemore) a	7	2.0 %	45	3.8 %	- 1.8 %	4.0 %			
11	An Aghaidh Mhòr b (Aviemore) b	3	1.1 %	19	1.9 %	- 0.8 %	1.8 %			
12	Albhaidh (Alvie)	2	1.4 %	15	3.3 %	- 1.9 %	4.7 %			
13	Drochaid Charra (Carrbridge)	-	-	21	2.8 %	- 2.8 %	3.5 %			
14	<i>Coit a'Ghartain</i> (Boat of Garten)	1	0.7 %	19	3.1 %	- 2.4 %	3.6 %			
15	Cinn Drochaid (Nethy Bridge)	3	1.9 %	24	3.6 %	- 1.7 %	4.4 %			
16	Drochaid Thulnain (Dulnain Bridge)	1	0.9 %	8	1.7 %	- 0.8 %	1.5 %			

 Table 37: Intergenerational viability and Gàidhlig-speakers born in Scotland in Bàideanach (Badenoch) according to census data of 2001



		Knowledge of <i>Gàidhlig</i> in 2001								
Map No.	Output Area	Young age (0-24)		All ages		Difference (Language viability indicator)	Born in Scotland (Language community indicator)			
51	Crothaigh (Croy)	5	3.7 %	17	3.0 %	+ 0.7 %	4.3 %			
52	<i>Caladar</i> (Cawdor)	4	2.0 %	20	3.2 %	- 1.2 %	3.0 %			
53	Àllt Eireann (Auldearn)	4	1.2 %	28	2.5 %	- 1.3 %	3.0 %			
54	Àird Chlach (Ardclach)	2	1.6 %	16	3.8 %	- 2.2 %	4.4 %			
55	Inbhir Nàrainn (Nairn)	28	1.1 %	233	2.6 %	- 1.5 %	3.0 %			
56	Baile Grannda (Grantown-on-Spey) a	6	2.1 %	31	3.3 %	- 1.2 %	3.7 %			
57	Baile Grannda (Grantown-on-Spey) b	4	2.5 %	22	3.4 %	- 0.9 %	4.0 %			
58	Baile Grannda (Grantown-on-Spey) c	3	2.3 %	16	2.7 %	- 0.4 %	3.5 %			
59	<i>Crombail</i> (Cromdale)	2	1.0 %	11	1.4 %	- 0.4 %	1.6 %			

Table 38: Intergenerational viability and Gàidhlig-speakers born in Scotland in Nàrann & Srath Spè (Nairn
& Strathspey) according to census data of 2001



II. Literature and Data Sources

Am Bratach (1992-2008): *Monthly Community Newspaper for Northwest-Sutherland. Srath Nabhair* (Strathnaver), Sutherland, 1992-2008.

An Comunn Gaidhealach (1936): Report of the Special Committee on the Teaching of Gaelic in Schools and Colleges. An Comunn Gaidhealach, 1936.

Borgstrøm, Carl Hj. (1940): A Linguistic Survey of the Gaelic Dialects of Scotland. Vol. I. The Dialects of the Outer Hebrides. Norsk Tidsskrift for Sprogvidenskap. Norwegian Universities Press, Oslo, 1940.

Borgstrøm, Carl Hj. (1941): A Linguistic Survey of the Gaelic Dialects of Scotland. Vol. II. The Dialects of Skye and Ross-shire. Norsk Tidsskrift for Sprogvidenskap. Norwegian Universities Press, Oslo, 1941.

Campbell, John L. (1950): Gaelic in Scottish Education and Life, Past, Present, and Future. Second Edition, Revised and Extended. Saltire Society, Edinburgh, 1950.

Carmichael, Alexander (1899): Introduction. Carmina Gadelica, Vol. I, Edinburgh, 1899.

Comhairle nan Sgoiltean Araich (1992-2004): *Aithisg na Bliadhna – Annual Report (several volumes 1992/1993 to 2003/2004)*. Inbhirnis (Inverness), 1992-2004.

Comunn na Gàidhlig (1992): *Plana Leasachaidh Deich Bliadhna airson na Gàidhlig ann an Iar Thuath Chataibh (A Ten Year Gaelic Development Plan for North & West Sutherland).* Buidheann Obrach Gàidhlig Iar Thuath Chataibh (North West Sutherland Gaelic Working Group). *Comunn na Gàidhlig, Ceann Loch Biorbhaidh* (Kinlochbervie), 1992.

Comunn na Gàidhlig (1998-2002): Number of Pupils in Gaelic Medium Education in Scotland (Primary, Secondary and Nursery Classes) and Number of Pupils in Secondary Education Learning Gaelic (as Fluent Speakers or Learners) for School Years 1998-1999 to 2001/2002 Inclusively. Compiled by Gaelic Dept, University of Strathclyde, Jordanhill Campus. Inbhirnis (Inverness), 1998-2002.

Crofters Commission (1883): Minutes of Evidence and Report of the Crofters' Commission. 1883.

Dè tha dol? (1982-2008): Monthly Community Newspaper for Ardnamurchan and Moidart. Ath Tharracaill (Acharacle), Argyll, 1982-2008.

Dixon, John H. (1886): *Gairloch and Guide to Loch Maree*. Co-operative Printing Company Limited. Edinburgh, 1886, reprinted in 1974 by Gairloch Parish Branch, Ross and Cromarty Heritage Society.

Dorian, Nancy C. (1978): *East Sutherland Gaelic: The Dialect of the Brora, Golspie, and Embo Fishing Communities.* Dublin Institute for Advanced Studies, Dublin, 1978.

Dorian, Nancy C. (1981): Language Death: The Life Cycle of a Scottish Gaelic Dialect. University of Pennsylvania Press, Philadelphia, 1981.



Dorian, Nancy C. (1996): *Personal-pattern Variation in East Sutherland Gaelic*. In: Scottish Gaelic Studies, Vol. XVII, Special Volume: Feill-sgribhinn do Ruaraidh MacThomais (Festschrift for Professor D S Thompson), University of Aberdeen, 1996.

Dunn, Catherine M. & A. G. Boyd Robertson (1989): *Gaelic in Education*. In: Gillies, William (ed.): *Gaelic and Scotland – Alba agus a'Ghàidhlig*. Edinburgh University Press, Edinburgh, 1989.

Duwe, Kurt (1977): *Die gälische Sprache im heutigen Schottland*. In: Europa Ethnica. Vol. 2/1977, Verlag Wilhelm Braumüller, Wien, 1977.

Duwe, Kurt (1978): Sprache und Nationalbewegung im heutigen Wales. In: Europa Ethnica. Vol. 1/1978, Verlag Wilhelm Braumüller, Wien, 1978.

Duwe, Kurt (1987): Beschränkte Kulturautonomie – ihre Möglichkeiten und Grenzen – aufgezeigt an den Erfahrungen in Schottland und Wales. In: Kurt Duwe (ed.) Regionalismus in Europa. Band 4 aus der Reihe: Demokratie, Ökologie, Föderalismus. Verlag Peter Lang, Frankfurt am Main Bern New York Paris, 1987.

Duwe, Kurt (1987): Schottland: Die historische Entwicklung einer widersprüchlichen Nation. In: Kurt Duwe (ed.) Regionalismus in Europa. Band 4 aus der Reihe: Demokratie, Ökologie, Föderalismus. Verlag Peter Lang, Frankfurt am Main Bern New York Paris, 1987.

Duwe, Kurt (1987): *Kulturelle Identität als Grundlage autonomistischer Strömungen*. In: Kurt Duwe (ed.) Regionalismus in Europa. Band 4 aus der Reihe: Demokratie, Ökologie, Föderalismus. Verlag Peter Lang, Frankfurt am Main Bern New York Paris, 1987.

Duwe, Kurt (2003-2008): Gàidhlig (Scottish Gaelic) Local Studies. 27 volumes. Electronic publications: <u>http://www.linguae-celticae.org/GLS_english.htm</u>. Wedel/Hamburg, 2003-2008.

Duwe, Kurt (2005-2008): 1891 Gàidhlig (Scottish Gaelic) Local Profiles. Individual fact-sheets. Electronic publications: <u>http://www.linguae-celticae.org/GLP_english.htm</u>. Wedel/Hamburg, 2005-2008.

Gaelic Society of Inverness (1888): Transactions of the Gaelic Society of Inverness, Vol. 15, 1888.

General Register Office, Edinburgh (1953-54): Census 1951. Report on the Fifteenth Census of Scotland. Vol. I. County Reports. Parts 7 (Argyll), 11 (Bute), 18 (Inverness), 26 (Perth & Kinross), 28 (Ross & Cromarty), 32 (Sutherland). Edinburgh, Her Majesty's Stationery Office (HMSO), 1953-1954.

General Register Office, Edinburgh (1954): Census 1951. Report on the Fifteenth Census of Scotland. Vol. III. General Volume. Population, Age, Sex and Conjugal Condition, Birthplace and Nationality, Gaelic-speaking Population and Housing (Houses, Households and Household Conveniences). Edinburgh, Her Majesty's Stationery Office (HMSO), 1954.

General Register Office, Edinburgh (1966): Census 1961 Scotland. Vol. VII. Gaelic, Edinburgh, Her Majesty's Stationery Office (HMSO), 1966.

General Register Office, Edinburgh (1966): Census 1961 Scotland. Gaelic, Supplementary Leaflet, Edinburgh, Her Majesty's Stationery Office (HMSO), 1966.



General Register Office, Edinburgh (1975): Census 1971 Gaelic Report. Her Majesty's Stationery Office, Edinburgh, 1975.

General Register Office, Edinburgh (1975): Census 1971 Unpublished Tables. No.800 (Enumerated Population by those Speaking, Reading and Writing Gaelic, by Age and Sex for all Counties except Argyll, Inverness, Perth, Ross & Cromarty and Sutherland) and No. 801 (Enumerated Population by those Speaking, Reading and Writing Gaelic, by Age and Sex for Remaining Local Authority Areas in Perth County and Remaining County Council Electoral Divisions in the Counties of Argyll, Inverness, and Ross & Cromarty). Her Majesty's Stationery Office, Edinburgh, 1975.

General Register Office, Edinburgh (1975): Index of Scottish Place Names from 1971 Census, with Location and Population (over 100 Persons) Scotland. Her Majesty's Stationery Office, Edinburgh, 1975.

General Register Office, Edinburgh (1976): Census 1971 Scotland. Report for Highland Region and Orkney, Shetland and Western Isles Islands Areas. Her Majesty's Stationery Office, Edinburgh, 1976.

General Register Office Scotland (1983): Census 1981 Gaelic Report. Edinburgh, Her Majesty's Stationery Office (HMSO), 1983.

General Register Office Scotland (1983): Census 1981 Small Areas Statistics Table 40 (Output Areas and Civil Parishes), Highland, Western Isles, Argyll & Bute, Dumbarton, Perth & Kinross, and selected areas in North Ayrshire, Moray, and Kincardine & Deeside. Edinburgh, GROS, 1983.

General Register Office Scotland (1994): 1991 Census – Cunntas-sluaigh 1991. Gaelic Language A'Ghàidhlig. Scotland Alba. Edinburgh, Her Majesty's Stationery Office (HMSO), 1994.

General Register Office Scotland (1994): 1991 Census – Cunntas-sluaigh 1991. Topic Monitor for Gaelic Language Scotland. Pàipear Comhairleachaidh Cuspaireil Gàidhlig Alba. Government Statistical Service, Edinburgh, 1994.

General Register Office Scotland (1994): Census 1991 Small Areas Statistics Table 67s (Output Areas, Civil Parishes, Electoral Wards). Highland, Western Isles, Argyll & Bute, Dumbarton, Perth & Kinross, and selected areas in North Ayrshire, Moray, and Kincardine & Deeside. Edinburgh, General Register Office Scotland, Edinburgh 1994.

General Register Office Scotland (1994): 1991 Census. Monitors for Wards (Electoral Divisions) and Civil Parishes in Western Isles Islands Area, Highland Region, Tayside Region, Central Region and Strathclyde Region. (Five separate volumes). Government Statistical Service, Edinburgh, 1994.

General Register Office Scotland (1995): 1991 Census. Monitor for Inhabited Islands. Scotland. Government Statistical Service, Edinburgh, 1995.

General Register Office Scotland (2003): Census 2001 Small Areas Statistics Table 206 (Output Areas, Civil Parishes, Inhabited Islands); Univariate Table 12 (Output Areas, Civil Parishes), Key Statistics Table 6 (Output Areas, Civil Parishes, Inhabited Islands), Standard Table 206 (Statistical Wards), Theme Table T27 (Council Areas). General Register Office Scotland, Edinburgh, 2003.

General Register Office Scotland (2003): Scottish Census Results OnLine (SCROL): Population Profiles (Information on Gaelic): Percentage of Total Population Speaking Gaelic – of Those Speaking Gaelic Percentage Born Outside Scotland. Information provided via <u>http://www.scrol.gov.uk</u>, General Register Office for Scotland, Edinburgh, 2003.

Gillies, William (1993): *Scottish Gaelic*. In: The Celtic Languages. Ball, Martin J. & James Fife (eds.). Routledge, New York, 1993.

Grant, N. (1996): *Gaelic and Education in Scotland – Developments and Perspectives*. In: Scottish Gaelic Studies, Vol. XVII, Special Volume: Feill-sgribhinn do Ruaraidh MacThomais (Festschrift for Professor D S Thompson), University of Aberdeen, 1996.

Highland Council (2008): School Statistics 2000/2001 to 2007/2008: Pupils in Gaelic Medium Units. Information provided via <u>http://www.highland.gov.uk</u>. Inverness, 2008.

Holmer, Nils M. (1938): *Studies in Argyllshire Gaelic*. Skrifter Utgivna av K. Humanistika Vetenskaps-Samfundet i Uppsala. Uppsala, 1938.

Holmer, Nils M. (1957): The Gaelic of Arran. Dublin Institute for Advanced Studies, Dublin, 1957.

Holmer, Nils M. (1962): The Gaelic of Kintyre. Dublin Institute for Advanced Studies, Dublin, 1962.

James, Clive (1989): *What Future for Scottish Gaelic Speaking Communities?* Discussion Papers in Geolinguistics No. 14, Dept of Geography and Recreation Studies. Staffordshire Polytechnics, 1989.

James, Clive (1991): *Tiriodh agus Colla. A Social and Economic Geolinguistic Study.* Caeathro, Caernarfon, Cymru (Wales), 1991.

Johnstone, Richard (1994): *The Impact of Current Developments to Support the Gaelic language – Review of Research.* CILT in collaboration with Scottish CILT, Stirling, 1994.

Johnstone, Richard, Wynne Harlen, Morag MacNeil, Bob Stradling & Graham Thorpe (1999): *The Attainment of Pupils Receiving Gaelic-medium Primary Education in Scotland*. Scottish CILT on behalf of the Scottish Executive Education Department, Stirling, 1999.

Kennedy, Michael (2002): *Gaelic Nova Scotia. An Economic, Cultural, and Social Impact Study.* Nova Scotia Museum. Curatorial Report No. 97. Halifax, Nova Scotia, Canada, 2002.

Macrow, Brenda G. (1953): Torridon Highlands. The Regional Books. Robert Hale Ltd., London, 1953.

MacDonald, Kenneth D. (1968): *The Gaelic Language, its Study and Development*. In: Thomson, Derrick S. and Ian Grimble (eds.): *The Future of the Highlands*. Routledge & Kegan Paul, London, 1968.

MacDonald, Sharon (1997): Reimagining Culture. Histories, Identities and the Gaelic Renaissance. Berg, Oxford New York, 1997.

MacKenzie, Hector L. (1978): *Gaelic in Kintyre*. Kintyre Magazine, Kintyre Antiquarian and Natural History Society, No. 31, Campbeltown, 1978.



MacKinnon, Kenneth K. (1974): The Lion's Tongue. Club Leabhar, Inbhirnis (Inverness), 1974.

MacKinnon, Kenneth (1977): Language, Education & Social Processes in a Gaelic Community. Routledge & Kegan Paul, London, Henley & Boston, 1977.

MacKinnon, Kenneth (1978): Gaelic in Scotland 1971: Some Sociological and Demographic Considerations of the Census Report for Gaelic. Hatfield Polytechnics, 1978.

MacKinnon, Kenneth (**1984**): 1981 Census. Gaelic in the Highland Region. An Comann Gaidhealach, 1984.

MacKinnon, Kenneth (1988): *Gaelic Language-maintenance and Viability in the Isle of Skye*. Hatfield Polytechnic, Hartford, 1988.

MacKinnon, Kenneth (1990): Language-maintenance and Viability in Gaelic-speaking Communities: Skye and the Western Isles in the 1981 Census. In: Scottish Gaelic Studies Vol. XVI, University of Aberdeen, 1990.

MacKinnon, Kenneth (1991): Gaelic: A Past & Future Prospect. Saltire Society. Edinburgh, 1991.

MacKinnon, Kenneth (1991): *The Gaelic Speech Community*. In: Alladina, Safder and Viv Edwards (eds.): Multilingualism in the British Isles: The Older Mother Tongues of Europe. Longman Linguistics Library, Longman. London and New York, 1991.

MacKinnon, Kenneth (1993): Scottish Gaelic Today: Social History and Contemporary Status. In: The Celtic Languages. Ball, Martin J. & James Fife (eds.). Routledge, New York, 1993.

MacKinnon, Kenneth (1996): *Social Class and Gaelic Language Abilities in the 1981 Census.* In: Scottish Gaelic Studies, Vol. XVII, Special Volume: Feill-sgribhinn do Ruaraidh MacThomais (Fest-schrift for Professor D S Thompson), University of Aberdeen, 1996.

MacLeod, Donald J. (1976): *Gaelic in Public Life – A`Ghàidhlig am Beatha Fhollaiseach an t-Sluaigh.* In: Thomson, Derrick S. (ed.): *Gàidhlig ann an Albainn. Gaelic in Scotland.* Gairm, Glaschu (Glasgow), 1976.

MacLeod, Donald J. (2003): An Historical Overview. In: Nicolson, Margaret and Matthew MacIver (eds.): Gaelic Medium Education. No. 10 of the Series on Policy and Practice in Education. Dunedin Academic Press, Edinburgh, 2003.

MacLeod, Finlay (1976): *Na Bun-sgoiltean - The Primary Schools*. In: Thomson, Derrick S. (ed.): *Gàidhlig ann an Albainn. Gaelic in Scotland*. Gairm, Glaschu (Glasgow), 1976.

MacLeod, Murdo (1976): A'Ghàidhlig anns na h-Àrd-sgoiltean – Gaelic in Secondary Schools. In: Thomson, Derrick S. (ed.): Gàidhlig ann an Albainn. Gaelic in Scotland. Gairm, Glaschu (Glasgow), 1976.



McLeod, Wilson (2001): *Gaelic in the New Scotland: Politics, Rhetoric and Public Discourse.* JEMIE Journal on Ethnopolitics and Minority Issues in Europe, Issue 02/2001. European Centre for Minority Issues (ECMI), Flensburg, Germany, 2001.

McLeod, Wilson (2003): *Gaelic Medium Education in the International Context*. In: Nicolson, Margaret and Matthew MacIver (eds.): Gaelic Medium Education. No. 10 of the Series on Policy and Practice in Education. Dunedin Academic Press, Edinburgh, 2003.

Mercer, John (1974): Hebridean Islands. Colonsay, Gigha, Jura. Blackie & Son Ltd. Glasgow and London, 1974.

Mitchell, Ian (1994): *How the North's Linguistic Frontier was Re-drawn*. West Highland Free Press, 1994.

Murray, John and Catherine Morrison (1984): *Bilingual Primary Education in the Western Isles, Scotland.* Report of the Bilingual Education Project 1975-81. Acair, Stornoway, 1984.

Murray, John (1989): *Gaelic Education and the Gaelic Community*. In: Gillies, William (ed.): *Gaelic and Scotland – Alba agus a'Ghàidhlig*. Edinburgh University Press, Edinburgh, 1989.

Newton, Michael (1999): *Bho Chluaidh gu Calasraid* (From the Clyde to Callander). Acair, Steòrnabhagh (Stornoway), 1999.

Nicolson, Margaret & Matthew MacIver (2003): *Contexts and Futures*. In: Nicolson, Margaret and Matthew MacIver (eds.): Gaelic Medium Education. No. 10 of the Series on Policy and Practice in Education. Dunedin Academic Press, Edinburgh, 2003.

Nisbet, John (1963): *Bilingualism and the School*. In: Scottish Gaelic Studies Vol. X, Pt. 5, University of Aberdeen, 1963.

Nisbet, Jean (2003): *Managing Provision: The School Perspective.* In: Nicolson, Margaret and Matthew MacIver (eds.): Gaelic Medium Education. No. 10 of the Series on Policy and Practice in Education. Dunedin Academic Press, Edinburgh, 2003.

Oban Times (1992-2005): *Weekly Community Newspaper* (covering the western Highlands and Islands of Scotland). Oban, Argyll, 1992-2005.

Roberton, Tim (2004): Moidart. Comann Eachdraidh Mùideart (Moidart Local History Group), 2004.

Robertson, Boyd (2001): *Regional Languages in Europe – Gaelic in Scotland.* In: Multilingualism Matters 118. The Other Languages of Europe. Demographic, Sociolinguistic and Educational Perspectives. Extra, Guus & Durk Gorter (eds.), Multilingual Matters Ltd., 2001.

Scotland, Census Office (1882): Gaelic Census (Scotland). Return of the numbers of Gaelic speaking people of Scotland, by Counties, Parishes and Registration Districts, under the Scottish Census 1881. Ordered, by The House of Commons. Census Office, Edinburgh 1882.

Scotland, Census Office (1883): *Ninth Decennial Census of the Population of Scotland, 1881. Vol. I. - Report.* Her Majesty's Stationery Office (HMSO), Edinburgh 1883.



Scotland, Census Office (1883): Ninth Decennial Census of the Population of Scotland, 1881. Vol. I. -Table I. Scotland in Civil Counties and Parishes showing the Number of Families, Houses, Population, Persons Speaking Gaelic, and Rooms with Windows, in 1881 and Corresponding Particulars in 1871. Her Majesty's Stationery Office (HMSO), Edinburgh 1883.

Scotland, Census Office (1883): Ninth Decennial Census of the Population of Scotland, 1881. Vol. I. -Table II. Scotland in Civil Counties with their Ecclesiastic Sub-divisions, showing the Number of Families, Houses, Population, Persons Speaking Gaelic, and Rooms with Windows, in 1881. Her Majesty's Stationery Office (HMSO), Edinburgh 1883.

Scotland, Census Office (1883): Ninth Decennial Census of the Population of Scotland, 1881. Vol. I. -Table III. Scotland in Civil Counties, with their Town, Village, and Rural Groups, showing the Number of Families, Houses, Population, Persons Speaking Gaelic, and Rooms with Windows, in 1881 and Corresponding Population in 1871. Her Majesty's Stationery Office (HMSO), Edinburgh 1883.

Scotland, Census Office (1883): Ninth Decennial Census of the Population of Scotland, 1881. Vol. I. -Table IV. The Inhabited Islands of Scotland, showing the Number of Families, Houses, Population, Persons Speaking Gaelic, and Rooms with Windows in 1881, with the Corresponding Number of Persons in 1871. Her Majesty's Stationery Office (HMSO), Edinburgh 1883.

Scotland, Census Office (1883): Ninth Decennial Census of the Population of Scotland, 1881. Vol. I. -Table V. Parliamentary, Royal, and Police Burghs in Scotland showing the Number of Families, Houses, Population, Persons Speaking Gaelic, and Rooms with Windows; also the Parliamentary Districts of Burghs and Counties, with the Number of Electors on the Roll, and Members returned to Parliament in 188.. Her Majesty's Stationery Office (HMSO), Edinburgh 1883.

Scotland, Census Office (1883): Ninth Decennial Census of the Population of Scotland, 1881. Vol. I. -Table VIII. Scotland in Registration Counties and Registration Districts, showing the Number of Families, Houses, Population, Persons Speaking Gaelic, and Rooms with Windows in 1881, and Corresponding Particulars in 1871. Her Majesty's Stationery Office (HMSO), Edinburgh 1883.

Scotland, Census Office (1883): Ninth Decennial Census of the Population of Scotland, 1881. Vol. I. -Table IX. Scotland in School Board Counties Districts, showing the Number of Families, Houses, Population, Persons Speaking Gaelic, and Rooms with Windows in 1881. Her Majesty's Stationery Office (HMSO), Edinburgh 1883.

Scotland, Census Office (1883): Ninth Decennial Census of the Population of Scotland, 1881. Vol. I. -Table IX. Scotland in School Board Counties Districts, showing the Number of Families, Houses, Population, Persons Speaking Gaelic, and Rooms with Windows in 1881. Her Majesty's Stationery Office (HMSO), Edinburgh 1883.

Scotland, Census Office (1892): Tenth Decennial Census of the Population of Scotland, 1891. Vol. II – Part I. Ages of the Population, Ages of the Children and Scholars, Civil or Conjugal Condition, Birthplaces. Her Majesty's Stationery Office (HMSO), Edinburgh 1892.

Scotland, Census Office (1893): Tenth Decennial Census of the Population of Scotland, 1891. Vol. I. – Table I. Scotland in Civil Counties and Parishes Showing the Number of Families, Houses, Population, Persons Speaking Gaelic, and Rooms with Windows in 1891, and Corresponding Particulars in 1881. Her Majesty's Stationery Office (HMSO), Edinburgh 1893.



Scotland, Census Office (1893): Tenth Decennial Census of the Population of Scotland, 1891. Vol. I. – Table II. Scotland in Civil Counties with their Ecclesiastical Sub-divisions, Showing the Number of Families, Houses, Population, Persons Speaking Gaelic, and Rooms with Windows in 1891. Her Majesty's Stationery Office (HMSO), Edinburgh 1893.

Scotland, Census Office (1893): Tenth Decennial Census of the Population of Scotland, 1891. Vol. I. – Part III. Scotland in Civil Counties with their Town, Village, and Rural Groups, Showing the Number of Families, Houses, Population, Persons Speaking Gaelic, and Rooms with Windows in 1891. Her Majesty's Stationery Office (HMSO), Edinburgh 1893.

Scotland, Census Office (1893): Tenth Decennial Census of the Population of Scotland, 1891. Vol. I. – Table IV. The Inhabited Islands of Scotland Showing the Number of Families, Houses, Population, Persons Speaking Gaelic, and Rooms with Windows in 1891, with the Corresponding Number of Persons in 1881. Her Majesty's Stationery Office (HMSO), Edinburgh 1893.

Scotland, Census Office (1893): Tenth Decennial Census of the Population of Scotland, 1891. Vol. I. – Part V. Parliamentary, Royal, and Police Burghs in Scotland Showing the Number of Families, Houses, Population, Persons Speaking Gaelic, and Rooms with Windows in 1891. Her Majesty's Stationery Office (HMSO), Edinburgh 1893.

Scotland, Census Office (1893): Tenth Decennial Census of the Population of Scotland, 1891. Vol. I. – Table VIII. Scotland in Registration Counties and Registration Districts Showing the Number of Families, Houses, Population, Persons Speaking Gaelic, and Rooms with Windows in 1891 and Corresponding Particulars in 1881. Her Majesty's Stationery Office (HMSO), Edinburgh 1893.

Scotland, Census Office (1893): Tenth Decennial Census of the Population of Scotland, 1891. Vol. I. – Table IX. Scotland in School Board Counties and Districts Showing the Number of Families, Houses, Population, Persons Speaking Gaelic, and Rooms with Windows in 1891. Her Majesty's Stationery Office (HMSO), Edinburgh 1893.

Scotland, Census Office (1902): Eleventh Decennial Census of the Population of Scotland, 1901. Vol. I. – Table I. Scotland in Civil Counties and Parishes Showing the Number of Families, Houses, Population, Persons Speaking Gaelic, and Rooms with Windows in 1901, and Corresponding Particulars in 1891. His Majesty's Stationery Office (HMSO), Edinburgh 1902.

Scotland, Census Office (1902): Eleventh Decennial Census of the Population of Scotland, 1901. Vol. I. – Table II. Scotland in Registration Counties and Registration Districts Showing the Number of Families, Houses, Population, Persons Speaking Gaelic, and Rooms with Windows in 1901, and Corresponding Particulars in 1891. His Majesty's Stationery Office (HMSO), Edinburgh 1902.

Scotland, Census Office (1902): Eleventh Decennial Census of the Population of Scotland, 1901. Vol. I. – Table III. Scotland in School Board Counties and Districts, Showing the Number of Families, Houses, Population, Persons Speaking Gaelic, and Rooms with Windows in 1901, with the Explanation of the Difference between the Civil and School Board Counties. His Majesty's Stationery Office (HMSO), Edinburgh 1902.

Scotland, Census Office (1902): Eleventh Decennial Census of the Population of Scotland, 1901. Vol. I. – Table IV. Scotland in Civil Counties with their Ecclesiastical Sub-divisions, Showing the Number of



Families, Houses, Population, Persons Speaking Gaelic, and Rooms with Windows in 1901. His Majesty's Stationery Office (HMSO), Edinburgh 1902.

Scotland, Census Office (1902): Eleventh Decennial Census of the Population of Scotland, 1901. Vol. I. – Table VII. The Municipal and Police Burghs of Scotland Showing the Number of Families, Houses, Population, Persons Speaking Gaelic, and Rooms with Windows in 1901, with the Corresponding Number of Persons in 1891. His Majesty's Stationery Office (HMSO), Edinburgh 1902.

Scotland, Census Office (1902): Eleventh Decennial Census of the Population of Scotland, 1901. Vol. I. – Table VIII. Municipal Wards of Burghs so Subdivided (Arranged Alphabetically), Showing the Number of Families, Houses, Population, Persons Speaking Gaelic, and Rooms with Windows in 1901. His Majesty's Stationery Office (HMSO), Edinburgh 1902.

Scotland, Census Office (1902): Eleventh Decennial Census of the Population of Scotland, 1901. Vol. I. – Table IX. County Districts of Scotland with their Electoral Divisions, Showing the Number of Families, Houses, Population, Persons Speaking Gaelic, and Rooms with Windows in 1901. His Majesty's Stationery Office (HMSO), Edinburgh 1902.

Scotland, Census Office (1902): Eleventh Decennial Census of the Population of Scotland, 1901. Vol. I. – Table X. Health Board Areas, Counties, Districts and Burghs of Scotland Showing the Number of Families, Houses, Population, Persons Speaking Gaelic, and Rooms with Windows in 1901. His Majesty's Stationery Office (HMSO), Edinburgh 1902.

Scotland, Census Office (1902): Eleventh Decennial Census of the Population of Scotland, 1901. Vol. I. – Table XI. Scotland in Civil Counties with their Town, Village, and Rural Groups, Showing the Number of Families, Houses, Population, Persons Speaking Gaelic, and Rooms with Windows in 1901. His Majesty's Stationery Office (HMSO), Edinburgh 1902.

Scotland, Census Office (1902): Eleventh Decennial Census of the Population of Scotland, 1901. Vol. I. – Table XII. The Inhabited Islands of Scotland Showing the Number of Families, Houses, Population, Persons Speaking Gaelic, and Rooms with Windows in 1901, with the Corresponding Number of Persons in 1891. His Majesty's Stationery Office (HMSO), Edinburgh 1902.

Scotland, Census Office (1912): Census of Scotland, 1911. Report on the Twelfth Decennial Census of Scotland. Vol. I. County Reports. Parts 4 (City of Aberdeen), 5 (Aberdeen), 6 (Argyll), 8 (Banff), 10 (Bute), 11 (Caithness), 13 (Dumbarton), 16 (Elgin), 20 (Inverness), 26 (Nairn), 29 (Perth), 31 (Ross & Cromarty), 35 (Stirling) and 36 (Sutherland). His Majesty's Stationery Office (HMSO), Edinburgh 1912.

Scotland, Census Office (1912): Census of Scotland, 1911. Report on the Twelfth Decennial Census of Scotland. Vol. II. Populations, Ages and Conjugal Conditions, Birthplaces, Gaelic-speaking and Housing. His Majesty's Stationery Office (HMSO), Edinburgh 1912.

Scotland, Census Office (1921): Census of Scotland, 1921. Preliminary Report on the Thirteenth Decennial Census of Scotland. His Majesty's Stationery Office (HMSO), Edinburgh 1921.

Scotland, Census Office (1922): Census of Scotland, 1921. Report on the Thirteenth Decennial Census of Scotland. Vol. I. County Reports. Parts 4 (City of Aberdeen), 5 (Aberdeenshire), 6 (Argyll), 8 (Banff), 10 (Bute), 11 (Caithness), 13 (Dumbarton), 27 (Moray), 28 (Nairn), 21 (Inverness), 31 (Perth), 33 (Ross

& Cromarty), 37 (Stirling) and 38 (Sutherland). His Majesty's Stationery Office (HMSO), Edinburgh 1922.

Scotland, Census Office (1923): Census of Scotland, 1921. Report on the Thirteenth Decennial Census of Scotland. Vol. II. Populations, Ages and Conjugal Conditions, Birthplaces, Gaelic-speaking and Housing. His Majesty's Stationery Office (HMSO), Edinburgh 1923.

Scotland, Census Office (1932): Census of Scotland, 1931. Report on the Fourteenth Decennial Census of Scotland. Vol. I. County Reports. Parts 4 (City of Aberdeen), 5 (Aberdeen), 7 (Argyll), 9 (Banff), 11 (Bute), 12 (Caithness), 14 (Dumbarton), 23 (Moray, Nairn), 18 (Inverness), 26 (Perth, Kinross), 28 (Ross & Cromarty) and 32 (Sutherland). His Majesty's Stationery Office (HMSO), Edinburgh 1932.

Scotland, Census Office (1933): Census of Scotland, 1931. Report on the Fourteenth Decennial Census of Scotland. Vol. II. Populations, Ages and Conjugal Conditions, Birthplaces, Gaelic-speaking and Housing. His Majesty's Stationery Office (HMSO), Edinburgh 1933.

ScotlandsPeople (2006-2009): Genealogy Scottish family birth census ancestry Scotland uk. The official government source of genealogical data for Scotland: http://www.scotlandspeople.gov.uk. Census records 1881, 1891, 1901. Scottish Executive, Edinburgh 2006-2009.

Scottish Council for Research in Education (1961): *Gaelic-speaking Children in Highland Schools*. University of London Press Ltd., London, 1961.

Scottish Office Education Department (1976): *Educational Research 1976: A Register of Current Educational Research Projects.* Her Majesty's Stationery Office (HMSO), Edinburgh, 1976.

Scottish Office Education Department (1994): Provision for Gaelic Education in Scotland. A Report by HM Inspectors of Schools, Edinburgh, 1994.

Smith, John A. (1968): The Position of Gaelic and Gaelic Culture in Scottish Education. In: Thomson, Derrick S. and Ian Grimble (eds.): The Future of the Highlands. Routledge & Kegan Paul, London, 1968.

Stephens, Meic (1976): Linguistic Minorities in Western Europe. Gwasg Gomer, Llandysul, 1976.

Stornoway Gazette (**1992-2005**): *Guth nan Eilean. Weekly Community Newspaper* (covering the Outer Hebrides). Stornoway, Isle of Lewis, 1992-2005.

The New Statistical Account of Scotland (1831-1845). 15 Volumes, Edinburgh, 1831-1845. Electronic version: http://edina.ac.uk/stat-acc-scot/.

The Old Statistical Account of Scotland (1791-1799). 21 Volumes, Edinburgh, 1791-1799. Electronic version: http://edina.ac.uk/stat-acc-scot/.

Thomson, Derrick S. (1976): *Gaelic in Scotland: the Background – Gàidhlig an Albainn: Beagan Eachdraidh.* In: Tomson, Derrick S. (ed.): *Gàidhlig ann an Albainn. Gaelic in Scotland.* Gairm, Glaschu (Glasgow), 1976.



Thomson, Derrick S. (ed.) (1983): The Companion Guide to Gaelic Scotland. Blackwell, Oxford, 1983.

University of Strathclyde (1992-2008): *Pupil numbers in Gaelic-medium education and as Gaelic learners in secondary schools* (in numerous reports by Scottish Office, Scottish Executive, Highland Council, *Comunn na Gàidhlig*). Gaelic Dept, University of Strathclyde, Jordanhill Campus, 1992-2008.

Walker, J. (1808): An Economical History of the Highlands and Hebrides. 2 Vol., 1808.

Warrack, A. (1911): A Scots Dialect Dictionary. Chambers, 1991.

Watson, W. J. (1904): *Place Names of Ross and Cromarty*. Inverness, 1904 (published by Ross and Cromarty Heritage Society in 1974).

Watson, W. J. (1914): Bardachd Ghàidhlig – Gaelic Poetry 1550-1900. An Comunn Gaidhealach. Inverness, 1914.

West Highland Free Press (1982-2008): *Weekly community newspaper* (covering Western Isles, Skye, West Lochaber and Wester Ross). *An t-Ath Leathan* (Broadford), Isle of Skye, 1982-2008.

Withers, Charles W. J. (1984): Gaelic in Scotland 1698 – 1981. The Geographical History of a Language. John Donald Publishers Ltd., Edinburgh, 1984.

Withers, Charles W. J. (1989): On the Geography and Social History of Gaelic. In: Gillies, William (ed.): Gaelic and Scotland – Alba agus a'Ghàidhlig. Edinburgh University Press, Edinburgh, 1989.

Withers, Charles W. J. (1990): Gaelic-speaking in Urban Lowland Scotland: The Evidence of the 1891 Census. In: Scottish Gaelic Studies Vol. XVI, University of Aberdeen, 1990.



III. Some Valuable Comments about Census Information

The interpretation of census figures (derived statistics in particular) is not as straightforward as the pure numbers might suggest. The author has taken great pains to compare like with like and the calculated tables with greatest geographical detail and age group information as possible. But the differences of census questions, enumeration districts and information details between years are quite substantial. It is therefore very important to notice the following facts:

- 1. Questions on *Gàidhlig* have been raised in census enumerations in Scotland since 1881. In this first instance, however, it was asked whether the person "<u>speaks Gaelic habitually</u>" and the information was provided by the enumerator. From 1891 onwards this wording was changed into "<u>speaks Gael-ic</u>" and the information was given by the head of the household. Accordingly direct comparison of the results of 1881 and later years is not possible.
- 2. Until 1971 it was asked whether the person "speaks Gaelic and English" or "speaks Gaelic but not English" (Gaelic only). Due to the simple necessity to survive in an English dominated society and the considerable impact of the school system in fact all Gàidhlig-speaking people were forced to become bilingual - with the notable exceptions of pre-school children and very old people. These "Gaelic only" persons did not, however, present those who had Gàidhlig as their natural and preferred language nor were they the only mother tongue speakers. This was already highlighted after the census 1911 by comments given by the then registrar general and the superintendent of statistics in the county report on Inverness (Census Office, Scotland (1912): "When discussing the statistics of the Gaelic-speakers of Argyll we expressed an opinion that the reduction in the number of persons speaking Gaelic but unable to speak English should not be taken as a proof that the use of the language was being discontinued, and after making a similar study of statistics of the Gaelicspeakers of the islands of Inverness, we are in a position to repeat that opinion. One fact alone seems to justify such an expression, and that is that fully three-fourths of the children of less than school age, more than three but less than five, speak Gaelic exclusively. Such a condition seems possible only when Gaelic is the language habitually spoken in the homes, and this seems conclusive evidence of its wide and habitual use." Due to the ever increasing presence of English in the Gàidhlig community (mixed language marriages, in-migration of English only speakers, radio and television) more and more children under the age of 5 became bilingual and the census question proved to be irrelevant after the 2nd World War. Because of the very small numbers involved and the ambiguity of the question no census enumeration took place after 1971 on persons who spoke Gàidhlig but no English.
- 3. No data are available on persons speaking *Gàidhlig* outside Scotland in the rest of the United Kingdom. Census returns are, however, recorded in Canada where the *Gàidhlig* language survived as a community language in a few locations of the province of *Alba Nuadh* (Nova Scotia) well into the 1940s.
- 4. During Word War II no census was taken. Therefore no figures are available for 1941.
- 5. In 1971 the wording was changed from "<u>speaks Gaelic</u>" into "<u>is able to speak Gaelic</u>". This resulted in areas with low density of speakers in a substantial increase of *Gàidhlig*-speakers counted compared with 1961. These were essentially those who could speak *Gàidhlig* but did not have the opportunity to use it. In strongly *Gàidhlig*-speaking areas those who were able to speak *Gàidhlig* were also using the language. So in the islands and on the western seaboard the figures should have remained comparable with previous censuses.
- 6. In 1981 the population basis was changed from <u>persons present on census night</u> to <u>usually resident</u> <u>persons</u>. In the light of increased mobility of the population this change was inevitable.



- 7. From 1971 onwards additional questions were asked on the ability of people to read *Gàidhlig* or to write *Gàidhlig*.
- 8. In 2001 another question was introduced on the ability of a person to understand spoken *Gàidhlig*. This may have had an influence on some people with only a small command of the language to record themselves as being able to understand rather than able to speak the language. Without this choice some of them might have enlisted themselves or their children as *Gàidhlig*-speaking in order to be counted at all. This may explain the small decrease of speakers in the age group of 3 to 4 despite the strong efforts by the *cròileagan* movement in the preceding decade.
- 9. Additionally in 2001 for the first time all children under the age of 3 were recorded with their knowledge of *Gàidhlig*. In previous enumerations these children were not counted or (in 1891 and 1901) only a few children were enumerated in this age group. In many census publications percentages were calculated by using the enumerated *Gàidhlig*-speaking population (aged 3 years and over) on the basis of the total population. This led to slightly lower percentages than actually existed.
- 10. Census counts are not strictly exact. Apart from inevitable small enumeration errors the census authorities have introduced measures to keep returns anonymous. For example in 1971 figures in tables were rounded to the nearest 0 or 5. This fact represented a major obstacle in using small area statistics for further evaluation because of the small numbers involved. Comparable measures were taken in later censuses but with smaller overall "uncertainties" of +/- 1 in general.
- 11. All census material used and reproduced in this study is Crown Copyright. The use of this material in this study has been allowed under the licence no. C02W0003665.
- 12. Further information may be obtained by contacting the General Register Office for Scotland at http://www.gro-scotland.gov.uk.



IV. List of Census Output Areas with Numbers and Placenames

The following lists provides detailed information <u>on all postcode names</u> included in individual census output areas and shows the abbreviations/numbers defining output areas in census statistics between 1961 and 2001.

	Census Output Areas in			
	Bàideanach			
			Area Co	1
	Census output area	1961 1971	1981 1991	2001
01	Dail Chuinnidh (Dalwhinnie), Srath Mhathaisidh (Strath- mashie), Loidse Beinn Eallair (Ben Alder Lodge), Loidse Obar Ardair (Aberarder Lodge), Ceann Loch an Lagain (Kinlochlaggan)	LS	20AA01 20AB01	60QT001225 60QT001314
02	An Lagan (Laggan), Siorraith Mòr (Sherramore), Garbhghaisg (Gergask), Caisteal Cluanaidh (Cluny Castle), Bail' Ailean (Balallan), Caitleag (Catlodge), Gleann Truim (Glen Truim)	LN	20AC06 20AC01B 20AC05 20AC07 20AC08	60QT001366 60QT001411 60QT001412
03	Bail' Ùr an t-Slèibh (Newtonmore)	KS	20AC01	60QT001547 60QT001548 60QT000470
04	Bail' Ùr an t-Slèibh (Newtonmore)	KS	20AC02	60QT000471 60QT001549 60QT000472
05	Bail' Ùr an t-Slèibh (Newtonmore)	KS	20AC03 20AC04	60QT000473
06	Gleann Tromaidh (Glentromie), Soillearaidh (Soillerie), Baile Ùr Sgire Innis (Insch), Inbhir Dhùghlais (Inveruglass), Lainn Ach' Lagain (Lynachlaggan), Toll a'Bhàthaidh (Tol- vah), Coille Chunndainn (Killiehuntly), Druim a' Ghiuthsaich (Drumguish)	KN	20AD09 20AD10	60QT000001 60QT000002
07	Cinn a'Ghiuthsaich (Kingussie)	KI	20AD01 20AD02	60QT000474 60QT001375 60QT000475 60QT000476 60QT000477
08	Cinn a'Ghiuthsaich (Kingussie)	KI	20AD03 20AD04 20AD05 20AD06	60QT001376 60QT000478 60QT000479 60QT000480 60QT001550
09	Ceann na Creige (Kincraig), Drochaid Fhèisidh (Fe- shiebridge), Bruach Spè (Speybank), Loidse Dùnachdain (Dunachton Lodge), Leth Allt (Leault), Lainn a'Chait (Lynchat), Baile Bhile (Balavil)	KN	20AD07 20AD08	60QT001414 60QT001228 60QT001413 60QT001258



10		את		(000000404
10	An Aghaidh Mhòr (Aviemore)	RM	20AE02	60QT000484
			20AE03	to
			20AE04	60QT000489
				60QT001378
				60QT001380
				60QT001551 to
				60QT001554
11	An Aghaidh Mhòr (Aviemore), Creag Eileachaidh (Craigel-	RM	20AE05	60QT000004
11	lachie), Slugan Grèanais (Sluggangranish), Baile Mhuilinn	IXIVI	20AE05 20AE06	60QT000490
	(Milton)		20AE07	to
			20/11/07	60QT000493
				60QT001379
				60QT001381
				60QT001748
				60QT001749
12	Albhaidh (Alvie), Innis Riabhach (Inshriach), Drochaid na	AL	20AE01	60QT000003
	Cuingleum (Coylumbridge), Bad a'Ghiuthsaich		20AE08A	60QT001382
	(Badaguish), Baile Gheallais (Pityoulish), Inbhir Dhrùidh		20AE08B	60QT000005
	(Inverdruie)		20AE09	60QT000006
			20AE10	
			20AE11	
13	Drochaid Charra (Carrbridge), Fèith Mhòr, Uachdar Blàir	DU	20AF01	60QT00007
	(Auchterblair), Slochd, Uachdar Teanga (Auchterteang),		20AF02	to
	Daothal (Duthil)		20AF03	60QT000011
14	Coit a'Ghartain (Boat of Garten), An Rath Breac (Rae-	BG	20AG01	60QT000012
	breck), Gartan Beag (Gartenbeg), Druim Ollaidh (Drumol-		20AG02	60QT000013
	lie)		20AG03	60QT000014
				60QT001415
				60QT001416
15	Cinn Drochaid (Nethy Pridge) Clacksie An Tulach (Tul	AN	20AH01	60QT001417 60QT000015
15	<i>Cinn Drochaid</i> (Nethy Bridge), <i>Clachaig, An Tulach</i> (Tulloch), <i>Loch Gartain</i> (Loch Garten)	AIN	20AH01 20AH02	60QT000015
	iden), Loch Gurtain (Loen Garten)		20AH02 20AH03	60QT000494
			20/1103	60QT000495
				60QT000496
				60QT001383
				60QT001384
16	Drochaid Thulnain (Dulnain Bridge), Gealaghaidh an Ear	DU	20AJ07	60QT000017
-	(Easter Gallovie), Sgiath Churr (Skye of Curr), Croit na h-		20AJ08	60QT000018
	Aibhne (Croftnahaven), Creagan an Iar (Wester Craggan),			60QT000019
	Inbhir Ailein (Inverallan), Mucarach (Muckrach), Creagan			_
	Uarach (Upper Craggan), Lagan an Iar (Wester Laggan),			
	Achadh na h-Annaid (Achnahannet)			

Table A-1: List of locations within individual census output areas and official numbers for different census dates for *Bàideanach* (Badenoch) – 1961-2001



	Census Output Areas in Nàrann & Srath Spè			
			Area Co	odes
	Census output area	1961 1971	1981 1991	2001
51	Crothaigh (Croy), Cill Ràthaig (Kilravock), Baile a'Ghlaic an Ear (Easter Glackton), Ceann Locha an Ear (Easter Lochend), Fèith Caladair (Bog of Cawdor)	NR	24AA03 24AC09	60QT000169 60QT000170 60QT001467 60QT001468
52	Caladar (Cawdor), A'Bhraclaich (Brackla), Baile Ùr (Newton), Urchanaidh (Urchany), Gall Canntra (Gal- cantray), Am Blàr Mòr (Blairmore), Geadais (Geddes), Cnoc a'Phiobair (Piperhill)	NR	24AC11 24AC12 24AC17	60QT000172 60QT000174 60QT001469
53	Àllt Eireann (Auldearn), Muileann Ùr (Newmill), Baile an Ear (Easterton), Bruach an Fhraoich (Muirside), Bràghaid (Brodie), Achadh na Cloiche (Auchnacloiche), Cnoc a'Bhealaidh (Broombank), Muighnis (Moyness)	NR	24AC16 24AC18 24AC19 24AC20A 24AC20B 24AC21	60QT000178 60QT000179 60QT000180 60QT000951 60QT000952 60QT000953 60QT000954 60QT001471
54	 Àird Chlach (Ardclach), Cnoc an Eòrna (Knockaneorn), Lainn an Tobair (Lynethobair), Achadh na Tobhaire (Ach- natore), Muileann Beag (Littlemill), Slug a 'Choire (Slugachorrie), Òrd Breac (Ordbreck), Mìgeil Urchanaidh (Meikle Urchany), Achadh Ghoididh (Fortnighty), Flìonais Mòr (Fleenasmore), Tir fo Grèine (Tirfogrean), Loidse Dro- ighneachain (Drynachan Lodge), An Druim Mòr (Drumore), Dùn Eireann (Dunearn), Baile Bhlàir (Balblair) 	NR	24AC13 24AC14 24AC15	60QT000175 60QT000176 60QT000177
55	Inbhir Nàrainn (Nairn)	NB	24AC01 24AC02 24AC03 24AC04 24AC05 24AC06 24AC07 24AC08 24AC09 24AC10 24AC20A 24AC20B	60QT000171 60QT000892 up to 60QT000950 60QT001260 60QT001327 60QT001470 60QT001658 up to 60QT001664 60QT001732 up to 60QT001735



56	Baile Grannda (Grantown-on-Spey), Allt Ruadh (Redburn),	GS	20AJ01	60QT000502
20	Carn Glas (Cairnglass), Buail Fhiodhaid (Belivat), Lagaidh	00	20AJ02	60QT000503
	(Logie), Ruigh Lugais (Relugas)			60QT000504
				60QT000505
				60QT000506
				60QT001386
				60QT001555
				60QT001556
57	Baile Grannda (Grantown-on-Spey)	GS	20AJ03	60QT000507
			20AJ04	60QT000508
				60QT000509
				60QT000510
				60QT000511
				60QT001387
58	Baile Grannda (Grantown-on-Spey)	GS	20AJ05	60QT000512
			20AJ06	60QT000513
				60QT000514
				60QT001388
				60QT001557
				60QT001558
59	Crombail (Cromdale), Àlbhaidh (Advie), Achadh a'Chroisg	CR	20AJ09	60QT000020
	(Auchroisk), An Tòrr Mòr (Tormore), Dail a'Chapaill		20AJ10	60QT000021
	(Dallachaple), Leathandaidh (Lethendry), Baile Coiteir		20AJ11	60QT000025
	(Cottartown), An Doire Roid Iarach (Lower Derraid), An		20AJ12	60QT001339
	Damhath (Dava), Loch nan Doirb (Lochindorb), Loidse		20AJ13	60QT000022
	Tulachain (Tulchan Lodge), Both Chrombail (Boat of		20AK01	60QT000023
	Cromdale), Achadh na h-Annaid (Achnahannet), Drochaid			60QT000024
	Bhruthainn (Bridge of Brown), Drochaid Spè (Speybridge),			60QT000025
	Baile an Luig (Ballinluig), Tir Dubh (Dirdhu), Sliabhclachd			

 Table A-2: List of locations within individual census output areas and official numbers for different census dates for Nàrann & Srath Spè (Nairn & Strathspey) – 1961-2001



V. List of Tables

REPORT

- 1 7 Number of Gàidhlig-speakers (3 years and over) in Bàideanach & Nàrann (Badenoch & Nairn) and percentage of total population speaking Gàidhlig during 1881-1931
- 2 Number of persons speaking Gàidhlig and all Gàidhlig-speakers as share of population in 8 western parts of Bàideanach between 1881 and 1911
- 3 *Gàidhlig* speakers by age and birthplace – census returns from enumeration divisions in the 9 civil parish of Lagan (Laggan) in 1891
- Number of persons speaking Gàidhlig and all Gàidhlig-speakers as share of population in 4 10 eastern parts of *Baideanach* (Badenoch) between 1881 and 1911
- 5 *Gàidhlig* speakers by age and birthplace – census returns from enumeration divisions in the 12 rural parts of Siorrachd Nàrainn (Nairnshire) in 1891
- 6 Number of persons speaking Gàidhlig and all Gàidhlig-speakers as share of population in dis-13 tricts of Siorrachd Nàrainn (Nairnshire) between 1881 and 1911
- 7 Number of persons speaking Gàidhlig and all Gàidhlig-speakers as share of population in 15 western parts of Siorrachd Mhoireabh (Morayshire) between 1881 and 1911
- *Gàidhlig* speakers by age and birthplace census returns from rural enumeration divisions in 8 16 the civil parish of Crombail, Abhaidh & Inbhir Ailein (Cromdale, Advie & Inverallan) in 1891
- Gàidhlig speakers by age and birthplace census returns from enumeration divisions in the 9 17 civil parish of Cille Mhìcheil (Kirkmichael) in 1891
- 10 Number of persons speaking Gàidhlig and all Gàidhlig-speakers as share of population in 18 southwestern parts of Siorrachd Bhanbh (Banffshire) between 1881 and 1911
- Gàidhlig speakers by age and birthplace census returns from enumeration divisions in 11 19 Bràighean Mhàrr (Braes of Mar) and Srath Deathain (Strathdon) in 1891
- 12 Number of persons speaking *Gàidhlig* and all *Gàidhlig*-speakers as share of population in 20 southwestern parts of Siorrachd Obair Dheathain (Aberdeenshire) between 1881 and 1911
- 13 Number of Gàidhlig-speakers (3 years and over) in Bàideanach & Nàrann (Badenoch & 21 Nairn) and percentage of total population speaking Gàidhlig during 1951-2001
- 14 Number and percentage of Gàidhlig-speakers (1971-2001) in Moireabh (Moray) and Siorrachd 22 **Obar Dheathain** (Aberdeenshire)
- Number of people able to read Gàidhlig and Gàidhlig readers as a percentage of Gàidhlig-15 23 speakers for both areas (1971-2001)
- Number of people able to write Gàidhlig and Gàidhlig writers as a percentage of Gàidhlig-16 23 speakers for both areas (1971-2001) 25
- 17 Knowledge of Gàidhlig in younger age groups in Bàideanach (Badenoch) in 2001 and 1991
- 18 Knowledge of Gàidhlig in younger age groups in Nàrann & Srath Spè in 2001 and 1991
- 19 Number and percentage of people with knowledge of *Gàidhlig* in selected age groups for 26 school catchment areas according to census 2001
- 20 Intergenerational viability and Gàidhlig-speakers born in Scotland in Bàideanach (Badenoch) 28 and Nàrann & Srath Spè (Nairn & Strathspey) in comparison with the Gaidhealtachd (Highland) local authority according to census data of 2001
- 21 Number of Gàidhlig-speakers (aged 3 years and over) for selected civil parishes in Nàrann, 29 Banbh & Bràighean Mhàrr according to available census data from 1881 to 2001
- 22 Gàidhlig-speakers as percentage of total population for selected civil parishes in Nàrann, 29 Banbh & Bràighean Mhàrr according to available census data from 1881 to 2001
- 23 Number of Gàidhlig-speakers (aged 3 years and over) for the six civil parishes in Bàideanach 30 & Srath Spè according to census data from 1881 to 2001
- 24 Gàidhlig-speakers as percentage of total population for the six civil parishes in Bàideanach & 30 Srath Spè according to census data from 1881 to 2001

25

- 25 Number of persons speaking *Gàidhlig* between 1881 and 1911 selected areas (civil and eccle- 31 siastic parishes, electoral divisions, villages and burghs) in Bàideanach
- 26 Number of persons speaking *Gàidhlig* between 1921 and 1971 selected areas (civil parishes, 32 electoral divisions and burghs) in *Bàideanach*
- 27 Number of persons speaking *Gàidhlig* between 1881 and 1971 selected areas areas (civil and 33 ecclesiastic parishes, electoral divisions, villages and burghs) in *Nàrann* (Nairn)
- 28 Number of persons speaking *Gàidhlig* between 1881 and 1971 selected areas areas (civil and 34 ecclesiastic parishes, electoral divisions, villages and burghs) in *Moireabh* (Moray)
- 29 Number of persons speaking *Gàidhlig* between 1881 and 1971 selected areas areas (civil and 35 ecclesiastic parishes, electoral divisions, villages and burghs) in *Siorrachd Bhanbh* (Banffshire)
- 30 Number of persons speaking *Gàidhlig* between 1881 and 1921 selected areas areas (civil and 36 ecclesiastic parishes, electoral divisions, villages and burghs) in *Siorrachd Obar Dheathain* (Aberdeenshire)
- 31 Number of persons speaking *Gàidhlig* between 1931 and 1971 county and city in *Siorrachd* 37 *Obar Dheathain* (Aberdeenshire)
- 32 Number of persons speaking *Gàidhlig* and all *Gàidhlig*-speakers as share of population (aged 38 three years and over) for pre-1975 county council electoral divisions from 1961 to 2001
- 33 Number and percentage of *Gàidhlig-speakers* for census output areas in *Bàideanach* 39 (Badenoch) according to data from 1981 to 2001
- 34Number and percentage of *Gàidhlig*-speakers in different age groups in *Bàideanach*39(Badenoch) between 1971 and 200139
- 35 Number and percentage of *Gàidhlig*-speakers for selected areas in *Nàrann* (Nairn) and *Srath* 40 *Spè* (Strathspey) between 1981 and 2001
- 36 Number and percentage of *Gàidhlig*-speakers in different age groups in *Nàrann & Srath Spè* 40 (Nairn & Strathspey) according to data from 1971 to 2001
- 37 Intergenerational viability and *Gàidhlig*-speakers born in Scotland in *Bàideanach* (Badenoch) 41 according to census data of 2001
- 38Intergenerational viability and Gàidhlig-speakers born in Scotland in Nàrann & Srath Spè42(Nairn & Strathspey) according to census data of 2001

ANNEXES

- A-1 List of locations within individual census output areas and official numbers for different census dates for *Bàideanach* (Badenoch) – 1961-2001
- A-2 List of locations within individual census output areas and official numbers for different census dates for *Nàrann & Srath Spè* (Nairn & Strathspey) – 1961-2001



VI. List of Figures

REPORT

1	Overview map of the investigation areas	4
2	<i>Gàidhlig-</i> speakers (aged 3 years and over) as percentage of total population between 1881 and 2001 in <i>Bàideanach</i> (Badenoch) in comparison with <i>Nàrann</i> (Nairn)	6
3	Share of population speaking <i>Gàidhlig</i> and/or English in <i>Bàideanach</i> (Badenoch) according to census results in 1891, 1911 and 1931	7
4	Age profile in <i>Lagan</i> (Laggan) in 1891: Share of population speaking (1) <i>Gàidhlig</i> , (2) <i>Gàidhlig</i> & English, or (3) no <i>Gàidhlig</i> at all	11
5	Age profile in <i>Sgiath Churr</i> (Skye of Curr) in 1891: Share of population speaking (1) <i>Gàidhlig</i> , (2) <i>Gàidhlig</i> & English, or (3) no <i>Gàidhlig</i> at all	11
6	Share of population speaking <i>Gàidhlig</i> and/or English in <i>Nàrann</i> according to census results in 1891, 1911 and 1931	14
7	Percentage of <i>Gàidhlig</i> -speakers in different age groups between 1971 and 2001 – Area of <i>Baideanach</i> (Badenoch)	21
0	Share of mimory school shildren attending Chiddle modium classes in Didamach	27

8 Share of primary school children attending *Gàidhlig*-medium classes in *Bàideanach* 27 (Badenoch) in comparison with neighbouring *Narann* (Nairn) (September 1992 – September 2008)



VII. List of Abbreviations

There are a number of abbreviations used in the text which might not be known by every reader. Therefore this short list intends to facilitate better understanding:

CCED	County council electoral division		
СР	Civil parish		
CNSA	Comhairle nan Sgoiltean Araich: Gaelic playgroup association		
Comhairle nan Eilean	Official name of the Western Isles Council, the local government body of		
(CNE) – later:	the Outer Hebrides (with abbreviations)		
Comhairle nan Eilean Siar			
(CNES)			
Cròileagan	Gaelic speaking playgroup		
Fèis	Local art festival with normally some Gaelic courses		
GLPS	"Gaelic Language for the Primary School": Course as introduction of		
	Gaelic as second language		
GME	Gàidhlig-medium education		
GMU	Gàidhlig-medium unit: Class(es) with Gàidhlig-medium education but as		
	part of an English medium school		
GROS	General Register Office for Scotland		
LVI	Language viability indicator		
LCI	Language community indicator		
Mòd	Gaelic language gathering (conversation, song and music) comparable to		
	the Welsh Eisteddfod		
n/a	Information is not available		
OA	(Census) output area: the smallest enumeration unit on which census data		
	are available		
P1	Primary school year 1		
P2	Primary school year 2		
S1	Secondary school year 1		
S2	Secondary school year 2		
Sgoil Araich	Gaelic speaking nursery school		
Sràdagan	Gaelic speaking clubs for primary school children		
Vi	Village according to census definition in 1881, 1891 and 1901		
EP	Ecclesiastic parish according to census definition in 1881, 1891 and 1901		
RD	Registration district according to census definition in 1881, 1891 and 1901		



Index of the Gàidhlig (Scottish Gaelic) Local Studies

		1 st Edition	2 nd Edition
Vol. 01	Àird nam Murchan & Loch Abar an Iar	October 2003	August 2005
V 01. U 1	(Ardnamurchan & West Lochaber)	000001 2005	August 2005
Vol. 02	Eilean Bharraigh	November 2003	September 2005
101.02	(Isle of Barra)	1000011001 2005	September 2005
Vol. 03	Uibhist a Deas & Beinn a'Bhaoghla	December 2003	November 2005
	(South Uist & Benbecula)		
Vol. 04	Iar Thuath Chataibh	January 2004	November 2005
	(North-West Sutherland)	,	
Vol. 05	Uibhist a Tuath	January 2004	December 2005
	(North Uist)	-	
Vol. 06	Na Hearadh	February 2004	January 2006
	(Harris)		
Vol. 07	Eilean Leodhais: Na Lochan	March 2004	January 2006
	(Isle of Lewis: Lochs)		
Vol. 08	Eilean Leodhais: Uig & Carlabhagh	April 2004	January 2006
	(Isle of Lewis: Uig & Carloway)	· • • • • • •	• • • • • • •
Vol. 09	Taobh Siar Rois: Loch Bhraoin & Geàrrloch	June 2004	January 2006
T 7 1 10	(Wester Ross: Lochbroom & Gairloch)	L 1 2004	E.I
Vol. 10	Taobh Siar Rois: A'Chomraich, Loch Carrann & Loch Aillse	July 2004	February 2006
Vol. 11	(Wester Ross: Applecross, Lochcarron & Lochalsh) An t-Eilean Sgitheanach: Trondairnis, Diùirinis & Minginis	July 2004	March 2006
V 01. 11	(Isle of Skye: Trotternish, Duirinish & Minginish)	July 2004	March 2000
Vol. 12	An t-Eilean Sgitheanach: Port Righ, An Srath & Slèite	August 2004	April 2006
V 01. 12	(Isle of Skye: Portree, Strath & Sleat)	Mugust 2004	April 2000
Vol. 13	Eilean Leòdhais: An Taobh Siar & Nis	April 2004	April 2006
1 011 10	(Isle of Lewis: Westside & Ness)		F
Vol. 14	Eilean Leòdhais: Am Bac & An Rubha	May 2004	April 2006
	(Isle of Lewis: Back & Point)	·	-
Vol. 15	Eilean Leòdhais: Steòrnabhagh	May 2004	April 2006
	(Isle of Lewis: Stornoway)		
Vol. 16	Ile, Diùra & Colbhasa	August 2004	May 2006
	(Islay, Jura & Colonsay)		
Vol. 17	Gleann Comhann, Lios Mòr & Àird Chatain	September 2004	May 2006
V 1 10	(Glencoe, Lismore & Ardchattan)	0 1 2004	1 2007
Vol. 18	An t-Oban & Latharna a Deas (Oban & South Lorn)	October 2004	June 2006
Vol. 19	An Gearasdan & Loch Abar an Ear	October 2004	September 2006
V 01. 17	(Fort William & East Lochaber)	000001 2004	September 2000
Vol. 20	Muile, Tiriodh & Colla	July 2004	September 2006
	(Mull, Tiree & Coll)	5 di j 200 i	September 2000
Vol. 21	Bàideanach, Srath Spè, Nàrann & Bràighean Mhàrr	December 2004	December 2011
	(Badenoch, Strathspey, Nairn & Braes of Mar)		
Vol. 22	Cataibh an Ear & Gallaibh	April 2005	-
	(East Sutherland & Caithness)		
Vol. 23	Inbhirnis & Loch Nis	May 2005	-
	(Inverness & Loch Ness)		
Vol. 24	Taobh Sear Rois	March 2005	-
W 1 A7	(Easter Ross)	I 2005	
Vol. 25	Dal Riada & Cinn Tìre	June 2005	-
Vel M	(Mid Argyll & Kintyre)	Inna 2005	
Vol. 26	<i>Comhal, Siorrachd Bhòid & Dùn Breatainn</i> (Cowal, County of Bute & Dumbarton)	June 2005	-
Vol. 27	Siorrachd Pheairt & Sruighlea	August 2005	November 2008
v 01. <i>41</i>	(Perthshire & Stirling)	August 2005	110 vehiller 2000
	(remaine a summe)		

